FIG *in Support of Real Estate Markets*



High-Level Joint FIG / World Bank Conference

Sustainable Real Estate Markets Policy Framework and Necessary Reforms

19 & 20 September 2016

"For a World Free of Poverty, Fear and Inequality, where Life is Safe and Growth is Resilient and Sustainable"



Venue I (19 September): The Old Stock Exchange Building 1 Pesmazoglou St, Athens, Greece Venue II (20 September): Bodossakis Foundation Building 20 V. Amalias Avenue and Souri St, Athens, Greece

Prof Chryssy Potsiou, FIG President

National Technical University of Athens School of Rural and Surveying Engineering, Greece chryssy.potsiou@gmail.com Geospatial information is recognized as the tool to address issues like :

- Population growth
- Rapid urbanization
- Tendency of development to cluster within the coastal zones
- Rapid response to natural disasters
- Interconnectivity

We are expected to provide solutions that will be: Functional, reliable, affordable, inclusive & fit-for-purpose **To satisfy a world that cannot wait** (does NOT want, or can NOT wait!)



FIG Changing economies, markets & societal needs: security of tenure

- □ The empowerment of *private property rights*
- Implementation of these rights
- Registration of property rights
 - Provide secure ownership to land and real property, and
 - Support the operations of the property market



FIG

Security of tenure

- The WB has financed land tenure projects for more than half a century
- FAO gave strategic priority to the security of tenure
- The VG on The Responsible Governance of Tenure








FIG Urbanization is a major global change

- Concentration often produces economies of scale and leads to social and economic benefits
- It is also a matter of human rights that *people are free to choose* where they will live and work
- In the cities of the developing world population grows at a rate of 5 million every month




FIG A growing global housing gap

- Unplanned areas with disaster risks; *low-paying* job opportunities.
- Management needs technical skill but also expertise in social, economic and environmental aspects.
- Many existing tools are not efficient in providing pragmatic land use planning solutions



Source: UN-HABITAT

FIG Lack of affordable housing is a reality even in the developed world

- Shrinkage of labor force
- No business investment where no affordable housing for workers
- Job location vs distant housing
- A disappearing *middle class?*
- Social problems due to lack of quality affordable housing



FIG Formalizing the Informal

- Many in the UNECE region live in informal settlements
- housing is not only a shelter but a tool to create wealth
- Unclear property rights & use regulations cause "uncertainty", "economic exclusion" and "social unrest"

UNITED NATIONS ECONOMIC COMMISSION FOR EUROPE INTERNATIONAL FEDERATION OF SURVEYORS

Formalizing the Informal

Challenges and Opportunities of Informal Settlements in South-East Europe





UNITED NATIONS ECONOMIC COMMISSION FOR EUROPI

FIG The role of private sector in affordable housing

- A country's housing policy is connected to its basic infrastructure; development policy; its general land policy
- A need for *increased public funds*
- A need for private sector participation
- The role of the state: from provider of growth to an enabler of growth



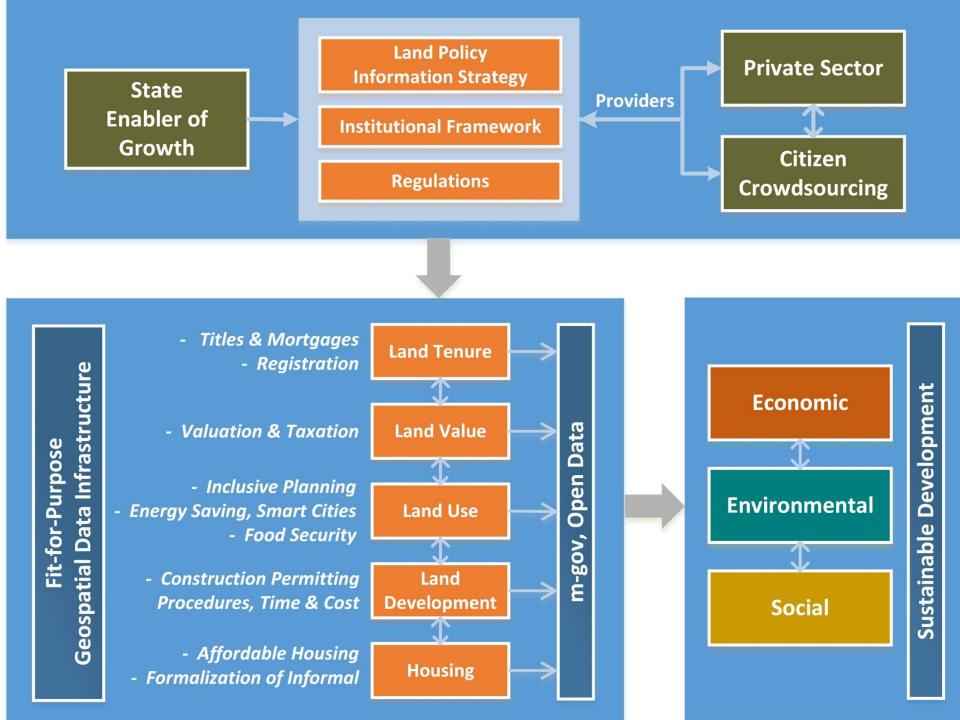



FIG Fit-For-Purpose approaches: the role of Surveyors

- Value of cadastre for a national economy
- Most developing countries have less than 30% cadastral coverage
- Innovative, fit-for-purpose universal parcel recordation



Fit-For-Purpose Land Administration





JOINT FIG / WORLD BANK PUBLICATION



Efficiency of Land Register & Cadaster

Establishment of cadaster

Operation

- Transactions costs, time?
- Transparency
- Open access to data?







Fit-For-Purpose Land Administration



JOINTING I TATABAS BANK FURLICATION



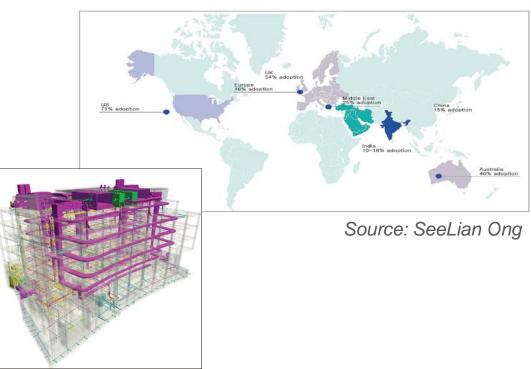
Property Taxation for Developing Economies





FIG Surveyors in city management

- Global construction volume is expected to be US\$12 trillion by 2020.
- BIM in activities such as cost planning and budget estimating, value management, risk management and calculation, bid documentation, commercial management and contract administration, dispute resolution, etc
- BIM enhances team collaboration and understanding among various professionals as well as better information management, reduction of errors and time requirements.



The Surveyors' Response to Sustainable Real Estate Markets:

- Security of tenure & Integrated legal framework for land administration
- Efficiency of Land Register & Cadastre
- Efficiency of Services, international standards, ethical rules, best practices
- Conversion of dead capital (unused/underused resources) into productive capital to increase employment & reduce poverty
- Good governance for a more environmentally sustainable and socially responsive real estate market
- Sustainable financing, access to credit & mortgages for all
- Transparency & appropriate valuation of real estate assets, fair compensation in case of compulsory acquisition of land
- Harmonized practices for fair property taxation
- Affordable housing
- Training & capacity development, development of new services, revising existing tools and practices

FIG The response

- In the urbanization and globalization era, a globalization of science is taking place
- Surveyors maintain high education & in-depth research in the management of land and real estate, & are open to cooperation
- Cooperation with other professionals;
 solution functionality, reliability, affordability
- The relationship between *quality and cost*



- We think ahead, predict future changes, foresee the requirements of the public and structure the way ahead
- working at local level with an understanding of global issues, capable of contributing to an ambitious 2030 Global Sustainable Development Agenda

