# Partnership between FIG and the UN-agencies in support of The Millennium Development Goals

**Prof. Stig Enemark** 



FIG WORKING WEEK 2008 STOCKHOLM, SWEDEN, 14 – 19 JUNE 2008

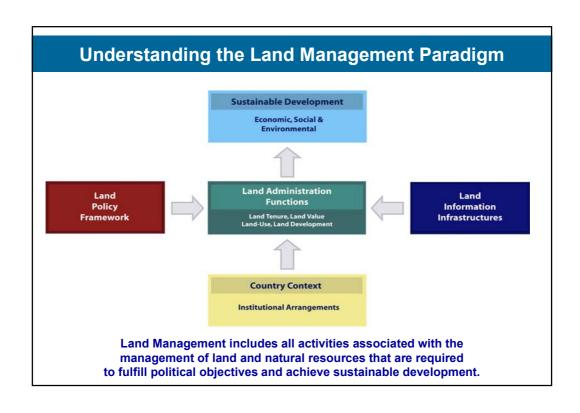
### **Outline of Presentation**

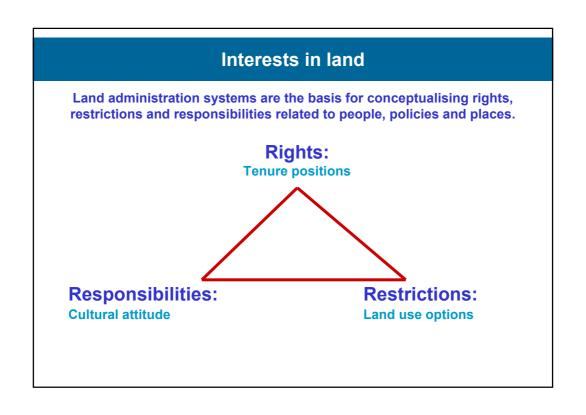
### **Underpinning Land Governance and Management**

- Understanding the land management paradigm
- Rights Restrictions Responsibilities

### Global Partnerships - the Role of FIG

- · Facing the Millennium Development Goals
- "Building the Capacity"

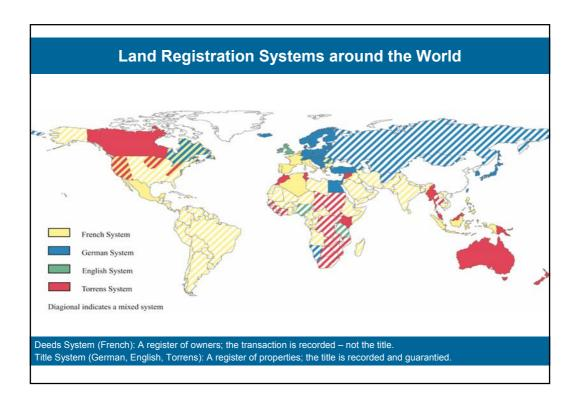




### The RRR's

- Property Rights
  - Are concerned with ownership and tenure
  - Are normally available in the Land Registry
- Property Restrictions
  - Are concerned with controlling use and activities on land
  - Are normally available through planning documents or general land use provisions
- Property Responsibilities
  - Relate to a more social, ethical commitment or attitude to environmental sustainability and good husbandry.
  - The human kind to land relationship is dynamic.

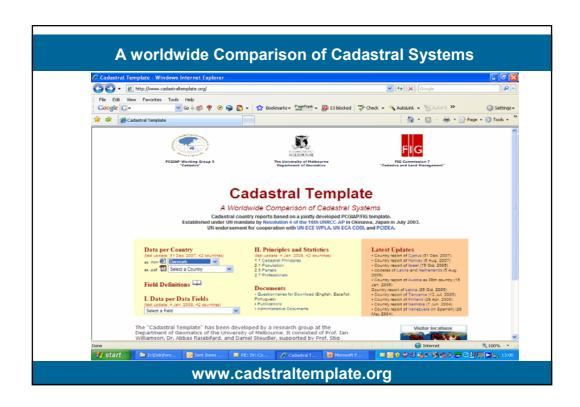
# "Civilised living in market Economies is not simply due to greater prosperity but to the order that formalised property rights bring" Hernando de Soto – 1993 HERNANDO DE SOTO THE MYSTERY OFCAPITAL WHY CAPITALIEN THE WEST AND FAILS EVEN WHERE ELSE Continuum of rights (GLTN-agenda) From illegal or informal rights To legal or formal rights CONTINUUM OF RIGHTS Legal or formal rights Legal or formal rights Legal or formal rights CONTINUUM OF RIGHTS Legal or formal rights



### What is a good property system?

- People in general can participate in the land market; widespread ownership; everybody can make transactions and have access to registration
- The infrastructure supporting transactions must be simple, fast, cheap, reliable, and free of corruption.
- The system provides safety for housing and business, and for capital formation

Only 25-30 countries in the world apply to these criteria.

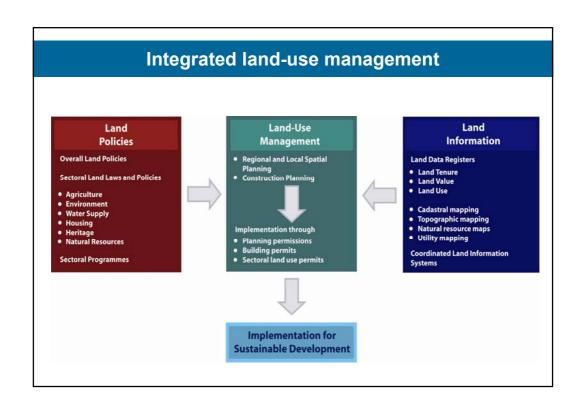


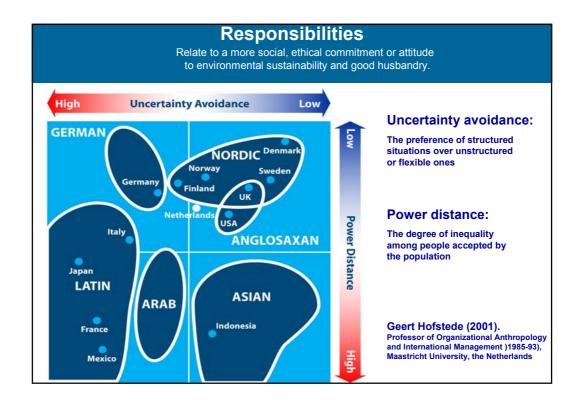
### **Property Restrictions**

- two conflicting approaches

Many land rights are in fact restrictions controlling the future use of land

- The free market approach (current debate in the US)
  - Land owners should be obligated to no one and should have complete domain over their land.
  - The role of government to take over, restrict, or even regulate its use should be non-existent or highly limited.
- The central planning approach (European perspective)
  - The role of democratic government include planning and regulating land systematically for public good purposes.
  - A move **from** every kind of land use being allowed unless it was forbidden **to** every change of land use is forbidden unless it is permitted





### Land Governance - The Big Challenges

Contributing to achieving the MDGs - towards development, security and human rights for all.

This also include the big challenges of the new millennium:

- Climate Change
- Food Shortage
- Energy Scarcity
- Urban Growth
- Environmental degradation
- Natural Disasters

All these issues relate to governance and management of land

### The role of the surveying profession

Land governance and management is a core area for surveyors – the Land Professionals. It will require:

- · High level geodesy models to predict future change
- Modern surveying and mapping tools to support management and implementation
- Spatial data infrastructures to support decision making on the natural and built environment
- Secure tenure systems
- Sustainable systems for land valuation, land use management and land development
- Systems for transparency and good governance

Land governance is a cross cutting issue confronting all traditional siloorganised land administration systems.

### Global Partnerships in Land Management



## Is strongly committed to the MDGs and the UN-Habitat agenda on the GLTN

### **The UN Millennium Development Goals**

Goal 1: Eradicate extreme poverty and hunger

Goal 2: Achieve universal primary education

Goal 3: Promote gender equality and empower women

Goal 4: Reduce child mortality

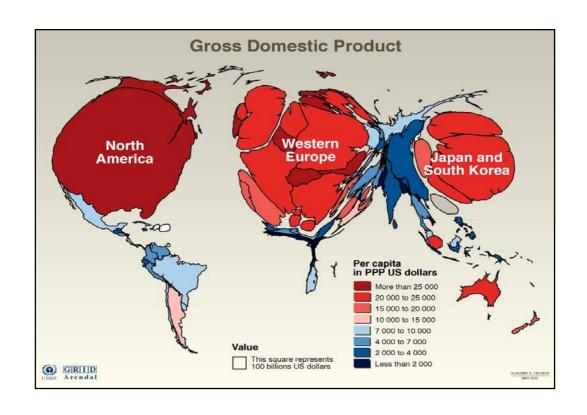
Goal 5: Improve maternal health


Goal 6: Combat HIV/AIDS, malaria and other diseases

Goal 7: Ensure environmental sustainability

### Goal 8: Develop a Global Partnership for Development

The framework includes 18 targets and 48 indicators enabling the ongoing monitoring of annual progress















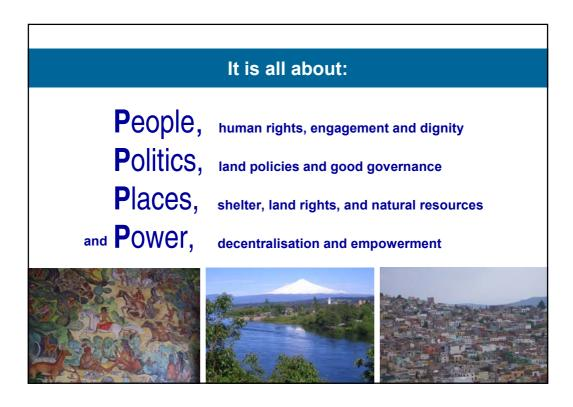












### **Global Partnerships in Land Management**

What is the role of **FIG** in this regard?

### Global Partnership

- UN agencies have access to national governments and to setting an global agenda.
- But UN agencies will often depend on interest groups and NGO's for implementing this agenda.
- Figas an international NGO has access to national associations and individual professionals
- But NGO's will often depend on the UN-agencies to determine the global agenda
- Global partnership will then establish the link that drives development for achieving the global agenda such as the Millennium Development Goals.

### **Partnership with FAO**

Cooperation on specific projects:

- Expropriation and compensation
- Management of State lands
- Capacity building in land administration
- Guidelines on land and natural resource tenure
- Joint seminars and publications



### Partnership with UN-Habitat

### Informal settlements


Traditional cadastral systems do not provide for security of tenure in informal settlements.

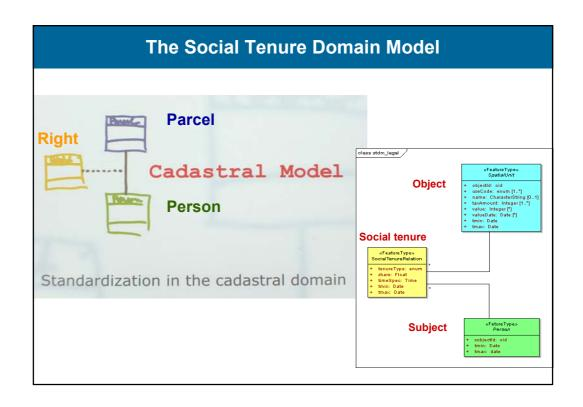
A more flexible system is needed for identifying the various kind of social tenure existing in informal settlements.

Such systems must be based on a global standard and must be manageable by the local community itself:

FIG cooperates with UN-Habitat to develop


The Social Tenure Domain Model.





# Informal development Unplanned settlements and areas where housing is not in compliance with current planning and building regulations (unauthorized housing). In Albania the illegal developments contain up to 25% of the population and 40% of the built-up area of major cities in which they are located. Inadequate planning & building control systems. Implications of social and economic institutions in society.

**Bad governance** 

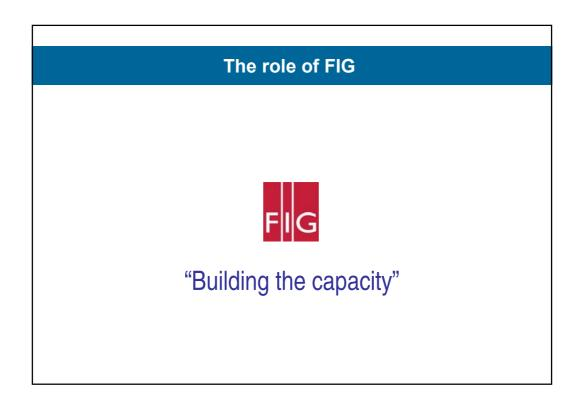


### Partnership with the World Bank

- Mutual representation at conferences, forums and meetings
- Mutual representation in collaborative projects
- Joint publications
- Joint promotion
- Organizing a joint WB/FIG high profile conference March 2009 at the WB headquarters in Washington entitled "Land Governance in Support of the MDG's"







### The role of the surveying profession

Land governance and management is a core area for surveyors – the Land Professionals. It will require:

- · High level geodesy models to predict future change
- Modern surveying and mapping tools to support management and implementation
- Spatial data infrastructures to support decision making on the natural and built environment
- Secure tenure systems
- Sustainable systems for land valuation, land use management and land development
- · Systems for transparency and good governance

Land governance is a cross cutting issue confronting all traditional siloorganised land administration systems.

### The Role of FIG

- Professional Development
  - Global forum for professional discussions and interactions
  - Conferences, symposia, commission working groups, .....
- Institutional Development
  - Institutional support for educational and professional development at national and international level
- Global Development
  - Cooperation with international NGO's such as the UN agencies, World Bank, and sister organisations
  - Joint activities and common policy-making to reduce poverty and enforce sustainable development



