

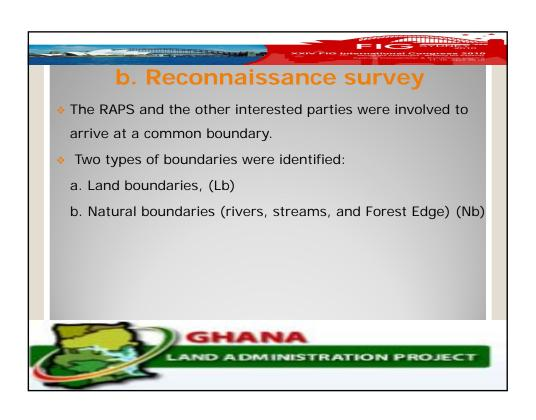


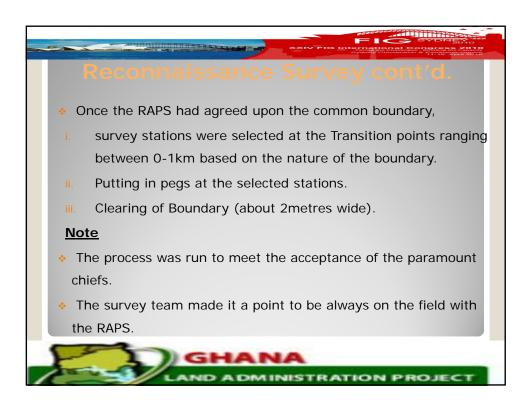
## METHODOLOGY

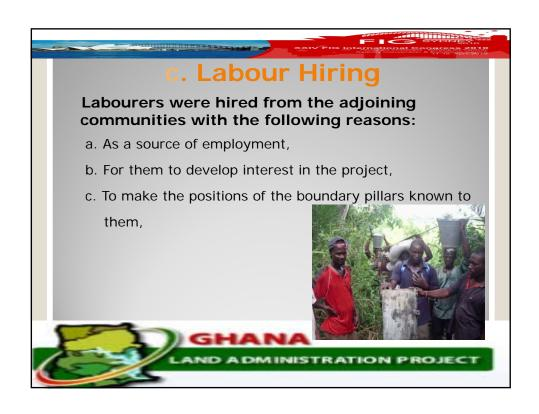
- a.Education & sensitization of stakeholders
- b.Recconaissance survey
- c.Labour Hiring
- d.Establishment of stations along boundary
- e.Field measurements:
  - i. Planting of pillars and shrubs
  - ii. GPS survey & Detailing.
- f.Office work:
  - i. Processing of GPS data
  - ii. Map Productions.

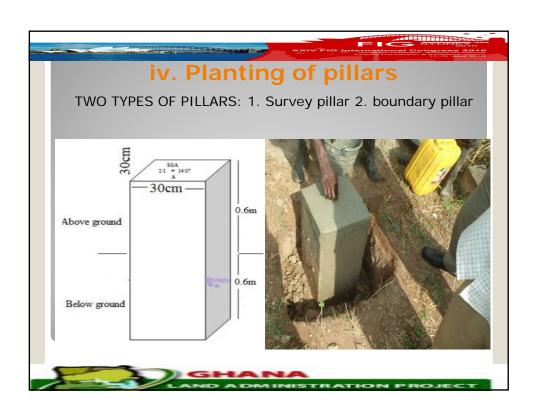





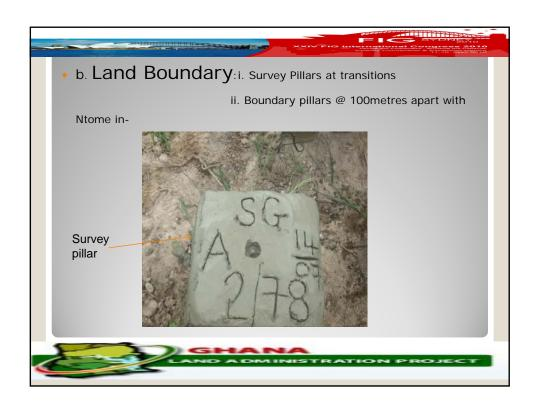
















## NOTE:

- Where the line was hitting an economic tree such as cocoa or timber, the tree was avoided and not cut down.
- ii. Each team was made up of a representative of the chiefs from the towns owning the adjoining lands.



