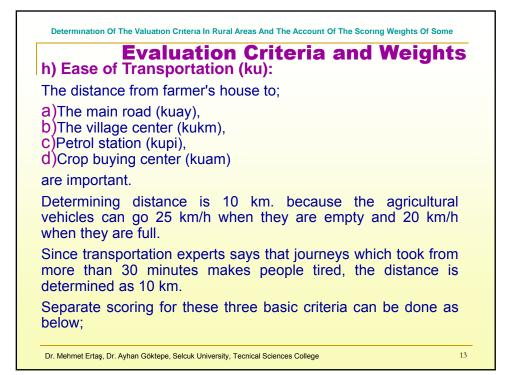
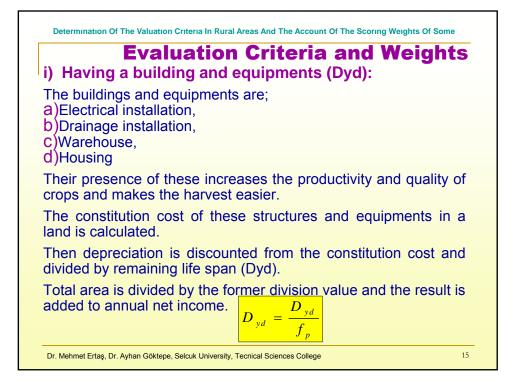


FIG Working Week 2011 Bridging the Gap between Cultures Marrakech, Morocco, 18-22 May 2011



Eva											
Distance (km)	1	3	5	7	9	10	12	14	16	18	20
k _{uay} (%)	5	4	3	2	1	0	-1	-2	-3	-4	-5
k _{ukm} (%)	5	4	3	2	1	0	-1	-2	-3	-4	-5
k _{upi} (%)	5	4	3	2	1	0	-1	-2	-3	-4	-5
k _{uam} (%)	5	4	3	2	1	0	-1	-2	-3	-4	-5



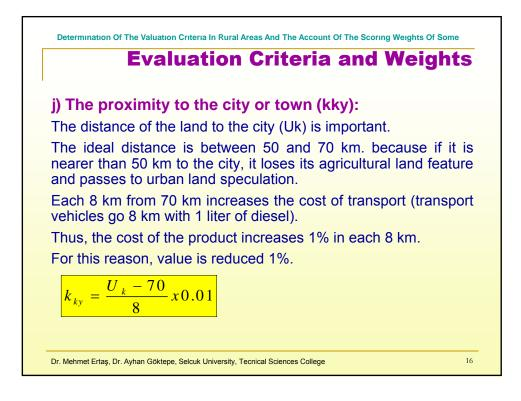
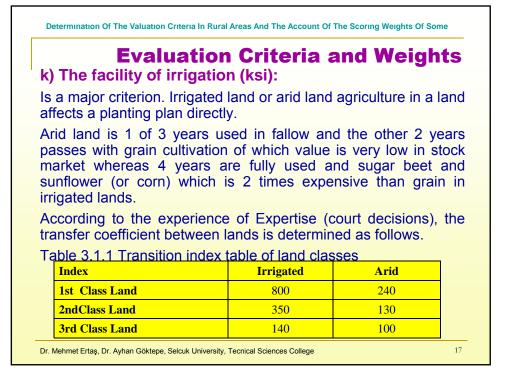
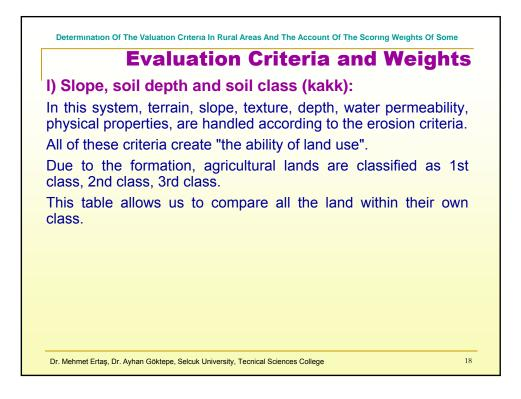
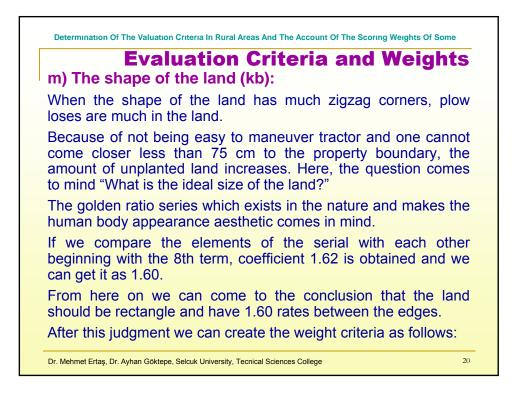


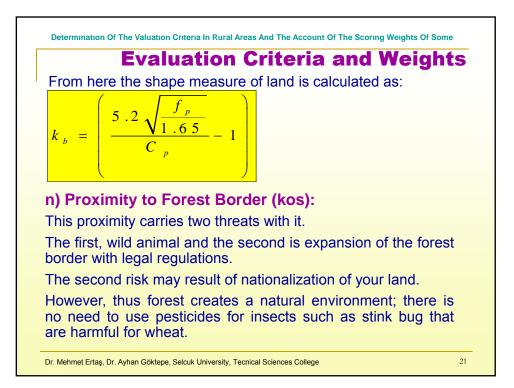
FIG Working Week 2011 Bridging the Gap between Cultures Marrakech, Morocco, 18-22 May 2011

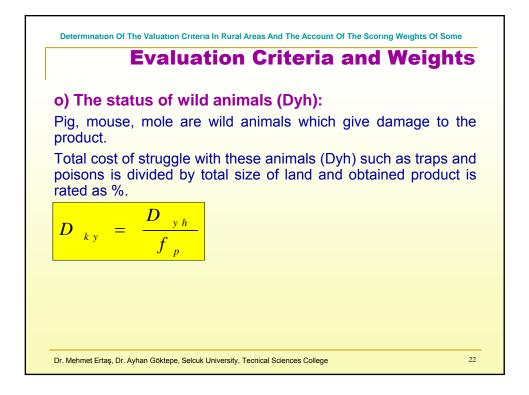


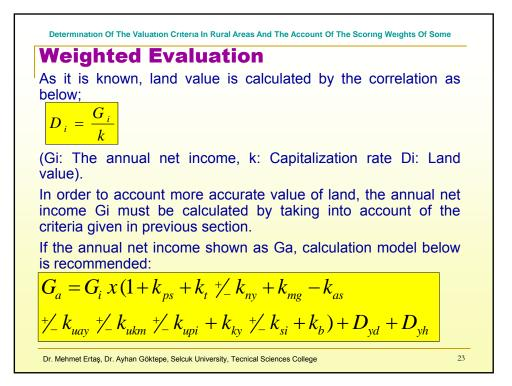


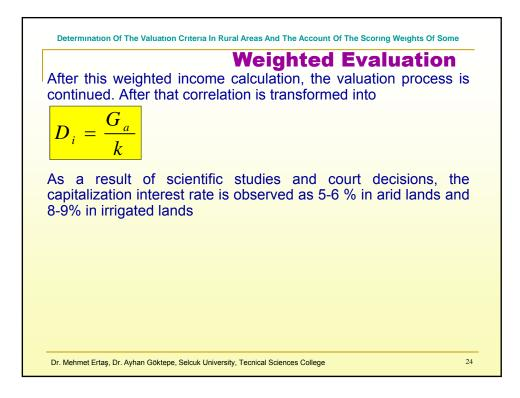
Evaluation Criteria and Weights Table 3. 1. 2 Land Classification according to use ability							
Criterion	1st Class Land	2nd Class Land	3rd Class Land				
Slope (%)	0 - 2	2 - 4	4 - 6				
Texture (structure)	Loamy	Clay	Sandy				
Depth (cm)	+ 90	90 - 50	50 - 25				
Water Permeability	Early Absorption	Middle Absorption	Early Absorptio				
Physical Properties	Dark Color	Light Color	Stony				
Erosion	Never	Middle	Happened				

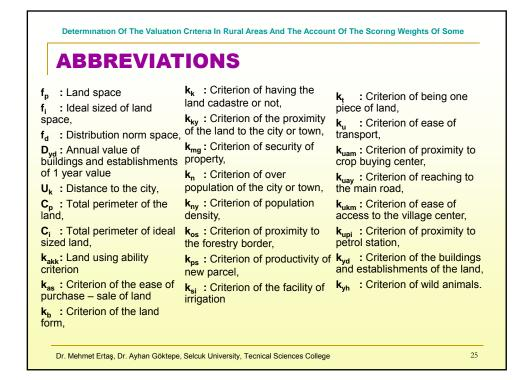












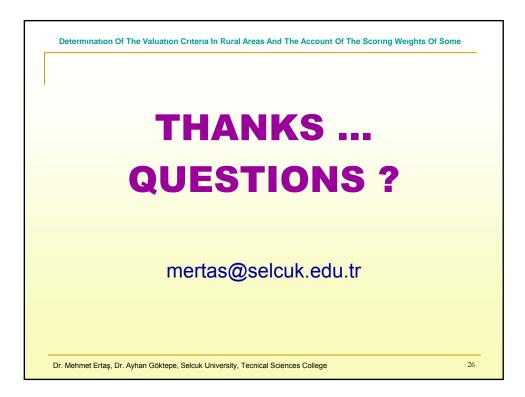


FIG Working Week 2011 Bridging the Gap between Cultures Marrakech, Morocco, 18-22 May 2011

