

Christian Thellufsen chcla@kms.dk

FIG Working Week 2011 Bridging the Gap between Cultures Marrakech, Morocco, 18-22 May 2011



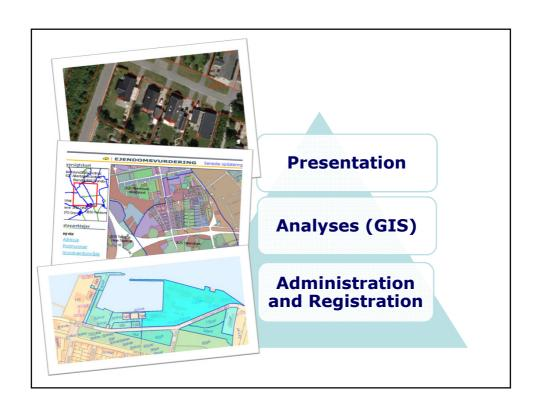


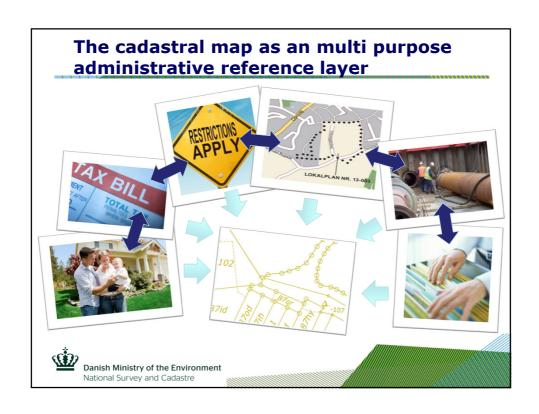
Danish Ministry of the Environment National Survey and Cadastre

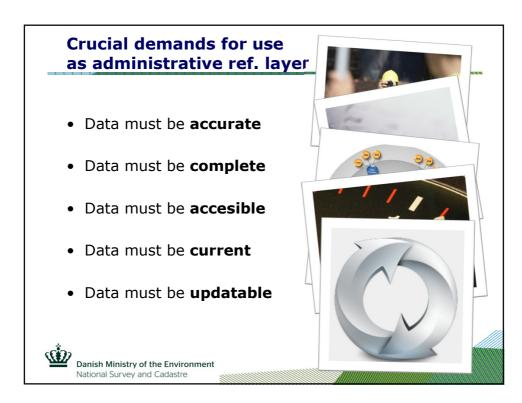
Changing role of the Danish Cadastre

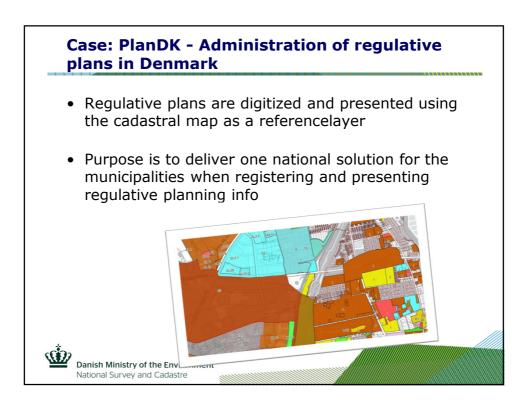
- The Danish Cadastre is the basis for all land registration in Denmark
- Role has changed from basis of land registration to a multifunctional purpose
- Digitization and focus on digital administration in the public sector has changed the focus of the cadastral parcel towards a role as a fundamental geographical reference layer

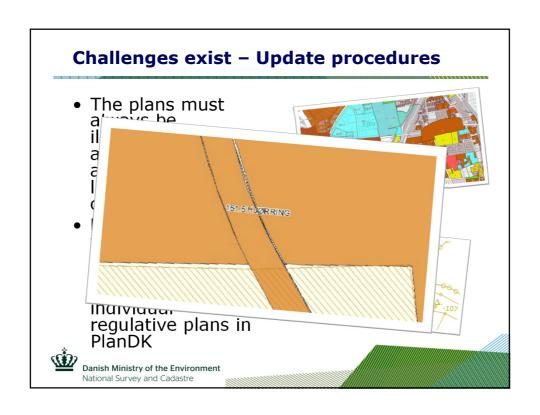


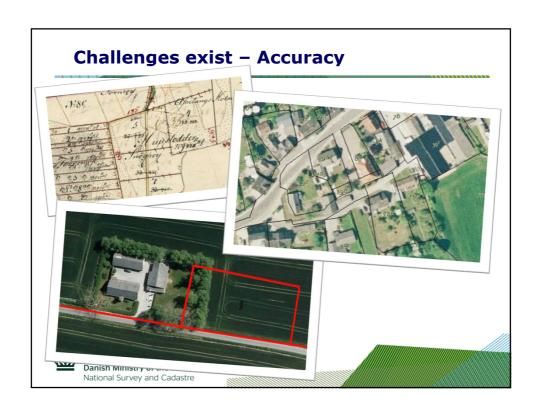




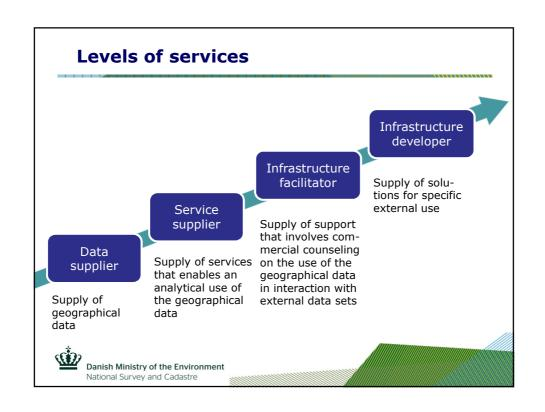


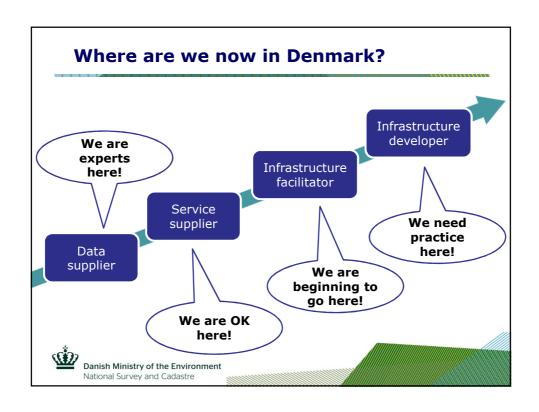












Summary

- Smartly used, cadastral data has the potential to act as an important element in any country's public geographical infrastructure
- Especially the processes of administration/registration is of value when using the cadastral map as a crossgovernmental referencelayer
- Both technological and more business policy related matters must be adressed
- It's not an easy task!



