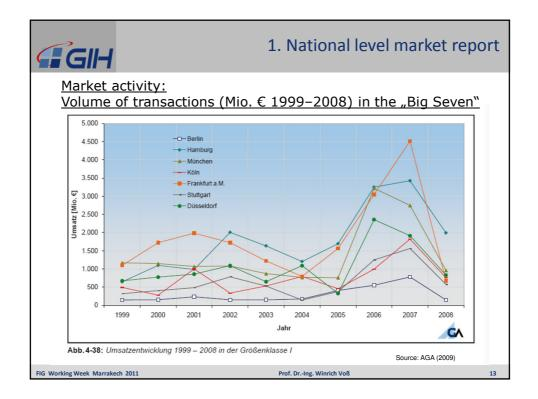
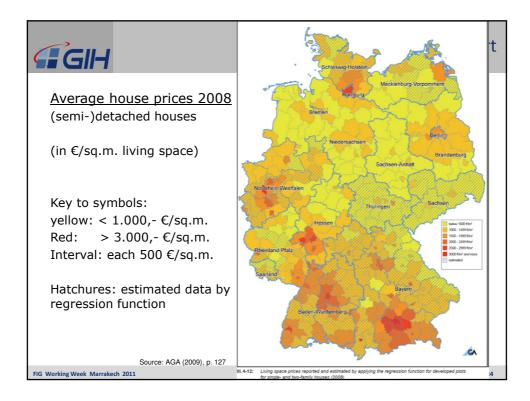




GIH							
<u>Data situatio</u>	n in the	Germa	<u>an Sta</u>	ites 2007/8	<u>3</u>		
Federal state	Administrative districts/ ndependent cities	2007 Coverage inhabitants [%]	Coverage area [%]	20 Administrative districts/ Independent cities	008 Coverage inhabitants [%]	Coverage area [%]	
Baden-Württemberg*	5	4	1	15	20	5	
Bayern	60	75	57	62	69	59	
Berlin	1	100	100	1	100	100	
Brandenburg	18	100	100	18	100	100	
Bremen	2	100	100	2	100	100	
Hamburg	1	100	100	1	100	100	
Hessen	26	100	100	26	100	100	
Mecklenburg-Vorpommern	16	90	90	17	96	100	
Niedersachsen	46	100	100	46	100	100	
Nordrhein-Westfalen	48	88	92	48	89	92	
Rheinland-Pfalz	36	100	100	36	100	100	
Saarland	7	100	100	7	100	100	
Sachsen	4	36	12	4	36	12	
Sachsen-Anhalt	14	100	100	14	100	100	
Schleswig-Holstein	15	100	100	15	100	100	
Thüringen	23	100	100	13	43	55	
Germany	322	77	76	325	77	75	






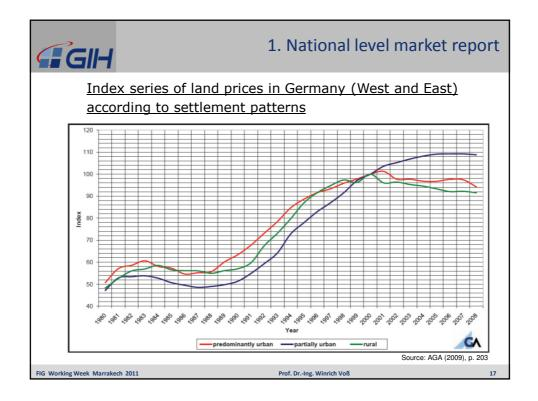
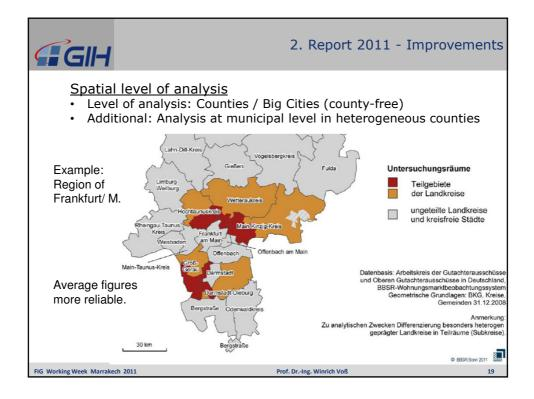




FIG Working Week 2011 Bridging the Gap between Cultures Marrakech, Morocco, 18-22 May 2011







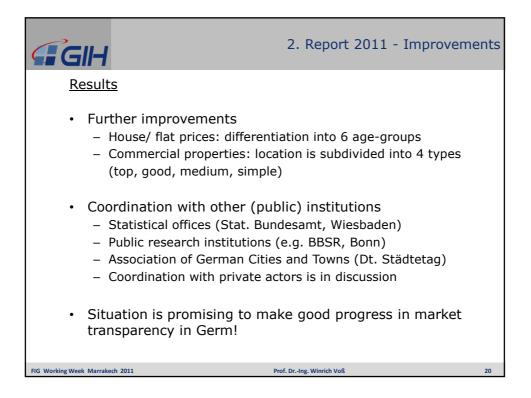




FIG Working Week Bridging the Gap between Cultures Marrakech, Marocco, 18.-22. May 2011

## **THANKS FOR YOUR ATTENTION!**

## CONTACT

Prof. Dr.-Ing. Winrich Voss Land and Real Estate Management Geodetic Institute Leibniz University Hanover GERMANY Email: <u>voss@gih.uni-hannover.de</u> Nienburger Straße 1 D-30167 Hannover Tel. +49-511-762-19927 Fax +49-511-762-19929

Internet: www.gih.uni-hannover.de