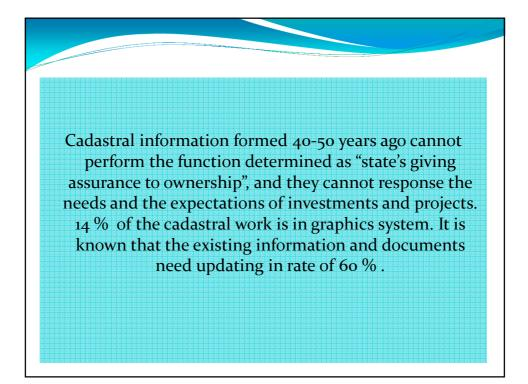
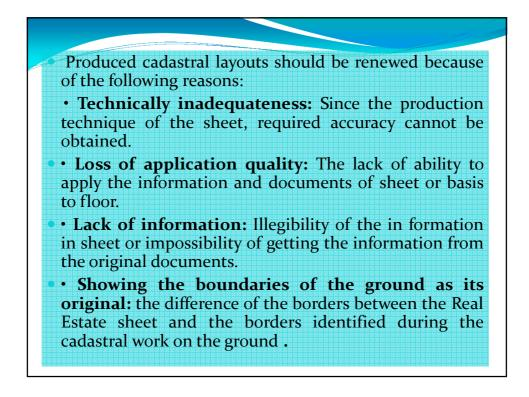


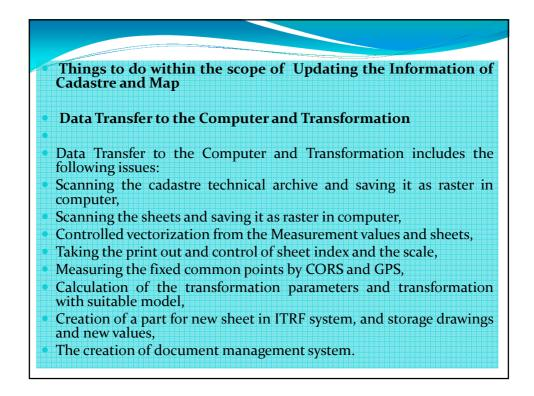
Cadastral maps produced in different regulation, scale, layout, measurement method, the coordinate and plot opening system up to now are seen in Table 1 and Table 2

e 1: Ca	dastral Maps Accord	ding to Drodu		
A REAL PROPERTY AND A REAL				
TITLITC	adstrai maps / lecore	ing to i fouu		
Rank No	Coordinate System	Number of Plot	%	
1	ITRF	26942	5.2	
2	ED-50	286624	55.0	
3	LOCAL	110817	21.2	
4	NON-COORDINATE	97154	18.6	
Total			100.00	
	adastral Maps Accor	ding to Coord		
le 2: Ca		ding to Coor	dinate Sys	
l e 2: Ca Rank No	Production Technique	rding to Coore	dinate Sys	
le 2: Ca Rank No	Production Technique Digital Method	rding to Coore	dinate Sys % 29.5	
l e 2: Ca Rank No	Production Technique Digital Method Polarization Method	rding to Coore Number 154008 127118	dinate Sys	
Rank No	Production Technique Digital Method Polarization Method Graphical Method	rding to Coore	dinate Sys % 29.5 24.4	
Rank No	Production Technique Digital Method Polarization Method	rding to Coore Number 154008 127118 91804	dinate Sys % 29.5 24.4 17.6	
le 2: Ca Rank No 1 2 3 4	Production Technique Digital Method Polarization Method Graphical Method Photogrammetric Method	rding to Coore Number 154008 127118 91804 81314	dinate Sys % 29.5 24.4 17.6 15.6	
Rank No 1 2 3 4 5	Production Technique Digital Method Polarization Method Graphical Method Photogrammetric Method Prismatic Method	rding to Coore Number 154008 127118 91804 81314 61271	dinate Sys % 29.5 24.4 17.6 15.6 11.7	

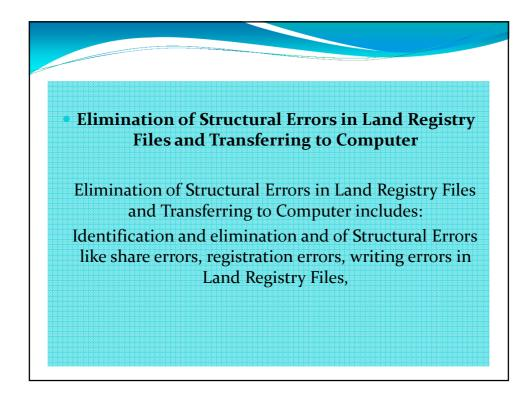




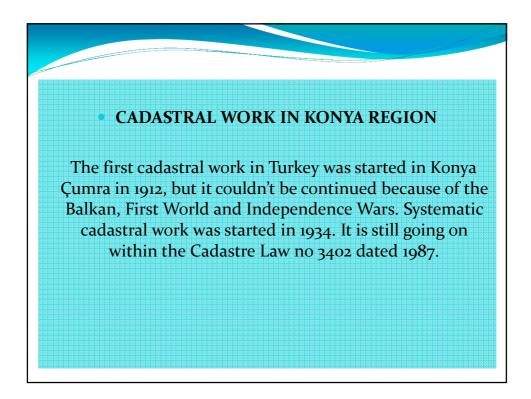








Supplying the Citizen ID numbers and entering and comparing it to the cadastre plot and integration, Creating the new records in computer, announcement and printing new file, Delivering the records as a result of announcement to the Directorate of Land Registry, As a result of the collecting data from 22 Regional Directorate, it is determined that 8,010,583 plots need renewal work as soon as possible, Within the project; In 2009, 167.000 parcels, In 2010, 2.098.000 parcels, In 2011, 1.425.000 parcels, In 2012, 410.000 parcels, totally 4.100.000 parcels are planned to be renewed (3402/22-a application).



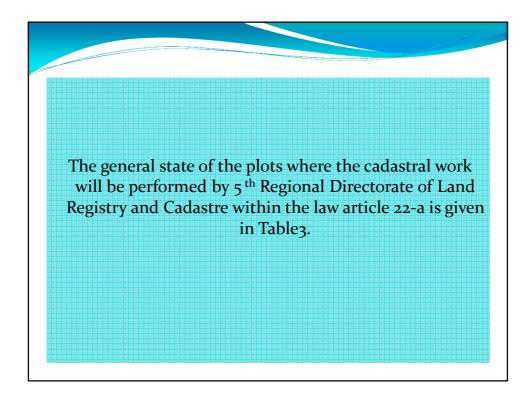


Table 3: The general state of the plots where the renovation work will be performed by Konya Regional Directorate.							
Group	Cadastre Directorate	Number of Units	Number of Plots	Area (Acre)			
1	Selçuklu Kulu	20 4	15375 2878	302173 103950			
2	Meram	19	11535	60213			
3	Karatay	26	12618	468295			
4	Karaman	13	12636	261109			
5	Aksaray	16	22825	587950			
6	Aksaray	11	26400	329800			
7	Aksaray	17	24300	324250			
3	Aksehir	4	26500	83394			
)	Bexsehir Seydisehir	7	15736 1739	73060 15325			
10	Bozkır	6	19107	61102			
11	Bozkır	4	13397	22736			
	Total	149	205046	2693357			

A coordinated operation has been performed in the auctioned work within article 22-a of Cadastre Law No. 3402 that the technical measurements have been performed by the contractor firm and the measurements have been controlled by Cadastre Directorates.

Cadastre renovation work is planned to perform in 11 packets with auction method by private sector, and the auction of the 1st and 2nd packet group places was done. Renovation work of the auctioned places was completed and they are in the stage of registration in Land Registry.

