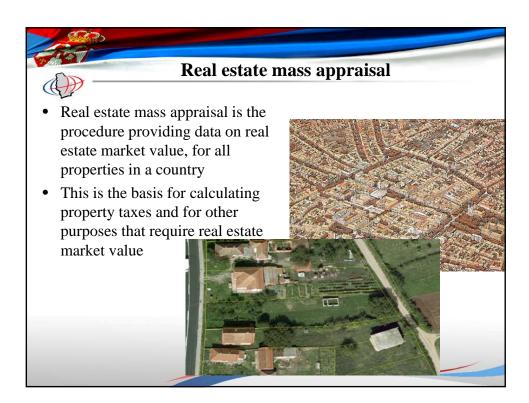
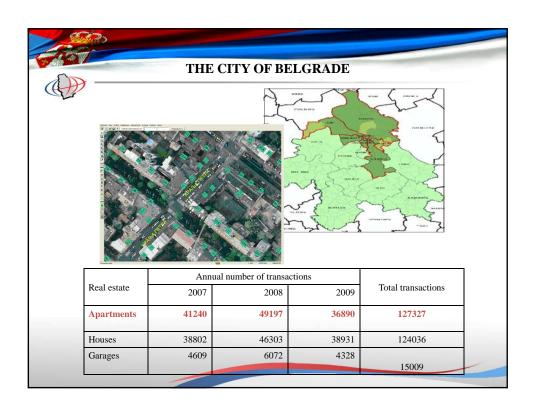


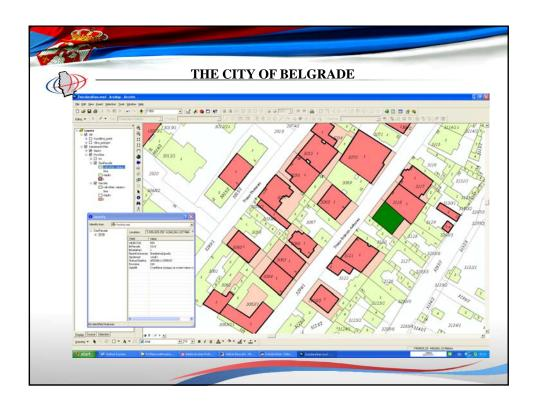
Competence of the Republic Geodetic Authority

- Based on the research conducted and successfully implemented pilot projects, in 2009, the Republic Geodetic Authority includes a new chapter on real estate appraisal in the Law on state survey and cadastre.
- Scope of work of the Republic Geodetic Authority includes real estate appraisal and registration.
- Real estate appraisal involves determination of market value for the real estate registered in the Real Estate Cadastre.
- Real estate market value, as prescribed by this law, is the value determined using the procedures and methods of real estate mass appraisal.

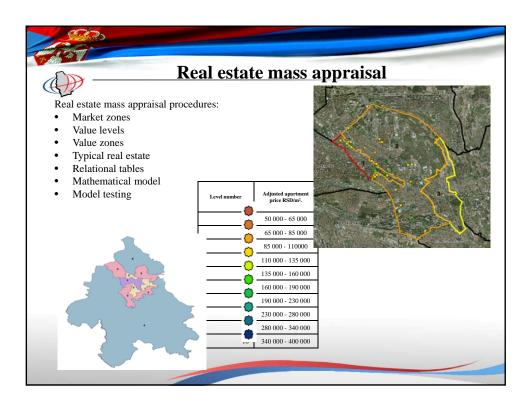


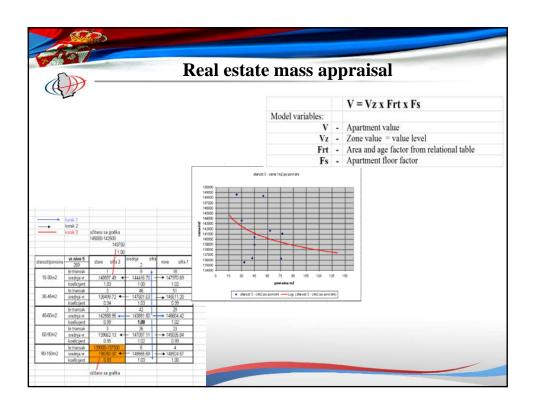
	MODELLING REAL ESTATE GROUPS	
ROUP	SUB-GROUP	
HOUSING REAL ESTATE	House	
	Apartment	
	Garage	
BUSINESS REAL ESTATE	Business buildings	
	Business areas (shop, office)	
INDUSTRIAL REAL ESTATE	Manufacturing facilities	
LAND	Construction land	
	Arable agricultural land	
	Forest land	
	Other land (infertile,)	
SPECIAL PURPOSE REAL ESTATE	Buildings for agricultural purposes	
	Real estate for mineral resources utilization	
	Real estate for electric power production	
	Gas stations	

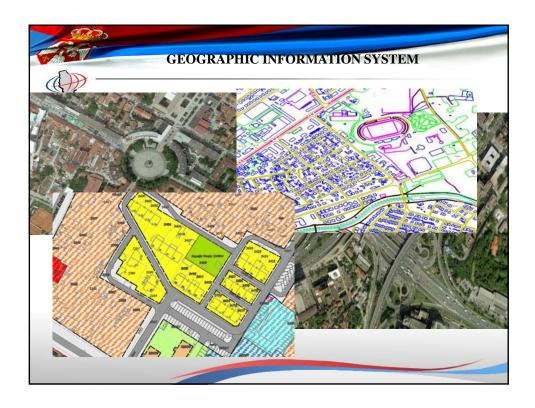














CONCLUSIONS

Republic Geodetic Authority aims towards:

- Functional solution for real estate mass appraisal for taxation purposes and cooperation with tax organs
- Transparent sales price register, offering data on real estate market, available for the appraisal purposes
- Establishing methodology and framework for real estate mass appraisal
- Development and reform of legal framework supporting efficient real estate mass appraisal, based on market information
- Establishing institutional cooperation among state organs.



