

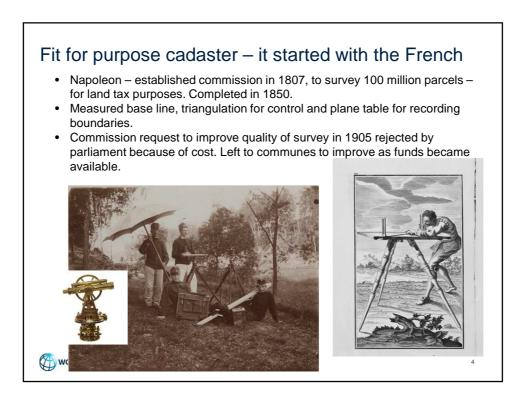
Fit For Purpose – The *only way* to establish a successful land administration system

Contents:

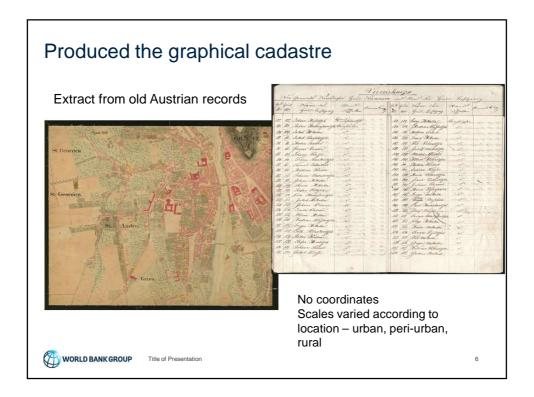
- Western Europe an early FFP methodology
- The World Bank and FFP methodology over 50 years
 - 1990's 2000's Eastern Europe and Central Asia
 - An Example Kyrgyzstan
 - 1960s Kenya
 - 1970's Malawi
 - 1980's Thailand
 - 2010's Rwanda
 - Others
- Conclusion

WORLD BANK GROUP Register it Quickly

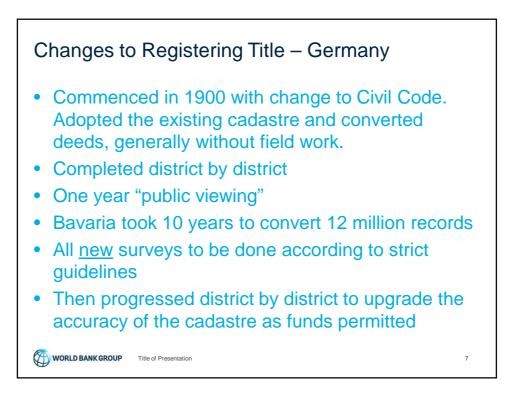


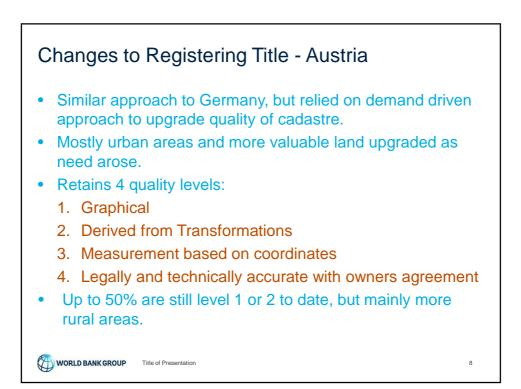


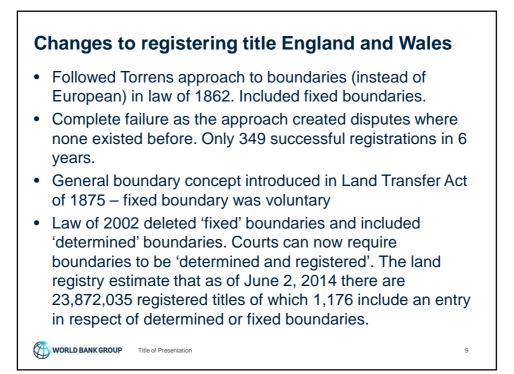


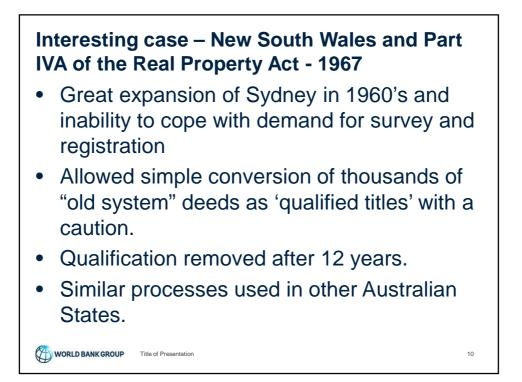


3

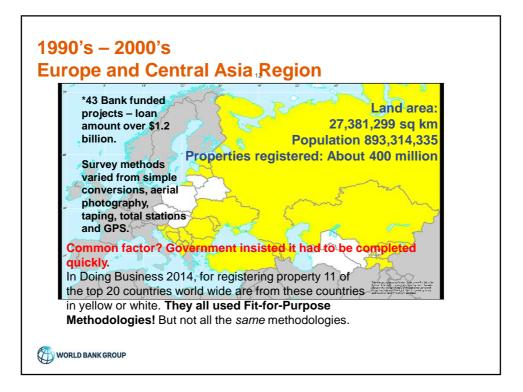


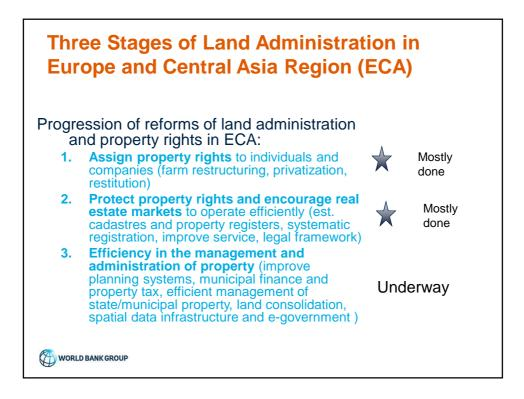




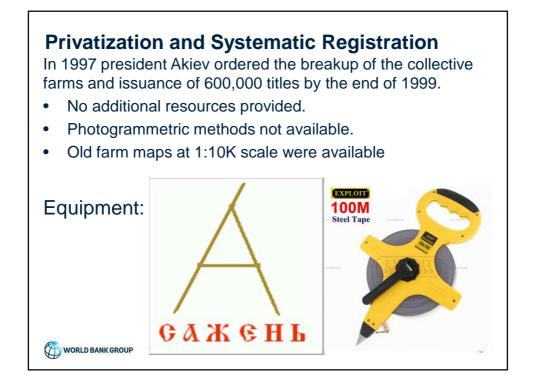


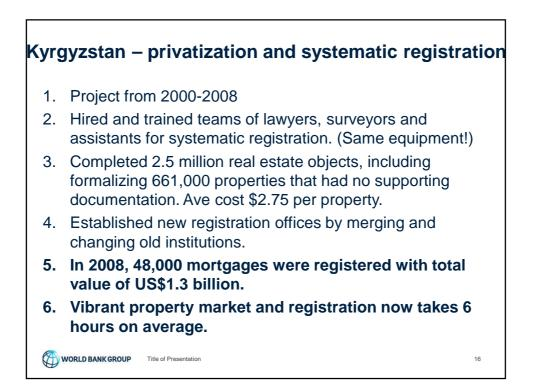


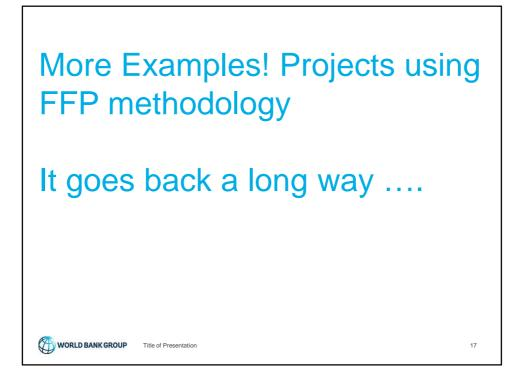















19



- 1. Owners required to plant fast growing hedges
- 2. Hedge inspectorate ensured that they complied
- 3. Junior surveyor identified hedges on aerial photographs in the field.
- 4. These unrectified records were then used to prepare the cadastre map.
- 5. Government official noted owners and adjudicated rights
- 6. Several million hectares simply registered
- 7. Several hundred thousand owners registered

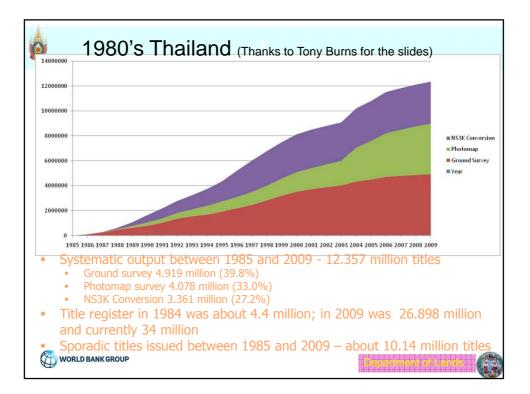
WORLD BANK GROUP Title of Presentation



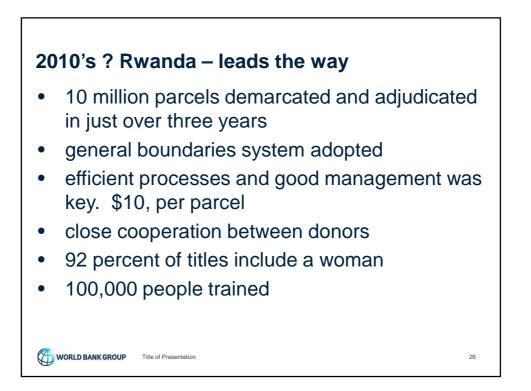








 Thailand - L ee and Tax Collect egistration 5,618,		
Туре	Thai Baht	US\$ m
Fee	11,809,113,175	366.6
Income Tax	15,356,349,849	476.8
Income Tax Surcharge (held < 5 Years)	15,356,349,849 2,081,369,121	476.8 64.6
Surcharge (held < 5 Years)	2,081,369,121	64.6
Surcharge (held < 5 Years) Stamp Duty	2,081,369,121 2,479,867,157 31,725,867,157	64.6 77.0



27

Selected Others:

Peru – Over 1 million properties surveyed and registered in 1998 using total stations. Urban area. 75% female ownership!

Laos – 770,000 registered properties since 1997 and effective registration system established nationwide. Survey done primarily with photomaps.

Caribbean – British Directorate of Overseas Surveys used 'General boundaries' used since the 1950s - In Africa and the Caribbean - Antigua, British Virgin Islands, Turks and Caicos Is, Anguilla, Cayman Is, and St. Lucia. Completed the islands.

Cambodia – 1.5 million properties surveyed using orthophotomap interpretation and total stations when necessary.

WORLD BANK GROUP Title of Presentation

