

SECURING LAND AND PROPERTY RIGHTS FOR ALL

# Towards the STDM Version 1.0 Release


2014 FIG Director Generals Forum 20 June 2014, Kuala Lumpur Convention Centre

FACILITATED BY:

UN@HABITAT
FOR A BETTER URBAN FUTURE

# THE KEY CHALLENGE

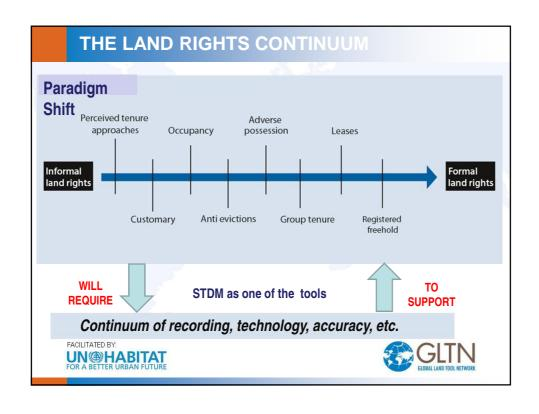
How to support various tenure types & systems at scale to enable land reform and secure land and property rights for all?

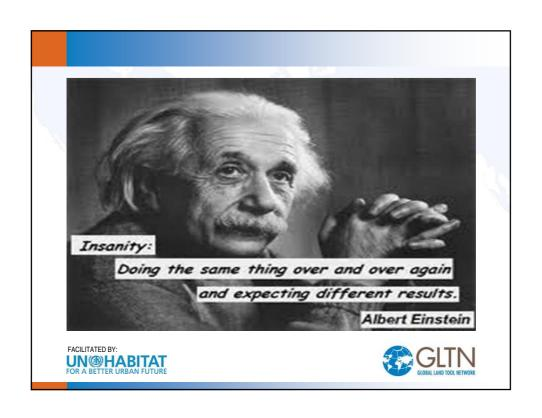


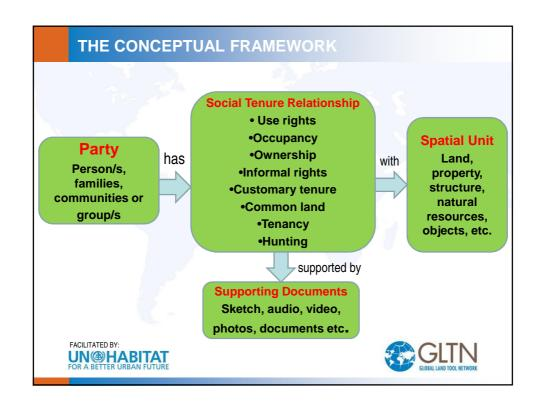


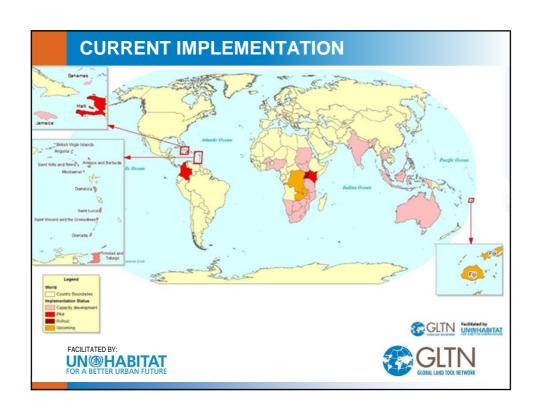




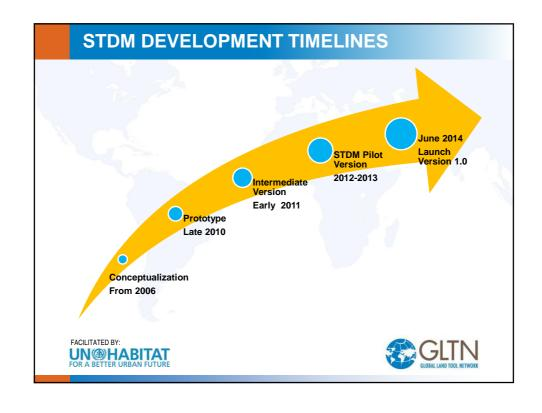








# \*\*Supports the continuum approach \*Facilitate the recording of all forms of land rights and claims \*Based on open and free software packages \*Based on global standard (LADM) \*Complements other tools and development interventions \*Easy to use, affordable \*Encourages participation and transparency \*Empowers poor communities and nontechnical land stakeholder \*FACILITATED BY: UNINHABITAT FOR A BETTER URBAN FUTURE



### **VERSION 1.0 FUNCTIONALITIES**


- Users can design or extend existing data management forms
- Create a custom hierarchy of administrative units
- Manage permissions of users to specific modules
- Simple report builder for generating tabular reports
- Design and share custom templates of map-based documents/reports
- Generate map-based documents in batch using default or custom templates
- Import and export wizards that support the both textual and spatial data





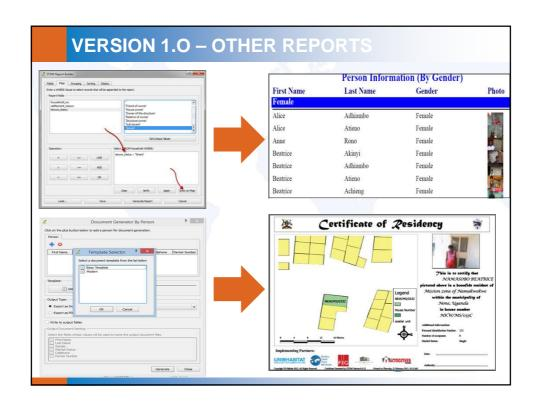














# **KEY PARTNERS**

- FIG
- FIG Foundation / Young Surveyors Network
- University of Twente/ITC
- World Bank
- Kadaster International
- Slum Dwellers Internationa
- Habitat for Humanity International
- Huairou Commission
- IFAD
- Asian Coalition for Housing Rights
- UN-Habitat regional offices
- National and local government units
- Partners at Country Level
- COMMUNITY GROUPS





# **DEVELOPMENT PARTNERS**

### 1.Governments of:

- Sweden
- Norway
- Netherlands
- 2.IFAD
- 3.Cities Alliance
- 4.UN-Habitat
- **5.GLTN Partners**
- **6.Community Groups**





