LAMP II

Land Registration Project in Jamaica (XXV FIG KUALA LUMPUR 2014) 17 JUNE 2014

> KOH, Munsung Land Surveyor munsung@lx.or.kr

LX Korea Cadastral Survey Corporation



International Federation of Surveyors, FIG Congress 2014, Kuala Lumpur, Malaysia, 16 – 21 June

Rationale for Topic

- To share LX's experiences from LAMP* project
- To emphasize the considerations for improvement of Jamaican land registration issue

* LAMP : Land Administration and Management Programme



TABLE OF CONTENTS

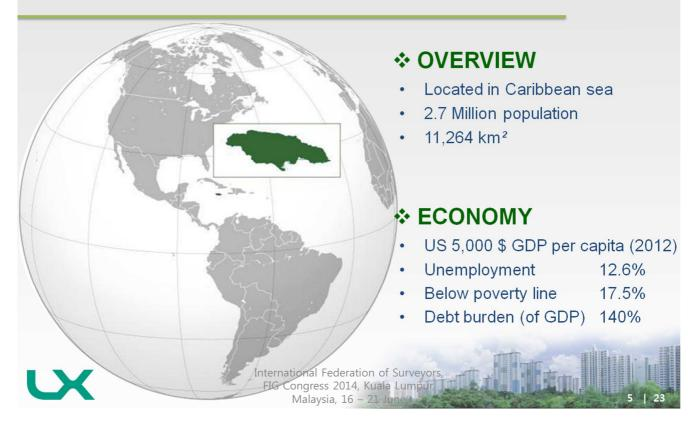
 Jamaica - LAMP II 1. INTRODUCTION Land Registration Issue Cadastral Computerization Systematic Survey 2. LX ACTITIVIES Others Systematic Survey 3. ISSUES DRIVEN Others Additional Thought 4. CLOSING Reference International Federation of Surveyors, FIG Congress 2014, Kuala Lumpur, **UX** Malaysia, 16 – 21 June

PART I. INTRODUCTION



1. INTRODUCTION

JAMAICA



1. INTRODUCTION

LAMP

❖ LAMP I

- Pilot project started in 2000 by GOJ* & IDB*
- Assist issuing property titles at reduced time and costs

♦ LAMP II

- The second phase started in 2010 by GOJ, Geoland & LX (KCSC)*
- · Pursuit of more improvement on Jamaican land registration
- Target Area (St. Elizabeth)
 - St. Elizabeth parish (suburban)
 - Lowest land registration (33%)



·Light Blue: < 50%

- .Dark Blue : 50% ~ 70
- GOJ: Government of Jamaica IDB: Inter-American Development Bank CONTROL TO CONTROL TO SURVEY: Source: National Land Agency, Jam
- * KCSC: Korea Cadastral Survey Corpor

1. INTRODUCTION

LAND REGISTRATION ISSUE

* The System

- Title registration (1889) prevails due to indefeasibility & land commoditization
- Sporadic registration upon individual application
- Low land registration (30%) in suburban area

❖ The Problem

Titling takes 24 months or more which deters volunteer registration

The Difficulties 1

- Land owners (unable/difficult to)
- Prove 30 year root of Title
- Show proper land contracts
- Provide Property Tax Certificate
- Comply with requirements of subdivision

❖ The Difficulties 2

- Referees
- Rigid Law Conductors
- Limited numbers in practice
- Extreme care



International Federation of Surveyors * Source: National Land Agency, glamalida, Kuala Lumpur, Malaysia, 16 – 21 J

PART II.

LX ACTIVITIES



2. LX ACTIVITIES **OVERVIEW Applicant (Land Owner)** Surveyor **Attorney** 1. Computerization Certificate of Title Survey 2. Systematic Survey Compliance Plan Approval **Approval** Approval Request Approval Request Survey Dept. Title Dept. **National Land Agency (Government)** apacity Building International Federation of Surveyo UX FIG Congress 2014, Kuala Lun Malaysia, 16

2. LX ACTIVITIES - 1

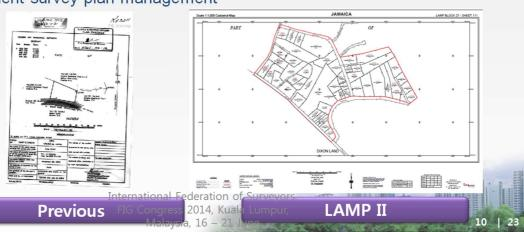
CADASTRAL COMPUTERIZATION

Our Activities

- Digitization of index cards (25,856 parcel information)
- Vectorization of survey plans (21,280 floating diagrams)

Benefits

- · Basic system development for cadastral mapping
- · Convenient survey plan management

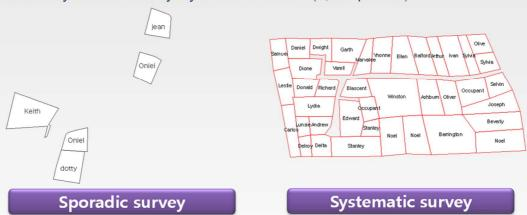


2. LX ACTIVITIES - 2

SYSTEMATIC SURVEY

Our Activities

Community-based survey by **Network-RTK** (4,000 parcels)



❖ Benefits

 Productivity increase
 Property Tax Roll update Accurate land management



International Federation of Surveyors FIG Congress 2014, Kuala Lumpur, Malaysia, 16 - 21 Ju

*BENEFITS: SYSTEMATIC SURVEY

PRODUCTIVITY INCREASE

Land survey productivity increased

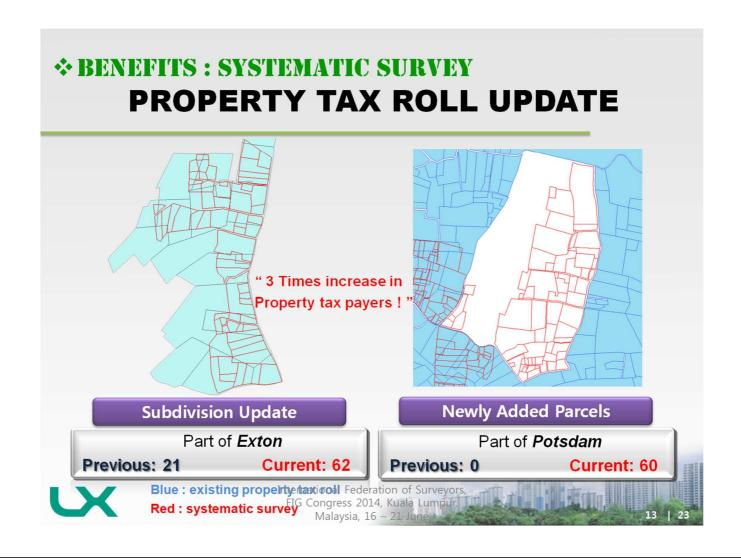
- Previous Total station survey: 3 surveys/day
- **Network-RTK** survey: 4 surveys/day in reduced time (30% increase)

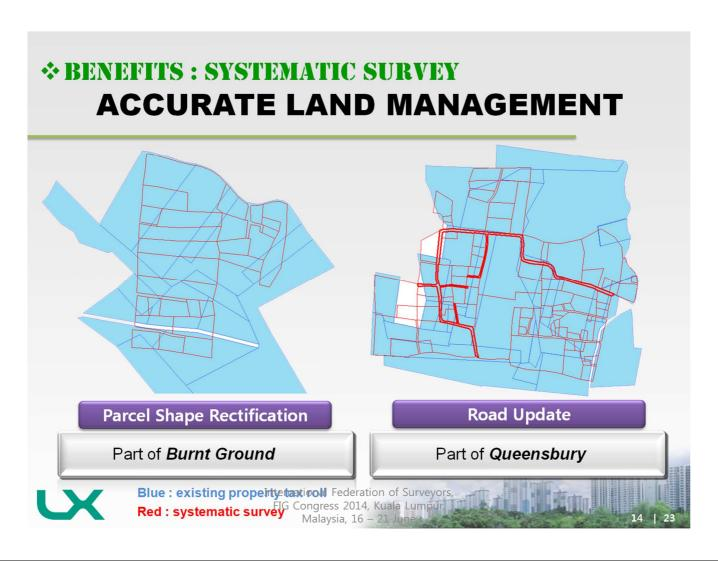
Land registration fee reduction

- Systematic survey updates parcel size
- Smaller parcel size charges less registration fee



"(in most cases) Parcel size becomes smaller after Systematic surveyors FIG Congress 2014, Kuala Lumpur,





2. LX ACTIVITIES - 3

CERTIFICATE OF COMPLIANCE

Our Activities

- · Issue Certificate of Compliance to detour long titling process
- Assist Title-less to obtain loans for agriculture purposes

❖ Benefits

- Assist those who have difficulties following official titling process
- Processing time decreased (from 24 months to 6 months)





2. LX ACTIVITIES - 4

CAPACITY BUILDING

Our Activities

- Seminar on Korean cadastral development, *University of Technology*, 2010
- Surveying Equipment donation to GOJ & university, 2011
- High level invitation to Korea: Smart Geospatial Expo, 2010, 2012
- Decision making level & Working level invitation to Korea, 2013, 2014

❖ Benefits

- Understanding of importance of cadastre & improved relationship with Korea
- · Enhancement of surveying condition







PART III.

ISSUES DRIVEN



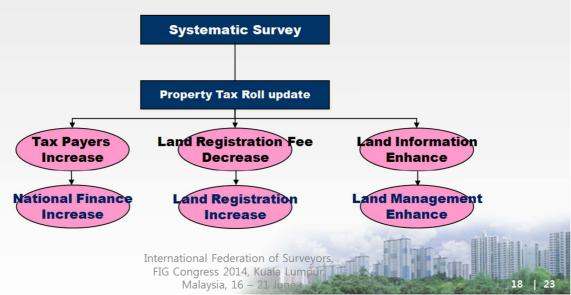
International Federation of Surveyors, FIG Congress 2014, Kuala Lumpur, Malaysia, 16 – 21 June

17 | 23

3. ISSUES DRIVEN

❖ Systematic survey, Beneficial & Necessary Process

- Government benefits by expanding tax payers
- Title-less benefits by reduction of registration fee
- Nation benefits by accurate land management



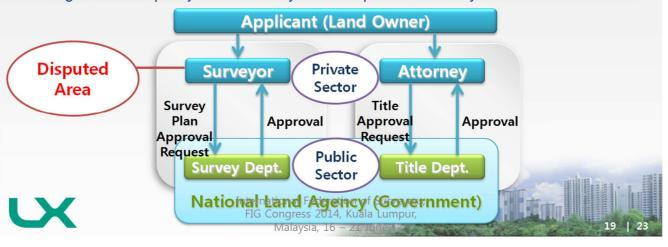
3. ISSUES DRIVEN

* Adjudication Committee, Mediator

- Disputed Areas considered as major hindrance for land registration
- Authorities required to solve land ownership dispute

❖ Public & Private sector cooperation, Facilitator

- Better solution driven from Public with authority, and Private with flexibility
- · Legal service quality enhanced by influx of private attorneys



PART IV.

CLOSING



ADDITIONAL THOUGHT



Thank You

I deeply appreciate your attention and patience.

