



#### APPLICATION OF GIS ANALYZES WITH CLOUD COMPUTING

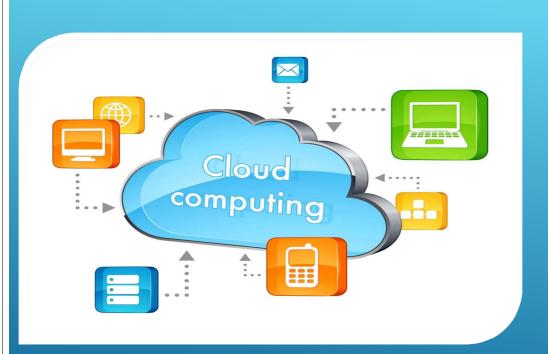
Sevket BEDIROGLU, Volkan YILDIRIM and Selouk ERBAS (Turkey)

Karadeniz Technical University Geographic Information Systems Laboratuary

GisLab

XXV International Federation of Surveyors Congress, Kuala Lumpur, Malaysia, 16 – 21 June 2014

XV FIG CONGRES 16-21 June Kuala Lur





Cloud computing is a mode for enabling ubiquitous convenient, on-demand network access to a shared pool of configurable computing resources (e.g. networks, servers, storage applications, and services (NIST).

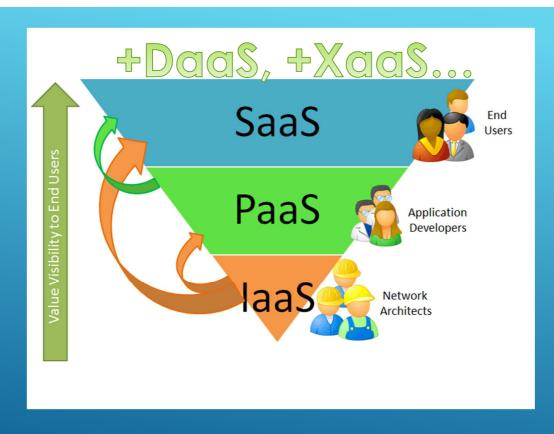
WHAT IS CLOUD COMPUTING (CC)?



- ► Cloud computing is a term used to refer to a model of network computing where a program or application runs on a connected server or servers rather than on a local computing device such as a PC, tablet or smartphone. (Otey, M.,2011)
- ► The difference with cloud computing is that the computing process may run on one or many connected computers at the same time, utilizing the concept of <u>Virtualization</u>.
- ▶ With virtualization, one or more physical servers can be configured and <u>partitioned</u> into multiple independent "virtual" servers, all functioning independently and appearing to the user to be a single physical device.(EMA, 2013)

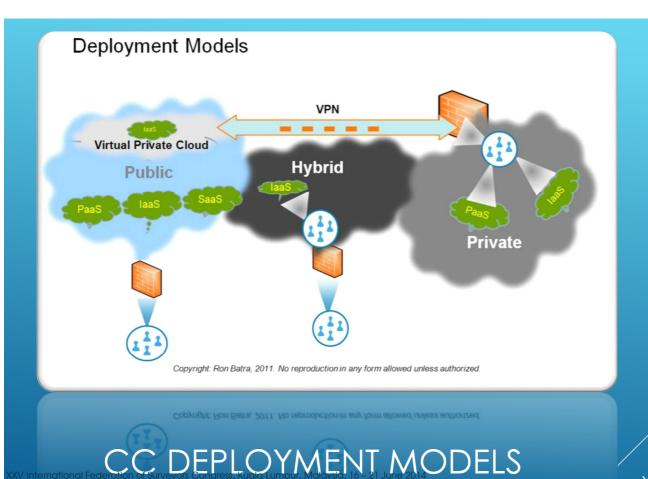
XXV International Federation of Surveyors Congress, Kuala Lumpur, Malaysia, 16 - 21 June 2014

XV FIG CONGRES 16-21 June Kuala Lur



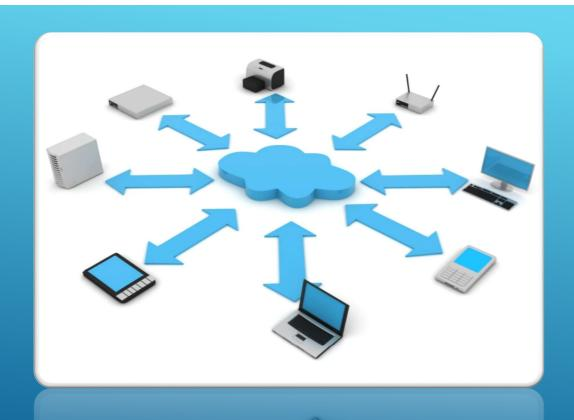


CC SERVICE MODELS



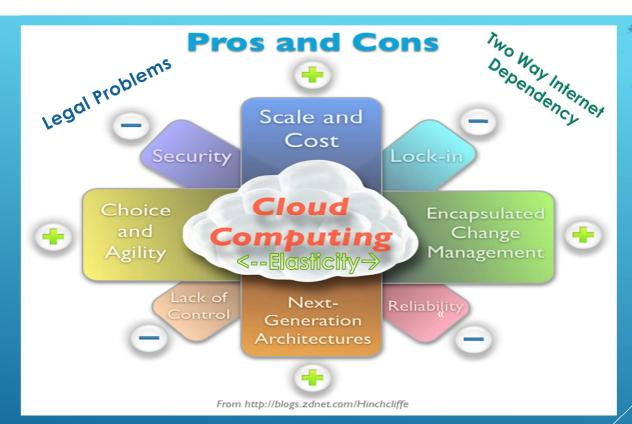


XV FIG CONGRES 16-21 June Kuala Lur



SHARE POOL







XV FIG CONGRES 16-21 June Kuala Lur

ADVANTAGES,, DISADVANTAGES...





LINK

XXV International Federation of Surveyors Congress, Kuala Lumpur, Malaysia, 16 – 21 June 2014

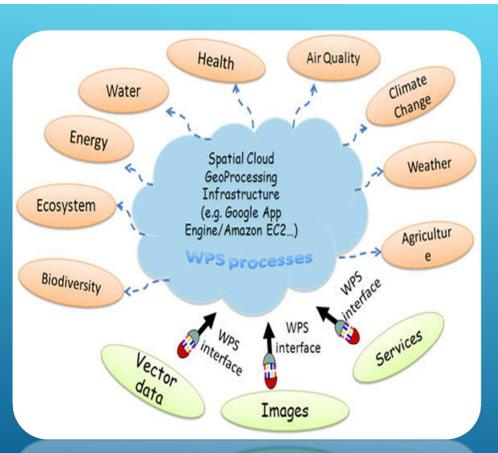






### WHAT IS SPATIAL CLOUD COMPUTING

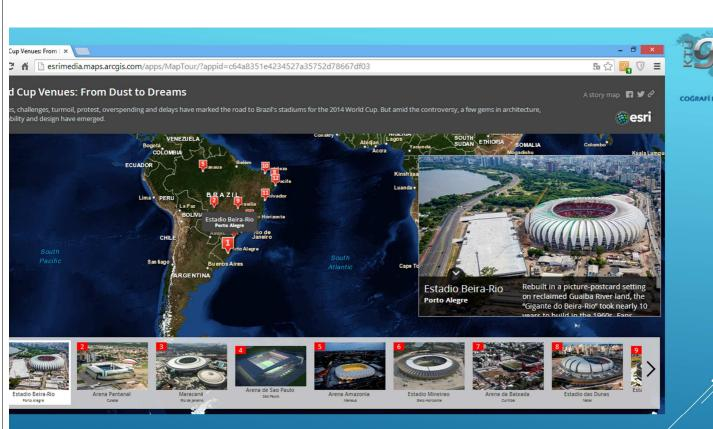
XV FIG CONGRES 16-21 June Kuala Lur





- \*Working interoperobable
- \*Easy access, fast update
- \*Access to huge datasets
- \*Easy applicable, enjoyable ex: buffering grandmom

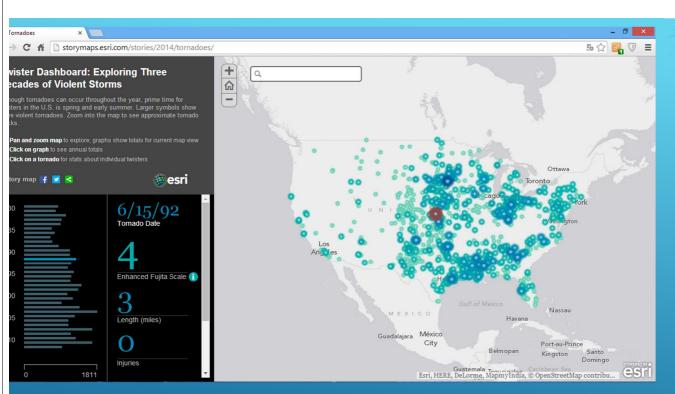
XXV International Federation of Surveyors Congress, Kuala Lumpur, Malaysia, 16–21 June 2014




WORLD CUP 2014-BRAZIL



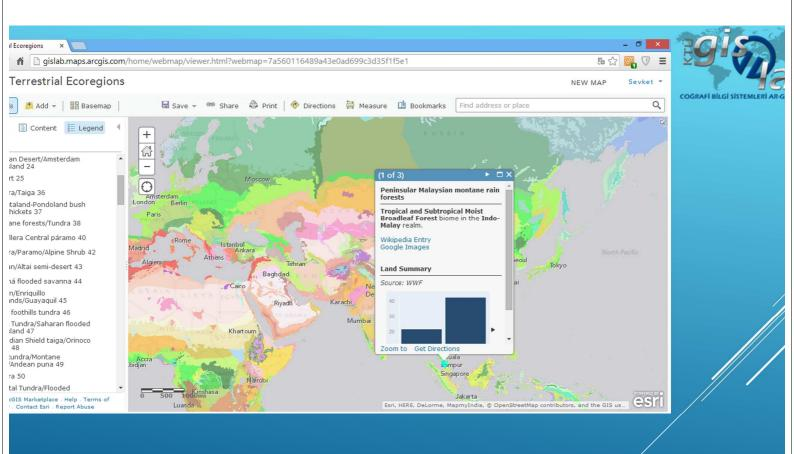
XV FIG CONGRE 16-21 June Kuala Lu





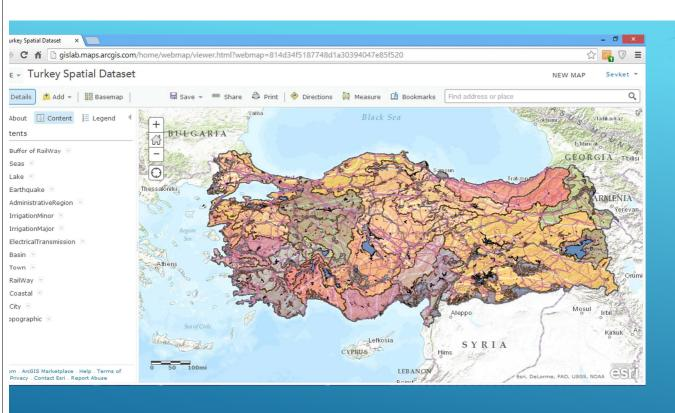
ORNADO DASHBOARD FOR DECADES Surveyors Congress, Kuala Lumpur, Malaysia, 16–21 June 2014





#### TERRESTRIAL ECO REGION MAPS



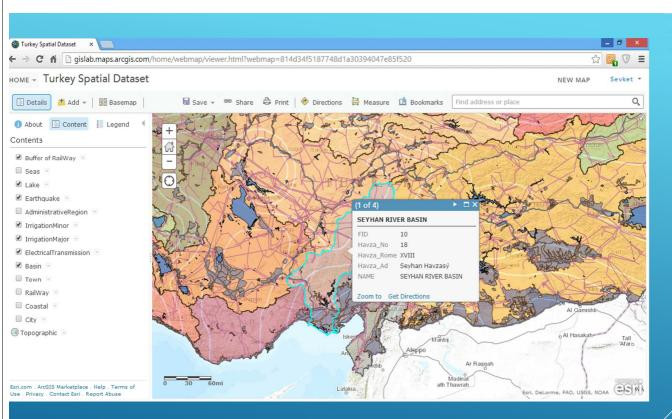




#### TURKEY SPATIAL DATASET ON CLOUD

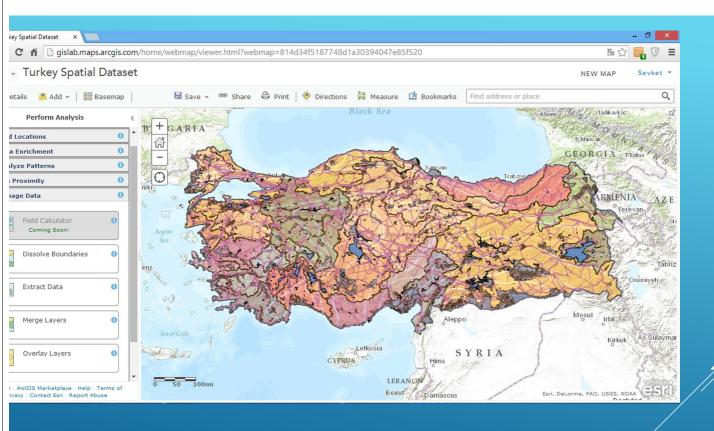
XXV International Federation of Surveyors Congress, Kuala Lumpur, Malaysia, 16 – 21 June 2014

XV FIG CONGRE 16-21 June Kuala Lu

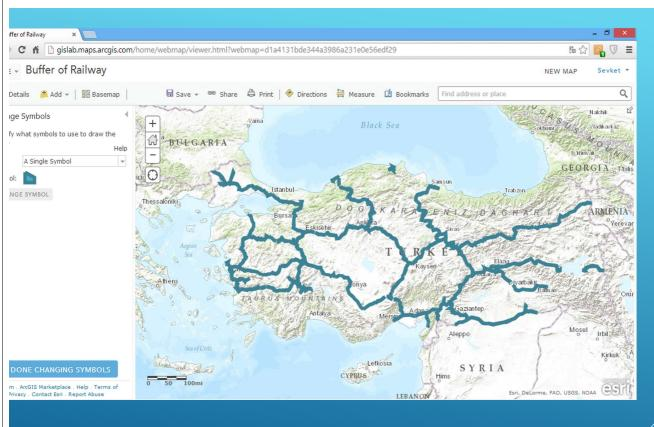




#### ATTRIBUTE QUERY ON CLOUD



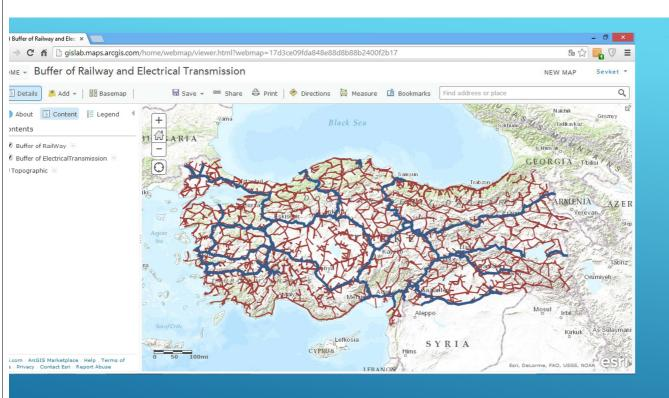
#### PERFORMING ANALYZE





#### GIS ANALYZE ON CLOUD

XV International Federation of Surveyors Congress, Kuala Lumpur, Malaysia, 16 – 21 June 2014





#### RESULT OF ANALYZE

XV FIG CONGRE 16-21 June Kuala Lu

- I- Ancient Silk Way anf Caravan Way Presentation Project with CC
- Funder: Turkey Nature and Habitat Group www.gislab.com.tr/kervan2
- II- Presentation of Agriculture Events in Giresun/Eynesil, with CC
- Funder:Giresun Local Admninistrative www.gislab.com.tr/eynesil
- III- Detection and Presentation of Tourism Events with CC Technology
- http://www.gislab.ktu.edu.tr/trb/
- > IV- Natural Gas Pipeline Detection Project (just presentation of final layers)
- http://www.gislab.ktu.edu.tr/tubitakraster/index.html
- Funder: Turkey Scientific and Technis Research Organization

## CLOUD PROJECTS DONE BY KTU GISLAB

XXV International Federation of Surveyors Congress, Kuala Lumpur, Malaysia, 16 – 21 June 2014

#### References

COCANI BIGI SISTEMI EN ANGEL


- ► EMA, An ENTERPRISE MANAGEMENT ASSOCIATES® (EMA™) White Paper Prepared for MicroStrategy August 2013
- Micheal OTEY, Is the Cloud Really Just the Return of Mainframe Computing? Mar 22, 2011 | SQL Server Pro
- www.javatpoint.com
- thoughtsoncloud.com
- http://ronbatra.blogspot.com.tr/2011/06/cloud-model-value-propositions.html
- http://www.zdnet.com/blog/hinchcliffe/eight-ways-that-cloud-computing-will-change-business/488
- http://www.critigen.com/solutions/arcgis-online-fasttrack
- http://www.esri.com/
- http://cisc.gmu.edu/projects/Spatial%20Cloud%20Geoprocessing.htm
- Grazzilnteractive
- www.stat.ucla.edu
- http://www.hakanuzuner.com/index.php/cloud-computing-servisleri-saas-software-as-a-service-paas-platform-as-a-service-iaas-infrastructure-as-a-service.html
- XXV International Federation of Sking-former-wangnanchi-group-ctp-rivaz-bachani-joins-angani-zo-as-coo,

XV FIG CONGRE 16-21 June Kuala Lu

#### THANKS...



FIRSTLY TO ALL AUDIENCE IN THIS SESSION



KTU GISLAB RESEARCHERS IN TURKEY









# WITH THE HOPE OF MEETING AT TURKEY FOR FIG. 2018