



Modelling tropical forest microclimate using remotely-sensed data

Zulkiflee Abd Latif & Eran Sadek Said Mohd Sadek

Universiti Teknologi MARA Email: zulki721@salam.uitm.edu.my

Commission No. 3







Introduction

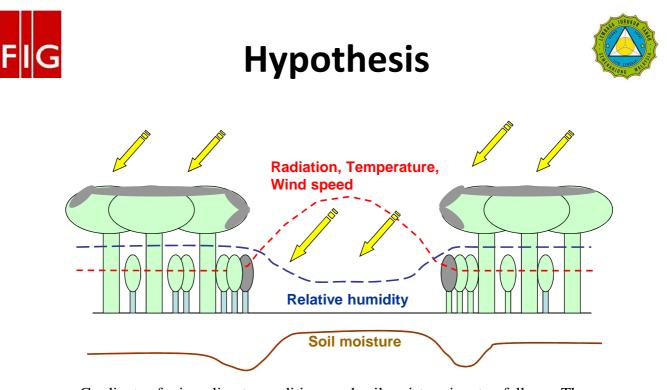


- Wind throw often creates canopy gaps which can dramatically change the microclimate and soil water balance (Abd Latif & Blackburn, 2010).
- Microclimate influence the regeneration dynamics and habitat properties.
- Understanding the microclimatic conditions in canopy gaps is a prerequisite in developing and improving techniques for forest management and conservation practices.





UPM



Gradients of microclimate conditions and soil moisture in a treefall gap. The grey areas on the vegetation are parts of the crowns that receive direct solar radiation.





XXV International Federation of Surveyor Congress, Kuala Lumpur, Malaysia, 16 – 2 June 2014






- Information is scarce on:
 - how precisely gap size and shape affects the microclimates within canopy gaps and beneath surrounding tree canopies
 - how the spatial distribution of gaps influences microclimate across entire forest stands.
 - Remote sensing is increasingly seen as an important tool in forest studies where spatial properties of trees can be obtained over large areas



XXV International Federation of Surveyors Congress, Kuala Lumpur, Malaysia, 16 – 2 June 2014







Field Measurement



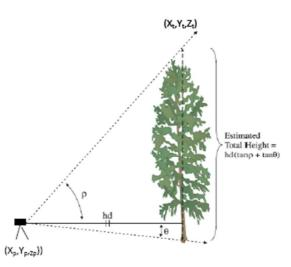


Figure 6.1 Conventional method of measuring total tree height in the field using trigonometric and surveying techniques.

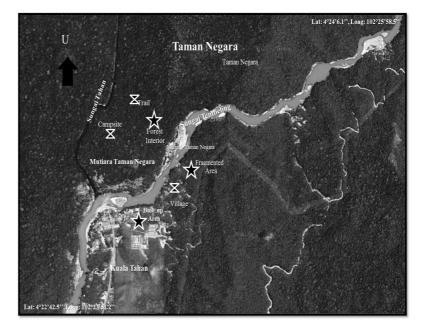




Study area



- The study area is located at Kuala Tahan, Pahang (known as Pahang National Park).
- Six points were selected in an accessible area at the entrance of Pahang National Park and its surrounding area. The points indicated as star and hourglass are locations where automatic weather stations and temperature data loggers (Tinytag) were placed respectively.





XXV International Federation of Surveyors Congress, Kuala Lumpur, Malaysia, 16 – 2 June 2014

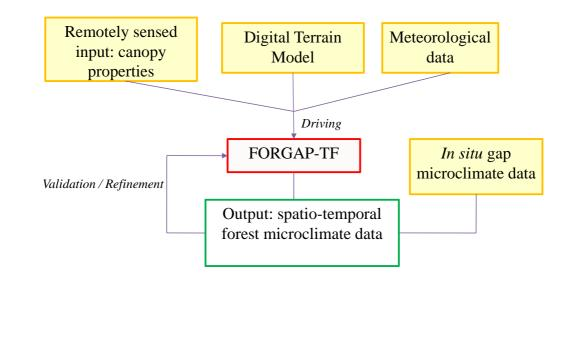






Methodology









XXV International Federation of Surveyor Congress, Kuala Lumpur, Malaysia, 16 – 2 June 2014





Methodology



- The points indicated as star and hourglass are locations where mobile weather stations and temperature data loggers (Tinytag) were placed respectively.
- The microclimate measurements of seven days were observed (Julian days: 52nd-58th, 2012), results from only five days (53rd-57th,2012).
- The measured microclimate parameters are solar radiation (I), air temperature (Ta), relative humidity (h), wind speed (v) and rainfall (r).

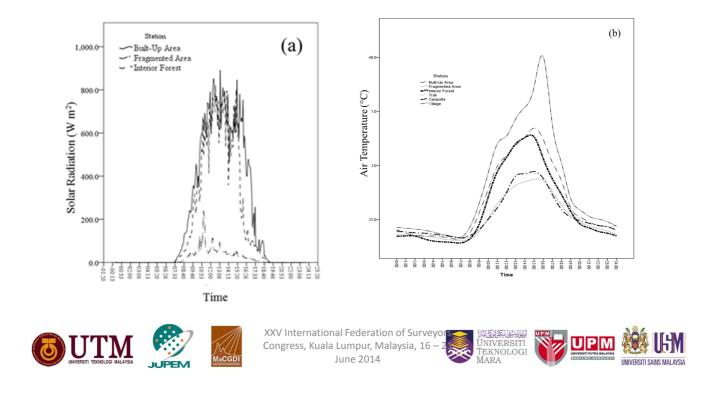






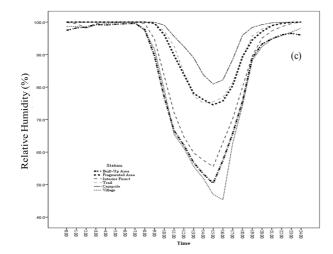


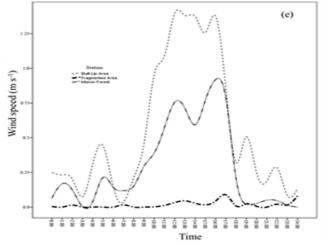














XXV International Federation of Surveyor Congress, Kuala Lumpur, Malaysia, 16 – 2 June 2014

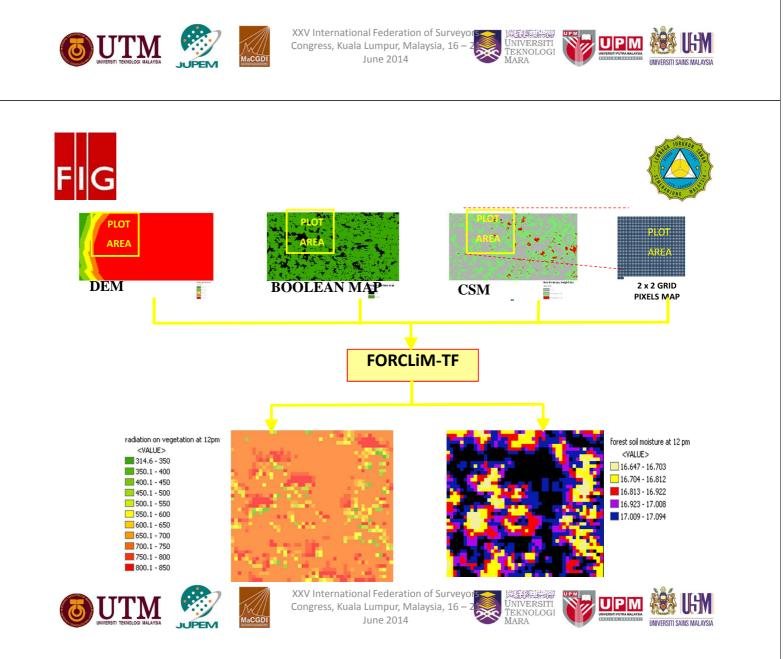




Forest microclimate modelling



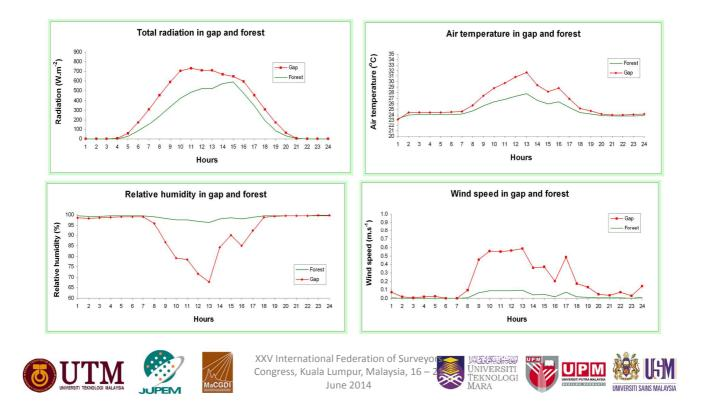
- FORCLiM-TF model was developed based on previous reviewed literature and *in-situ* field measurements.
- Written using a dynamic script modelling language, PcRaster.
- Comprises 2 sub-modules, radiation and soil water balance.
- Driven by spatial inputs from remote sensing (canopy height, gap map, LAI, DEM, canopy extinction coefficient map) and meteorological data from a nearby weather station.
- FORCLiM-TF model generated outputs both spatial and temporal estimates of forest microclimates.





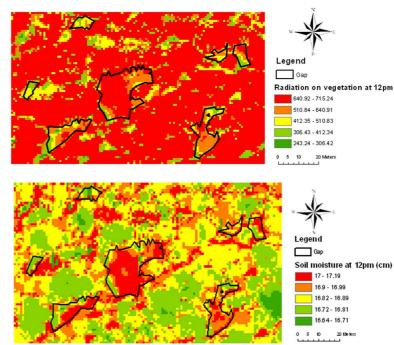
Results







Spatial outputs of microclimate condition (total radiation) and soil moisture for a specific time point (solar noon) which illustrate the detailed spatial information that the model is able to generate.







XXV International Federation of Surveyo Congress, Kuala Lumpur, Malaysia, 16 -June 2014





17 - 17.19 16.9 - 16.99 16.82 - 16.89 16.72 - 16.81 16.64 - 16.71



20 13



Conclusion



- This study has demonstrated that it is possible to drive a simulation model using gap and canopy data derived from remote sensing in order to generate spatial and temporal estimates of microclimate and soil water content.
- Preliminary results have supported hypotheses established for the study.





```
XXV International Federation of Surveyor
Congress, Kuala Lumpur, Malaysia, 16 – 2
```



Acknowledgement



- Financial assistance from Malaysian Land Surveyors Board (LJT).
- Fundamental Research Grant Scheme (FRGS), Ministry of Education(600-RMI/ST/FRGS 5/3/Fst (25/2009).
- Forest Research Institute Malaysia (FRIM).







JNIVERSITI TEKNOLOGI







Thank you for your attention!

Applied Remote Sensing & Geospatial Research Group Universiti Teknologi MARA, Malaysia

> Email: zulki721@salam.uitm.edu.my, zabdlatif@gmail.com





XXV International Federation of Surveyors Congress, Kuala Lumpur, Malaysia, 16 – 2 June 2014

