

Why a new approach?

Trends & developments:

- Shift in responsibility from government to citizens
- Governmental budget cuts
- New technical solutions:
 - Increased availability
 - Accepted by users
- Demand for public participation from:
 - Governments
 - Citizens (broadly defined)

Types of land consolidation

Rural land consolidation

Voluntary re-allotment

Urban land consolidation

Formal land consolidation

Regional land consolidation

Environmental land consolidation

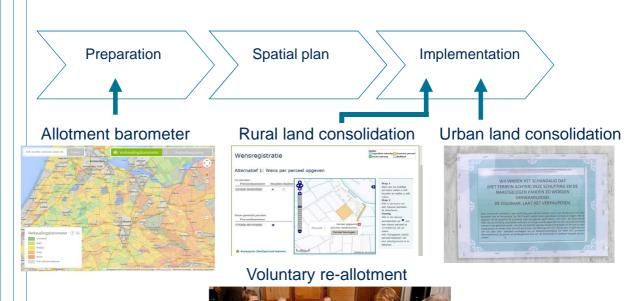
Forestry land consolidation

Based on Demetriou (2014) and Law on the development of rural areas (2007)

XXV International Federation of Surveyors Congress, Kuala Lumpur, Malaysia, 16 – 21 June 2014

kadaster

The new approach applied



XXV International Federation of Surveyors

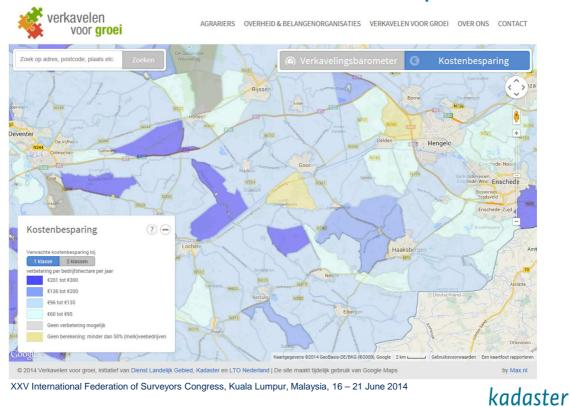
The allotment barometer

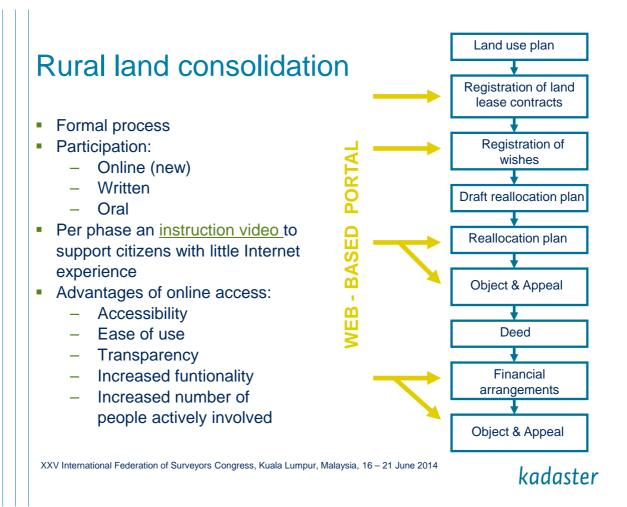
What	Determines: Quality of agricultural parcel structure per area Indication of financial benefits after improvement
How	 Spatial multicriteria analysis: Average % of parcel with farm buildings Average % of parcels at a distance Average number of parcels at a distance Average size of parcels at a distance
Why	To commence bottum up initiatives
When	Launched in september 2013

XXV International Federation of Surveyors Congress, Kuala Lumpur, Malaysia, 16 – 21 June 2014

kadaster

The allotment barometer - example



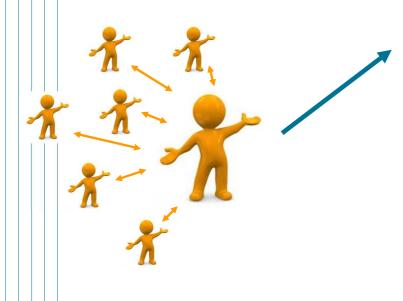


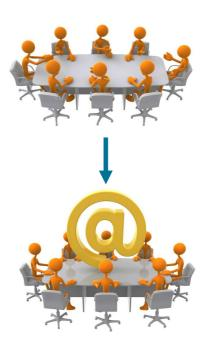
Rural land consolidation

Analogue form Opmerisinaen betreffende eigendom en gebruik betreffende en

Voluntary re-allotment

Participation on voluntary basis:





XXV International Federation of Surveyors Congress, Kuala Lumpur, Malaysia, 16-21 June 2014

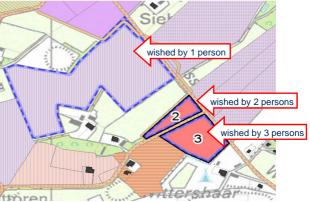
kadaster

Voluntary re-allotment



- Red: not exchangeable
- Green: exchangeable



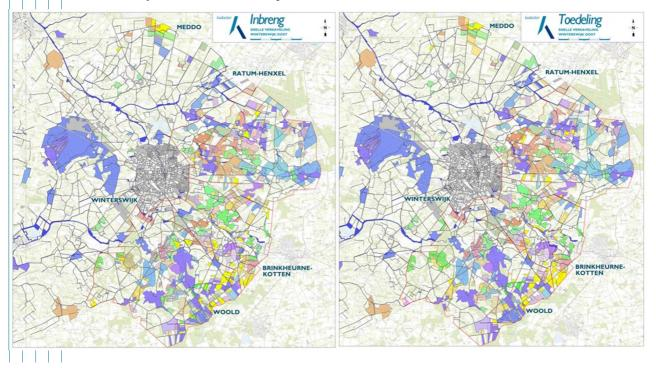


 $XXV\ International\ Federation\ of\ Surveyors\ Congress,\ Kuala\ Lumpur,\ Malaysia,\ 16-21\ June\ 2014$

Voluntary re-allotment



Example Winterswijk Oost:



Voluntary re-allotment



- Web-based portal used for preparation:
 - Registration of land lease
 - Registration of wishes regarding new allocation
- Design of reallocation plan with parties together
- Thus, combination of Internet and face to face contact

Urban land consolidation

Rationale:

"Land readjustment means putting those who want to develop in position"

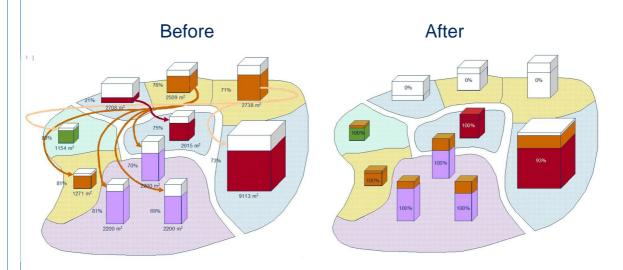
- Participation:
 - Parties develop reallocation plan based on negotiations
 - Government approves plan
- Law on urban land consolidation not yet available

XXV International Federation of Surveyors Congress, Kuala Lumpur, Malaysia, 16 – 21 June 2014

kadaster

Example urban land consolidation (1)

- Restructuring of office buildings
- Exchanging tenants and office floor space



XXV International Federation of Surveyors Congress, Kuala Lumpur, Malaysia, 16 – 21 June 2014

Example urban land consolidation (2)



Example urban land consolidation (3)

Chalet park Burgh Haamstede

Before After

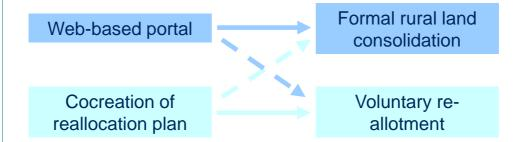




XXV International Federation of Surveyors Congress, Kuala Lumpur, Malaysia, 16 - 21 June 2014

Conclusions

- New participation modes empower citizens
- Citizens have possibility to cocreate reallocation plan
- Mix and match of participation modes between different forms of land consolidation



XXV International Federation of Surveyors Congress, Kuala Lumpur, Malaysia, 16 – 21 June 2014