


### FIG Congress 2014

Engaging the Challenges, Enhancing the Relevance (TS04B Paper No 7197)

#### Mitigation of the Impacts of Climate Change

A Surveyor's Role

(By Francis Tham, L.S, MIS)





### Climate Change is Real

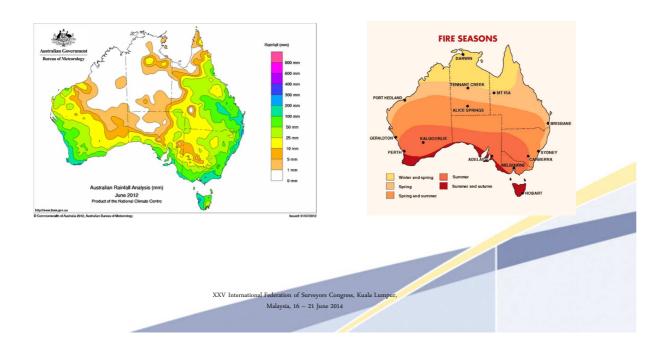
- Excess carbon in Earth's atmosphere burning of fossil fuels for energy
  + increased animal farming. High levels of greenhouse gases, leading to temperature rise.
- Australia's environment and economy particularly vulnerable.





# Major Impacts

Less rainfall, warmer temperature & Extended fire seasons







### Role of Surveyors to Mitigate Impacts


- Support reduction of CO<sub>2</sub> into atmosphere,
- Subdivision design Guide planning process and direction of housing developments away from high bushfire risk areas,
- Use technology to prevent bushfires do not occur through man-made structures.





### Common Cause of Bushfires

- Natural causes e.g. Lighting strikes
- Arson
- Clashing of Overhead Electricity Conductors
- Carelessness cigarette butts, use of machineries on fire ban days etc.
- <u>http://www.youtube.com/watch?</u>
  <u>v=tvN 1 CqmvIY4</u>

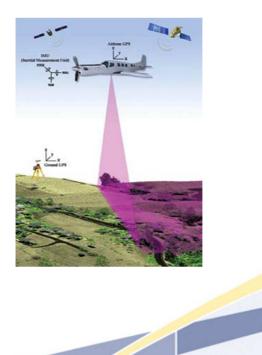




### LIDAR (Light Detection And Ranging)

- Airborne, Terrestrial or Mobile Laser Scanning
- Large Scale, Broad Acre & Corridor Projects
- Low Cost per square km
- Absolute Accuracy : +/- 20mm to

+/- 100mm







# Vehicle Mounted TLS

ia, 16 – 21 June 2014

With Camera & GNSS





Sample Projects Identification of Non-conforming Spans

Circuit-to-circuit






Sample Project Identification of Non-conforming Spans Conductor-Vegetation



XXV International Federation of Surveyors Congr Malaysia, 16 – 21 June 2014




#### Network Identification & Measurement





# Laser Scanned Transmission Line









#### Laser Scanned 3D Model

Tower Fine Scan









# Single Wire Earth Return (SWER)

### Conductors

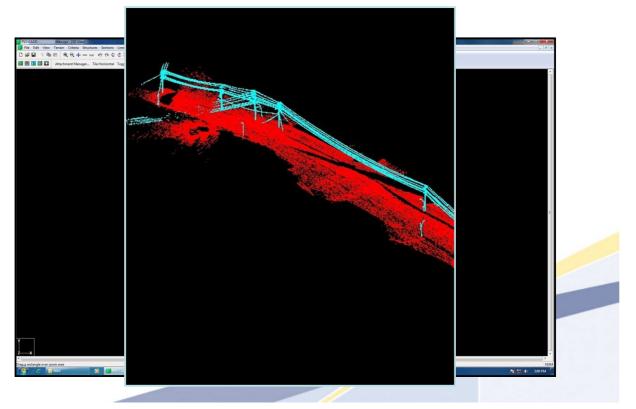








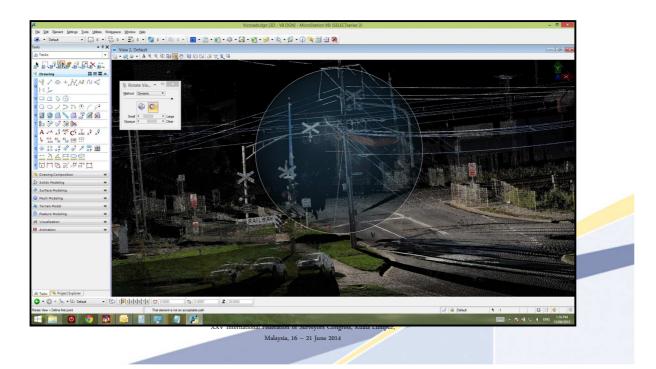
### TLS Data PLS-CADD





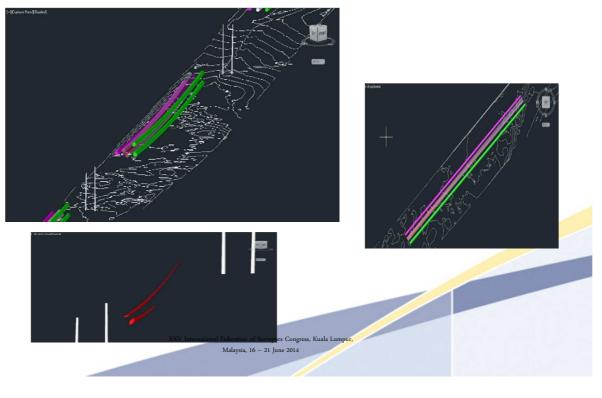
TLS Data

MicroStation



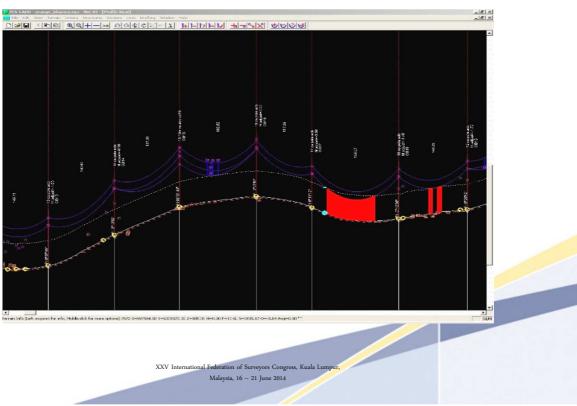


# Vectorisation & Encroachment Analysis Automation





### Identifying Non-conforming Spans





### Data Management & Future

# Strategy

