



The Panoramic VR Integration of Web-based GIS Residential Property Marketing Information System (WGPMIS)

Siti Aekbal SALLEH, Wan Mohd Naim WAN MOHD &

Eran Sadek Said MD SADEK

UiTM Shah Alam

Malaysia

email: aekbal@salam.uitm.edu.my

Commission No. 9















Contents



- Why?
- Pilot WGPMIS & its limitation
- The improvements
 - Web-based platform
 - Geoprocessing & network functions
 - Photographic panoramic display functions
- Conclusion
- Acknowledgement



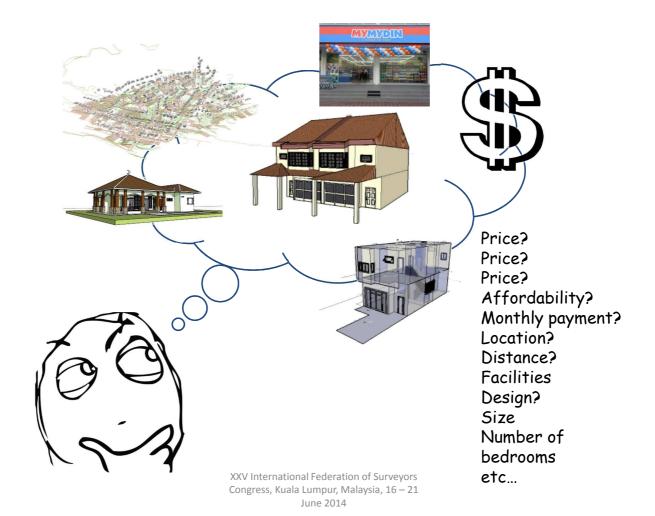
















Benefit of GIS for land & property management

Tangible: ability to visualise relationships between property and the surrounding geography

T

Intangible: data audit and cleaning

(Wyatt & Ralphs, 2003)

+

Web & 3D visualisation + Panoramic VR

=

POWERFUL MARKETING TOOLS















In reality...



- Housing buying and selecting site visiting and verbal communication
- Some of the property developers and estate agents have advertise their property on the web for selling and renting purposes

BUT!

 consumer still have to go to the site in order to get the real situation on the ground and the physical state of the property







XXV International Federation of Surveyor
Congress, Kuala Lumpur, Malaysia, 16 – 2
UNI
TER
June 2014









In reality...



- Making decision
 - identifying locations and the residential features
 - time consuming process
 - consumers delay
- Graphic map
- Limitations
 - Lack of interior looks
 - No details location & terrain information
 - Visit the potential site is often require





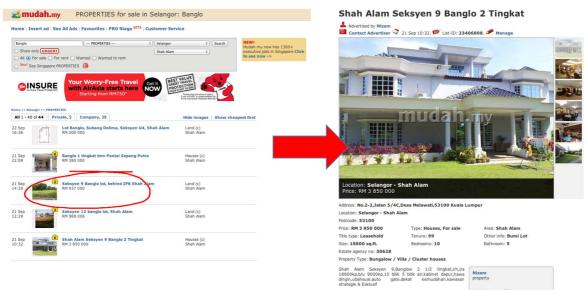






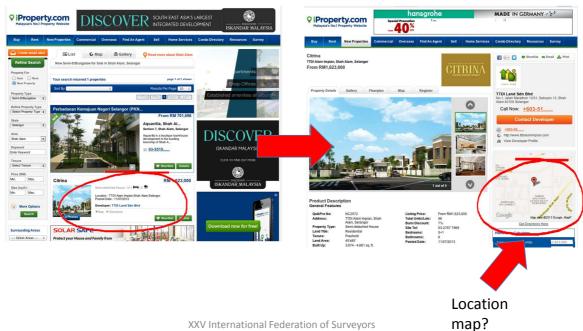


Current development in property marketing system: Malaysian scenario

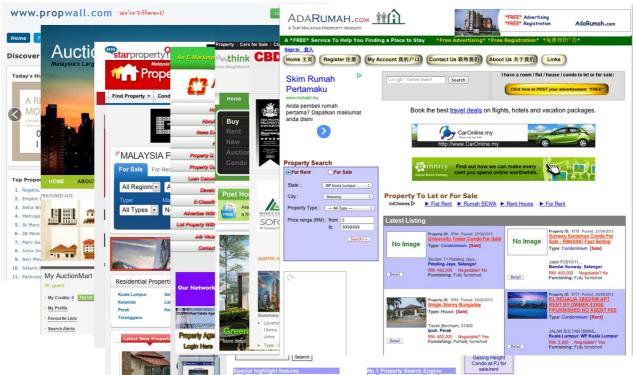


XXV International Federation of Surveyors Congress, Kuala Lumpur, Malaysia, 16 – 21 June 2014

iProperty.com



...and many more...



XXV International Federation of Surveyors Congress, Kuala Lumpur, Malaysia, 16 – 21 June 2014

What we have developed before...

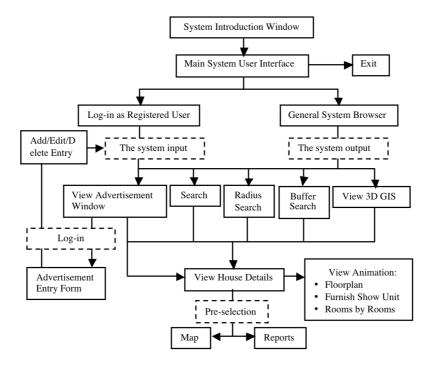


June 2014



The pilot WGPMIS











XXV International Federation of Surveyors
Congress, Kuala Lumpur, Malaysia, 16 – 2











Levels of User

The User Interface Functions	Guest	Registered Users	Admin User
Buffer Search	~	~	\ \
Radius Search	~	~	\ \
3D GIS View	~	~	\ \
Search Advertisement	~	~	\ \
View Advertisement	~	~	\ \
Edit Property	*	~	\ \
Manage property	*	*	~















System Functions



GENERAL FUNCTIONS	DESCRIPTION	
Query Search	Search function by query form according to attributes	
Buffer Search	Query intended to visualize surrounding area of the selected features within the specify buffer parameter.	
Radius Search	Query intended to visualize surrounding area of the selected point of interest within specify radius parameter.	
3D GIS View	Viewing housing area in Perspectives View	
View Advertisement	View property advertisement	
REGISTERED FUNCTIONS	DESCRIPTION	
Query Search	Search function by query form according to attributes	
Buffer Search	Query intended to visualize surrounding area of the selected features within the specify buffer parameter.	
Radius Search	Query intended to visualize surrounding area of the selected point of interest within specify radius parameter.	
3D GIS View	Viewing housing area in Perspectives View.	
View Advertisement	View property advertisement.	
Edit Property	Owner/agents can advertise their property and edit or remove their advertisement also edit/update/change their property information.	
Manage Property	Exclusively for the system Administrator	





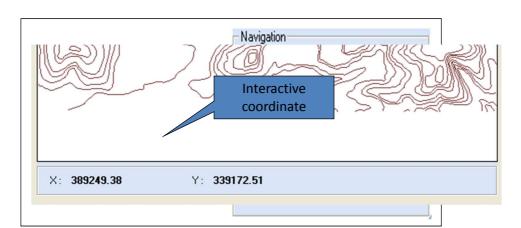


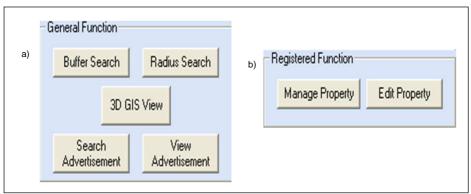
XXV International Federation of Surveyor Congress, Kuala Lumpur, Malaysia, 16 – 2

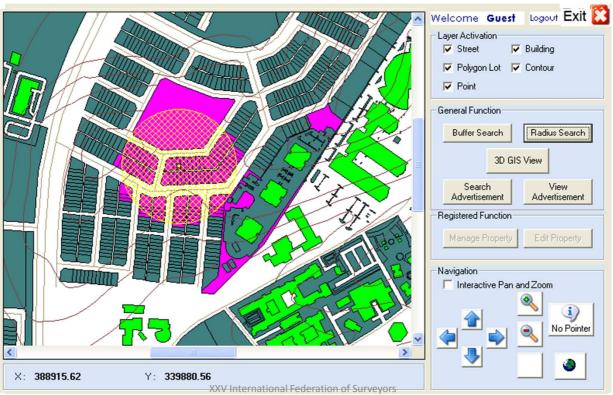




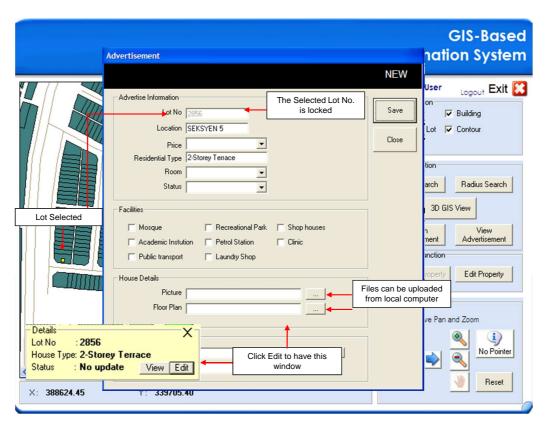


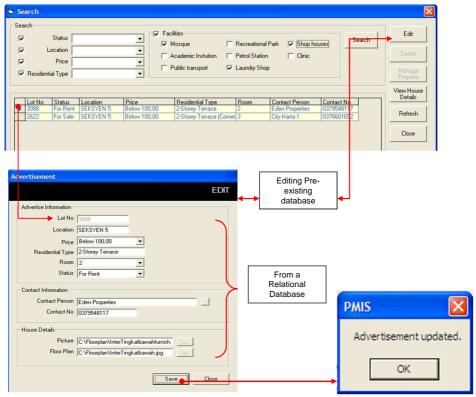




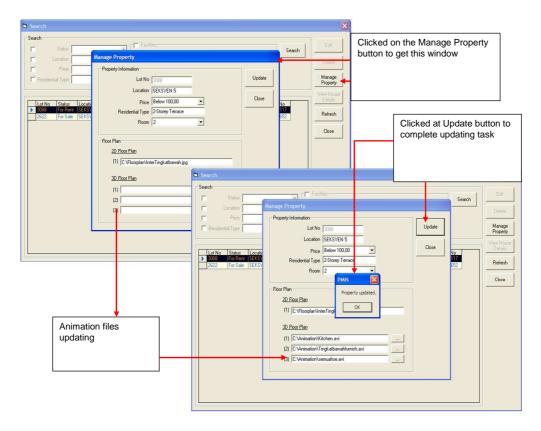


Congress, Kuala Lumpur, Malaysia, 16 – 21 June 2014





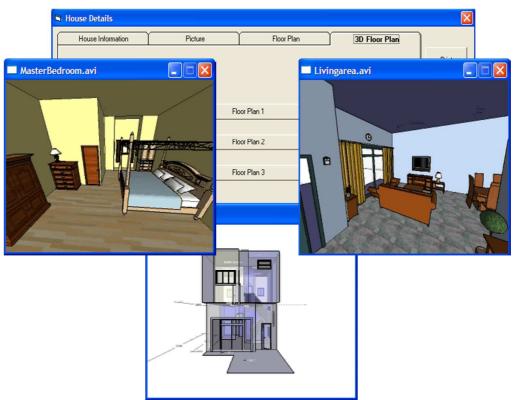
XXV International Federation of Surveyors Congress, Kuala Lumpur, Malaysia, 16 – 21 June 2014



XXV International Federation of Surveyors Congress, Kuala Lumpur, Malaysia, 16 – 21 June 2014














XXV International Federation of Surveyor Congress, Kuala Lumpur, Malaysia, 16 – 2 June 2014











XXV International Federation of Surveyors Congress, Kuala Lumpur, Malaysia, 16 – 21 June 2014





The limitations: numero uno



- Not actually a web-based platform
- Based on VB programming language
- Very dull, static, back dated & not interesting interface

```
Private Sub btnLogin_Click()
If (txtUserName.Text = "Admin" And txtUserPass.Text =
"password") Then
  lLogin = True
 lAdmin = True
 sUsername = "Admin"
 Unload Me
Elself (txtUserName.Text = "user" And txtUserPass.Text = "user")
 lLogin = True
 IUser = True
 sUsername = "User
 Unload Me
Elself (txtUserName.Text = "" And txtUserPass.Text = "") Then
 lLogin = True
 IGuest = True
  sUsername = "Guest"
  Unload Me
```









XXV International Federation of Surveyor Congress, Kuala Lumpur, Malaysia, 16 – 2 June 2014









The limitations: numero duo



- Geoprocessing capabilities: no geometric network available on radius & buffer query
- Search have to be on the range of network distance & accessibility through road



















The limitations: numero tres

- Pre-recorded 3D visualisation object/scene linked from property attribute table
- Static & not interactive













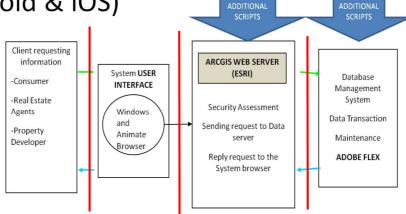






The improvements: numero un

- ArcGIS Server as a new platform
- Coupled with highly interactive Flex viewer
- Viewed in desktop, web-based & even mobile (Android & iOS)









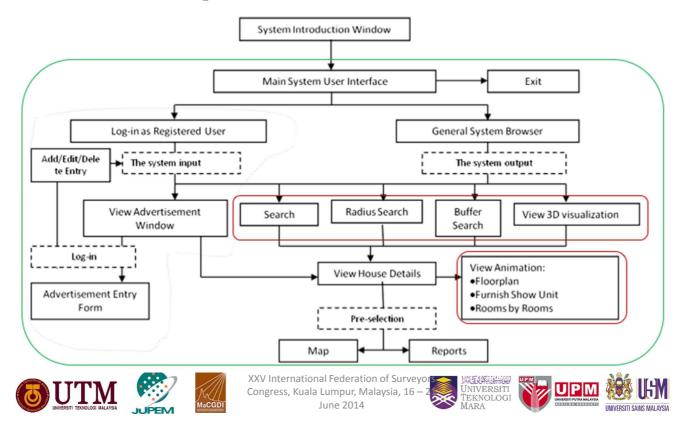






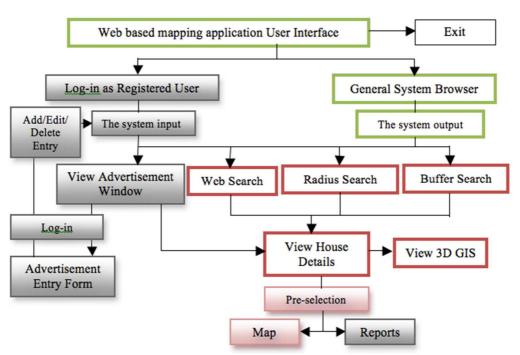


The improvements: numero un





The improvements: numero un









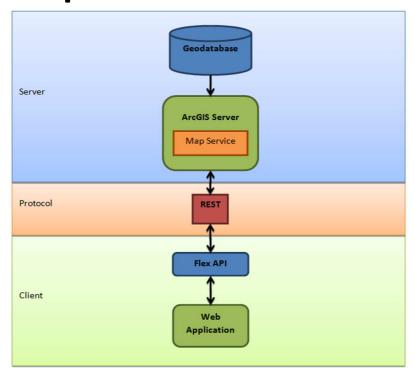






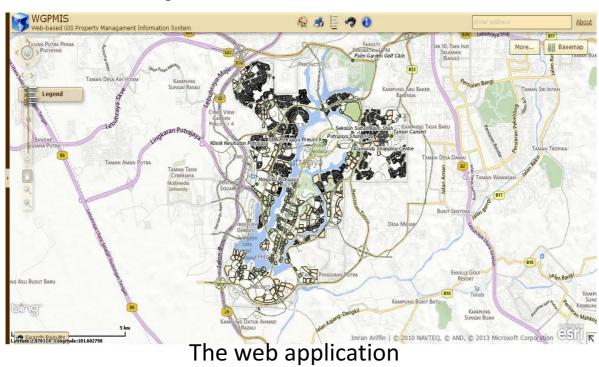


The improvements: numero un



XXV International Federation of Surveyors Congress, Kuala Lumpur, Malaysia, 16 – 21 June 2014

The improvements: numero un



XXV International Federation of Surveyors Congress, Kuala Lumpur, Malaysia, 16 – 21 June 2014

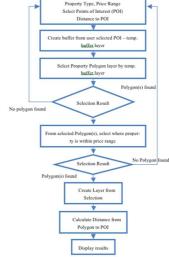
The improvements: numero deux

- Enhanced geoprocessing engine & geometric network functions using ArcGIS server tools
- Improving
 - Street network data
 - POI data
 - Property data

 - Create a Buffer layer of the POI based on the user specified Distance
 Intersect buffer layer with the property polygon layer

 - Select from the selected property polygon, with the query staten ing the user's input variables (Property Type and Price Range)
 - 5. Create layer from the new selection
 - 6. Calculate the route distance from the property to the user selected POI using network analysis
 - 7. If more than one property is found, iterate the process in no. 6
 - 8. Display results











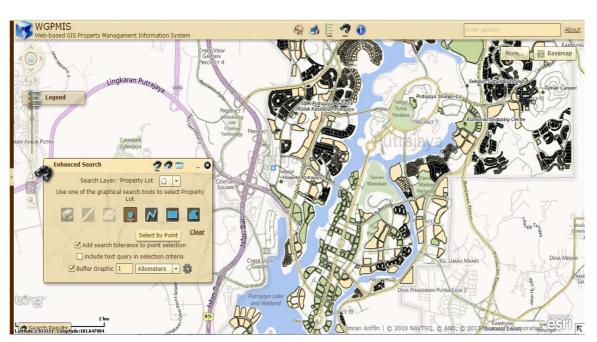
XXV International Federation of Surveyor Congress, Kuala Lumpur, Malaysia, 16 – 2







The improvements: numero deux



Enhanced Search interface

The improvements: numero deux



Attribute-based search

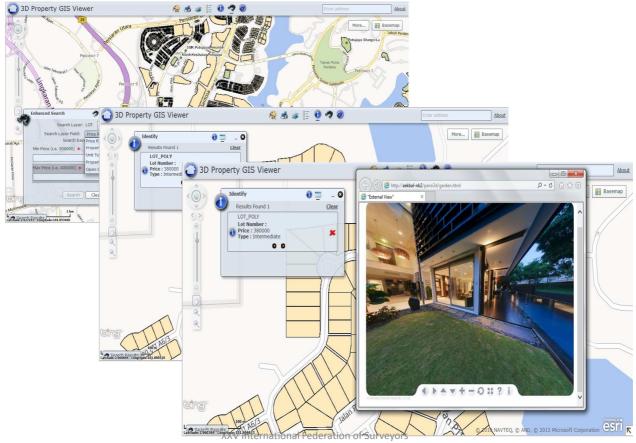
XXV International Federation of Surveyors Congress, Kuala Lumpur, Malaysia, 16 – 21 June 2014

The improvements: numero trois

- Photographic panoramic display to replace heavy 3D visualisation format
- Increase speed & reduce complex processing time



xxvSWFatfile opens in a new window



Congress, Kuala Lumpur, Malaysia, 16 – 21 June 2014

More improvement



More improvement



Congress, Kuala Lumpur, Malaysia, 16 – 21 June 2014



Conclusion



- Highlight the main improvements of the conceptual design
- Three limitations of the pilot system:
 - Platforms
 - Geoprocessing & network functions capababilities
 - Complexity of 3D LOD (3D texture, façade etc.)
- Solutions
 - ArcGIS Server & Flex
 - Panoramic VR















Conclusion



- It can be embedded to the existing portal or link to it
- Powerful marketing tools for both seller & buyer
- Panaromic VR can be capture using mobile phone and uploaded to the system
- Simplicity & functionality
- To migrate into mobile platform (Android & iOS)







XXV International Federation of Surveyor Congress, Kuala Lumpur, Malaysia, 16 – 2 Ui











Acknowledgment

- Financial assistance from Malaysian Land Surveyors Board (LJT)
- Centre of Geospatial Technology (CGT),
 Universiti Teknologi MARA (UiTM)

















Thank you for your attention!

Centre of Studies for Surveying Science and Geomatics, Faculty of Architecture Planning & Surveying, Universiti Teknologi MARA, Shah Alam, Selangor MALAYSIA

email: eran@uitm.edu.my







XXV International Federation of Surveyors
Congress, Kuala Lumpur, Malaysia, 16 – 2
UNIVERSITI
TEKNOLOGI
MARA



