




# LEGAL ASPECT OF PARTICIPATORY MAPPING

on Formalising Right of Indigenous Community to Land in Indonesia

Rizqi ABDULHARIS , Andri HERNANDI, Asep Yusup SAPTARI and Alfita Puspa HANDAYANI INDONESIA



## **INTRODUCTION (2)**




XXV International Federation of Surveyors Congress, Kuala Lumpur, Malaysia, 16 – 21 June 2014



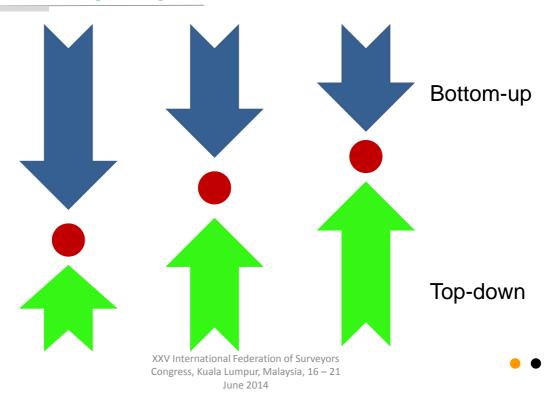


SURVEYING & CADASTRE RESEARCH DIVISION FACULTY OF EARTH SCIENCES AND TECHNOLOGY INSTITUT TEKNOLOGI BANDUNG

### **EXISTING EFFORT**



#### **PARTICIPATORY**







SURVEYING & CADASTRE RESEARCH DIVISION FACULTY OF EARTH SCIENCES AND TECHNOLOGY INSTITUT TEKNOLOGI BANDUNG

## Protection of INDIGENOUS COMMUNITY

- Conversion of rights based on Agrarian Principle Act of 1960
- Indigenous community forest based on Forestry Act of 1999 and its judicial review
- Regional (2004) and Village (2014) Governance

## Regulated **PARTICIPATORY**

- Article 11 of Geospatial Information Act: individual, group of people or corporate can participate in surveying and mapping activities
- Article 18.1 of Governmental Decree on Land Registration: adjudication
- Article 54 (competence qualification) and Article 56 (requirements for corporate) of Geospatial Information Act
- Minister decree on working competence standard

XXV International Federation of Surveyors Congress, Kuala Lumpur, Malaysia, 16 – 21 June 2014





SURVEYING & CADASTRE RESEARCH DIVISION FACULTY OF EARTH SCIENCES AND TECHNOLOGY INSTITUT TEKNOLOGI BANDUNG

### Put IN MIND

- Most indigenous people lack of surveying skill
- Formal boundary means legal boundary → adjudication
- Article 21 of Geospatial Information Act: legal boundary shall be created based on documents expressing clear boundary definition set up by public institution in-charge

### Standard Operating PROCEDURES

#### **Policy Making**

- Establish working group comprises of government institutions, indigenous community and NGOs
- The working group identify boundary based on sociocultural and physical characteristic by adopting adjudication principle
- Boundary is legalised by means of regional government regulation, which includes spatial and textual description of area that should be developed based on SOP in Participatory Mapping

XXV International Federation of Surveyors Congress, Kuala Lumpur, Malaysia, 16 – 21 June 2014





### Standard Operating **PROCEDURES**

#### Participatory Mapping

- The working group collaborate with experts on surveying and mapping to map the boundary
- The working group creates boundary map
- The map should be evaluated by BIG

#### **CONCLUSION**

#### SOPs can't be immediately applied

- Coordination among the proposed members of working group should be initiated
- Standards on participatory mapping should be developed

XXV International Federation of Surveyors Congress, Kuala Lumpur, Malaysia, 16 – 21 June 2014





# LEGAL ASPECT OF PARTICIPATORY MAPPING

on Formalising Right of Indigenous Community to

Land in Indonesia

Rizqi ABDULHARIS , Andri HERNANDI, Asep Yusup SAPTARI and Alfita Puspa HANDAYANI INDONESIA