

NZIS The Professional Body for a Bigger Future



A new Era for the Profession

- New Govt Dept
- Surveyor-General not the boss
- Re-regulation of the Profession
- Voluntary Membership
- Digital Cadastre





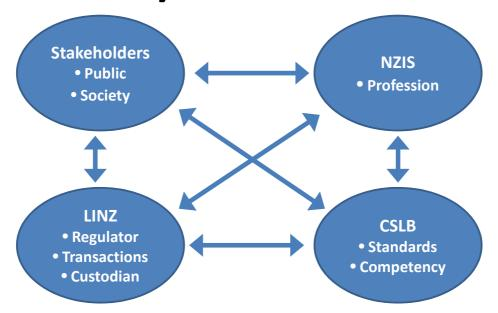
Cadastral Survey Act 2002

Public Act 2002 No 12 Date of assent 16 May 2002





New Industry Model






XV International Federation of Surveyors ongress, Kuala Lumpur, Malaysia, 16 – 21



In the vacuum...











Change was necessary...

- Membership stagnant
- National Office limited resource
- Invisible
 - Public what do we do
 - Govt no consultation
 - Industry commodity



Change was necessary...







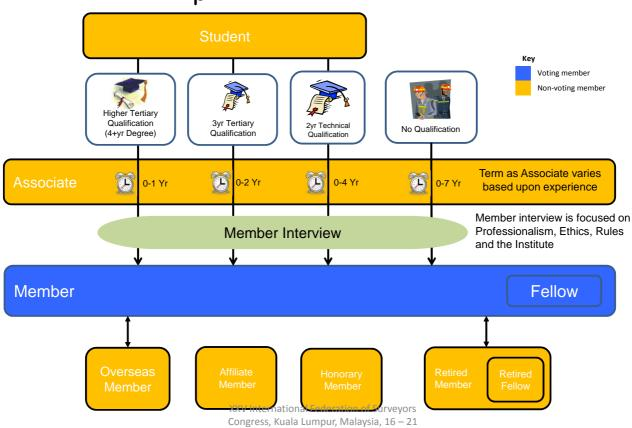


What have we done...

- Full constitutional change
 - New membership structure
 - Inclusive
 - Pathways
 - Transparent



Membership Model



June 2014

What have we done...

- 6 Professional Streams
 - Communities of interest
 - Alignment with international bodies (Commissions)
- Young Professionals
- Women in Spatial

- Spatial
- Cadastral
- Hydrographic
- Engineering Surveying
- Positioning and Measurement
- Land Development and Urban Design



What have we done...

- Strengthened our capability
 - Now Governance Structure
 - Elected Representative Council
 - Board with Member and Independent Directors
 - Employed
 - Chief Executive
 - Communications Manager
 - Knowledge Manager





What have we done...

- Delivering Benefits
 - New Continued Professional Development Programme
 - Webinars
 - Seminars
 - Begun
 - Relationships with Allied Professional Bodies
 - Shared resources



Results...

- Early days
 - SSSI NZ have chosen to dissolve and join NZIS
 - Recognition with Govt
 - Long term commercial relationships
 - Financial Robustness
- A different future?

