# The Blue Economy: Addressing the Triple Bottom Line in the Coastal Zone

Dr Diane Dumashie, FRICS, CEDR, APM



## **Context**



Sustainability versus Resilience?
Achieving a balance

#### Africa:

- Demand for Commodities, Resources, Population
- Leads to Impact on the coastal zones

#### Outline:

- 1. Introduction
- 2. Why
- 3. What is ICM
- 4. Where Africa overview
- 5. How Capacity Development

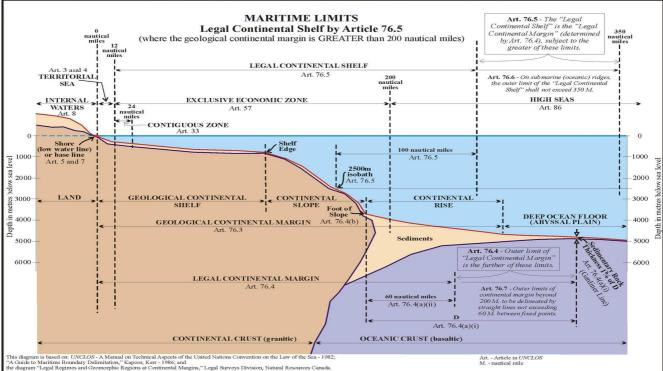
XXV International Federation of Surveyors Congress, Kuala Lumpur, Malaysia, 16–21 June 2014

#### 1. Integrated Coastal Management

- Sustainability = Maintaining the same
- Resilience = Recognition of change, adaptability
  - Maintains relationship between space and time
  - The amount of change that a system can undergo while maintaining the same controls on structure and function
- Resilience can be measured by the time the resource administration system takes to return to pre-disaster status e.g. hurricanes, flooding, etc

XXV International Federation of Surveyors Congress, Kuala Lumpur, Malaysia, 16 – 21 June 2014

## Coastal Zone – Where? MARITIME LIMITS Legal Continental Shelf by Article 76.5



#### The nature of the land/sea interface is dynamic.

## Interrelated disciplines

- Coastal Area Management
- Coastal Land Administration
- Marine Planning & Marine Cadaster







## 2. Why?

Why is the Coastal Zone so important?

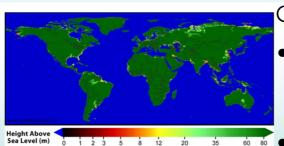
- Highly vulnerable due to:
  - Dynamic change (climate, population....)
    - Multipurpose uses (land/sea interface)
      - Tourism
      - Ecology / biodiversity
      - Traditional occupation/livelihoods
      - Land and hydrographic rights and restrictions
- The result is most often an imbalance and leads to conflict

## **Demographics & Coasts**

- Society across the world is moving towards the coast
- The Coastal Zone is dynamic, change is a constant
- Development without exclusion of anyone group or use
  - We need to ensure social justice both extreme poor and very rich occupy the coastal zone
  - We need to find an equitable balance between conflicting priorities
  - It's a real issue in many parts of the world....

XXV International Federation of Surveyors Congress, Kuala Lumpur, Malaysia, 16 – 21 June 2014

## Climate change....



#### Cities are

- Major contributors to <u>global</u> <u>warming</u>: 70% of human induced green house gases
- Very high <u>vulnerability</u> to climate change related disasters: 40% of the worlds population within 100km of coasts
- Challenged with serious <u>waste</u> management and <u>sanitation</u> (urban slums)



## 3. What - Coastal Management



#### It is about:

- Space
- People
- Places
- And, Change

#### Consequently

- 'How' we organise ourselves in society,
- the institutional frameworks use to settle on land and resources
- The link to Land rights and resource management cannot be ignored in the coastal zone.

XXV International Federation of Surveyors Congress, Kuala Lumpur, Malaysia, 16 – 21 June 2014

## Coastal Management - The Blue Economy

- A balance between geography of resources and economics
- Definition of Land tenure-
  - It is about the man-man-land relationship (Bohannen)
  - It is concerned with individual, collective and societal interest in land and its resources
  - It is about the relationship among individuals and their relationships between them
- Applied to Coastal Zones, Simplistically three broad areas associated with activities in:
  - Land, Coasts and Marine +HWM, +LWM, -LWM to EEZ

#### A lot to Ask?

ICM is a process by which multiple use of coastal and marine environment us managed so that a wide range if needs are catered using the triple bottom line

#### Needs to:

- Integrate...sectors: spatial, across government, science and management
- Identify with People...Symbiotic and their Livelihoods
- Initiate... originate responsive to specifics, in own world: environment, development and institutional structures
- But.....

XXV International Federation of Surveyors Congress, Kuala Lumpur, Malaysia, 16 – 21 June 2014

## Strategic Reality

- But often CM programmes become a single/ dual issue, resource driven
- To aspire truly to promote, achieve and gain acceptability from host communities, include their livelihood needs
- The CM process need help to move it away from being just a concept
- To deliver a holistic and social justice agenda it is suggested land administration will provide a 'road map'

## 4. World Bank Review



- Africa; Environmentally Sustainability Development Division
- Aimed to present a rationale for ICM and consider a framework for future sustainable investment
- Recognising the capacity of natural systems is being exceeded by human activity pressures

XXV International Federation of Surveyors Congress, Kuala Lumpur, Malaysia, 16 – 21 June 2014

#### **Donor activity**

 Emerged because of Institutional constraints in African governance?

#### But

- Narrow sectoral approach in developing coastal resources, emphasising harvesting (fisheries, minerals etc) and trade (port development, shipping petro and commerce)
- Little attention to building technical and institutional capacity

#### Issues in African coastal waters



#### West Africa in priority order:

- Deteriorating water quality and sanitation in urban areas
- Pollution in coastal waters
- Coastal erosion
- Overexploitation and degradation of marine resources

#### East Africa in priority order:

- Destructive fishing methods and habitat degradations
- Eutrophication and siltation
- Marine oil pollution (tanker traffic and ballast discharge)

XXV International Federation of Surveyors Congress, Kuala Lumpur, Malaysia, 16 – 21 June 2014

#### Futures a Scenario for 2025



- Optimal view = sustainable development
- Contrast with Business as usual that leads to increased human suffering and environmental breakdown:
  - Degradation of most coral reefs of East frica and deforestation of mangrove in Africa
  - Coastal lagoon pollution
  - Coastal biological product decimated by the downstream impacts of poor land use and unregulated activity
  - Severe user conflicts and loss of options
  - Fisheries collapse
  - Tourism industries decline

## Toward an African ICM Action plan

- Framework to guide toward a multiple use, systems orientated mode of management
- Immediately consider investment that address the dramatic demographic trends that drive costal urban population growth.

#### Action steps:

- Supporting National environmental action plans(with GEF) in
- Ghana, Cote D'Ivore, Tanzania, Seychelles Comoros and Mauritius

#### Independent programs include

Guinea Bissau and South Africa

XXV International Federation of Surveyors Congress, Kuala Lumpur, Malaysia, 16 – 21 June 2014

## 5. Capacity we need

#### **Education**

Providing broadly based specialists
Coastal Professionals



Developing the professional areas

**Developing the profession** 

Building sound institutions and supporting "the triple bottom line" in society

## **Activity & Management**

 We have a duty of care to the citizen, to use our professional skills to benefits society as a whole.

No Activity should take place in the Coastal Zone without the footprint of a professional being involved

And should not be seen as only technical skill based

- Multi disciplinary approach, need to engage with .....
  - -Other professionals and professional bodies
    - -National and International bodies

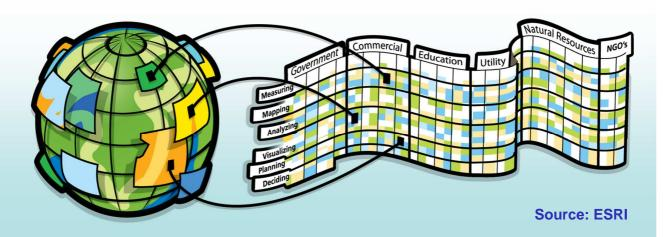
xxv Internation of Little and sales levels.

#### Measurement....

- Reliable spatial and hydrographic data is required for good, sound Spatial Planning, Land-Use Management and decision making
- Precise and persistent data collection provides reliable models for monitoring change and managing risk.
- This requires commitment to building and maintaining geodetic and hydrographic infrastructures.

## Geo-Information

...creates a strong foundation for sustainable action



However, geo-information is increasingly becoming available to everyone – for free, so the future for land professionals lies in interpretation and value-adding activities

rather than just data provision.

XXV International Federation of Surveyors Congress, Kuala Lumpur, Malaysia, 16 – 21 June 2014

## Hydrography - Provocative Thoughts.

- Arguably the next 10-20 years will be a time of massive transition for everyone, every where.
- Perhaps for Hydrographers, the big question is:
  - Will it be a period of dithering direction? - some progress here, some retreat there, or
  - Will it be a period where emboldened by a new mind set you will work towards a spectacular new future?

XXV International Federation of Surveyors Congress, Kuala Lumpur, Malaysia, 16 – 21 June 2014

Importantly It is all about people!

#### FIG Developing & Documenting Knowledge



#### **Publications from FIG**

- Costa Rica Declaration: 2008
- Developing the concept of Integrated and Pro Poor Coastal Zone Management
- Identifying the problems and issues related to CR and the Central American Region
- Looking at recommendations and ways forward

XXV International Federation of Surveyors Congress, Kuala Lumpur, Malaysia, 16–21 June 2014

