

# erritorial Monitoring for Nuclear Power Plants Using Geoinformation

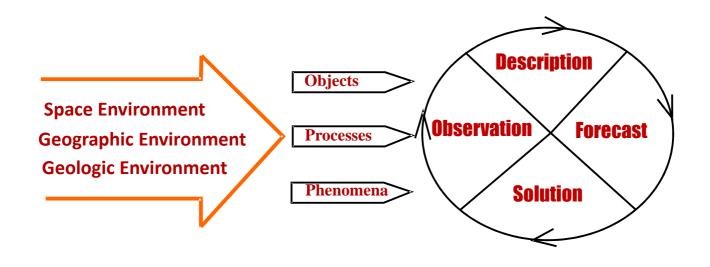


Alexander P. Karpik Vladimir A. Seredovich Alexey V. Dubrovsky

Siberian State Academy of Geodesy, Russi

### **Urgency**





# Urgency





# Urgency







### **Geo-information Solutions**









### **Geo-information Solutions**



#### ain types:

timely and dynamically changing monitoring data of spatial objects condition;

predictive spatial analytical models that describe various scenarios of crisis situations and elimination of their consequences; statistical spatial-situational models of crisis management.



# Fragment of Digital Evacuation Plan from NPP Area



combined representation of thematic symbols and digital topographic map on the territory integrated territory plan;

the fragment of a digital map limited by a 100 kilometer zone around NPP that is used as a topographic substrate. Territories of severa regions of the Russia may belong to this zone;

all thematic information without any generalization is plotted in the evacuation plan;

except the main evacuation plan of 1:100,000, the industrial zone o

NPP and the residential area near the station are shown in the form of insert maps in a larger scale.




### Introduction of Evacuation Plans at the Situation Centre





It is possible to use felt-tip pens and magnets at the tablet

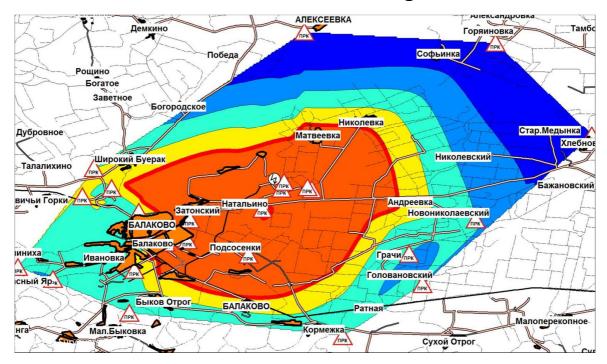




# Usage of The digital Plans of NPPs Area



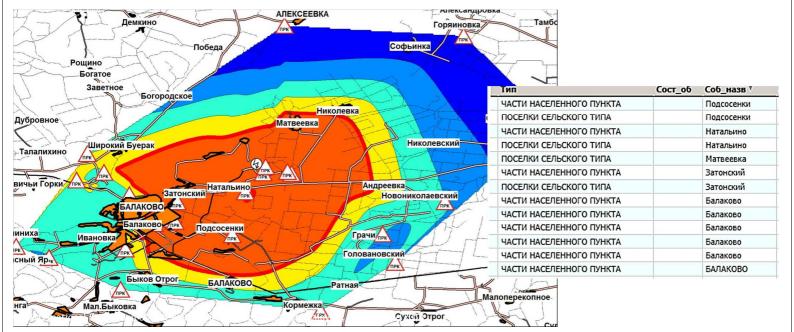
#### Interpolation of the contamination according to ASKRO sensors data



# Usage of The digital Plans of NPPs Area



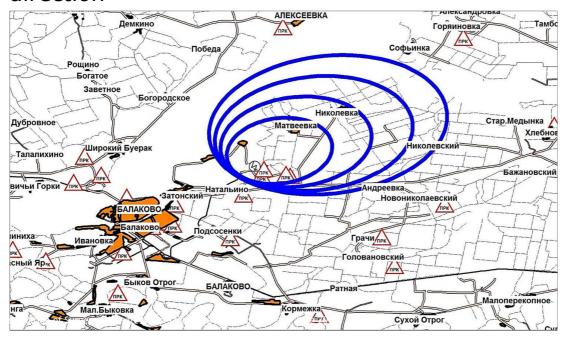
Automatic detection of a number of polluted settlements and their citizens in the constructed buffer zone



# Usage of The digital Plans of NPPs Area



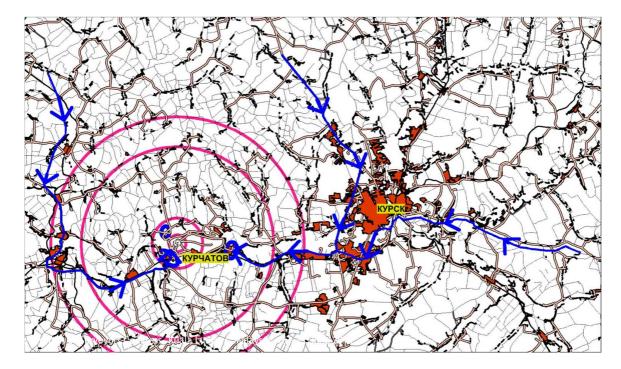
Modelling of radiation contamination depending on the wind speed and its direction



# Usage of The digital Plans of NPPs Area



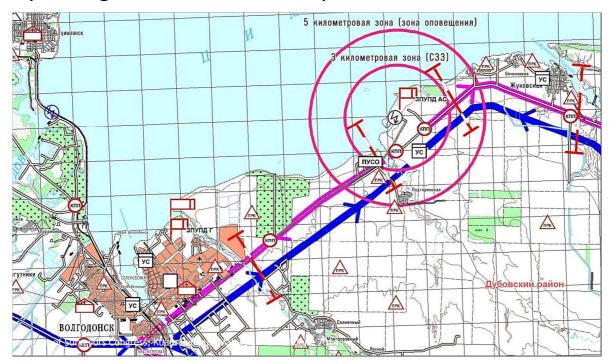
Generation of reports for evacuation echelons routes



# Usage of The digital Plans of NPPs Area



#### On-line updating of the evacuation plan



# **GIS Technologies for Territory Monitoring**



#### eculiarities of the geo-information land monitoring:

It controls the radiation situation in the area of NPP, which is part of a unified state environmental monitoring system (USEMS);

- monitoring faces some problems connected with negative factors of radiation contamination;
- borders of the monitoring zone coincide with those of emergency situation geo-environment and they change dynamically due to the degree of radiation influence of various factors;
- the life and health of people who don't only live in the region monitored, but also use food produced in this region depends on the efficiency and reliability of land monitoring data;

# GIS Technologies for Territory Monitoring



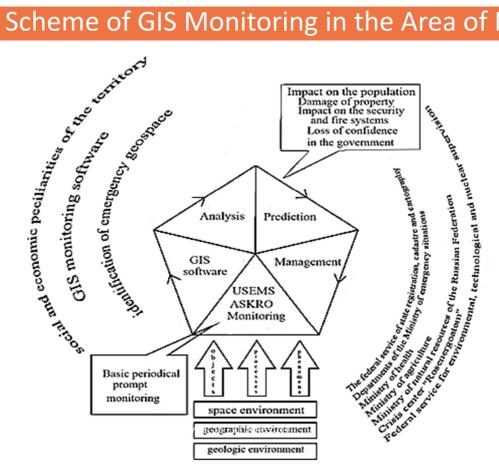
#### eculiarities of the geo-information land monitoring:

geo-information basis of land monitoring must contain systematized complex of the region (territory) data about various groups of spatial objects, processes and phenomena;

the effectiveness of the monitoring depends on the information exchange comprehensiveness between the land monitoring system and the monitoring systems controlling the condition of such environments as water, air, geological.

# General Scheme of GIS Monitoring in the Area of NPPs








Creation of the network of active base stations to organize highprecision satellite positioning system, to increase the accuracy of geodetic measurements and to control the NPP technological facilities;

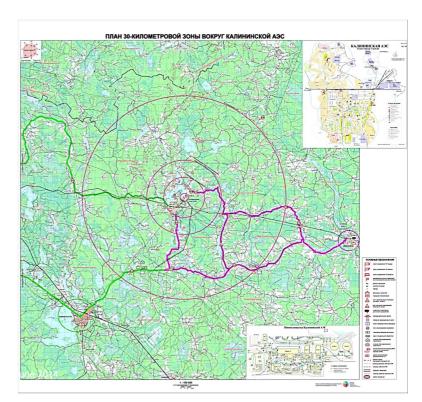




# Principles of Geo-solutions for NPPs maintenance




Creation of the unified GIS basis in the area of NPP, including large-scale digital plans of NPP industrial site and the residential area near the station (1:100 - 1:1 000); digital maps of a sanitary protection zone (1:10,000); maps of 30 digital km monitoring zone (1:100, 000); of 100 km digital maps evacuation zone (1:200,000);





Development of 3D models of technological objects and the machinery at NPPs that are digitally integrated into unified GIS based on a given territory;



# Principles of Geo-solutions for NPPs maintenance



Development of a complex monitoring system of the area near NPP, including geodetic monitoring system, hydro-meteorological observations, automated system of radiation control, the environmental control system. Information, received from various sensors, must be referenced and integrated into the unified GIS basis of a given territory;







Development of the mobile navigation software to solve the problems of emergency response, navigation, mapping the NPP territory, the increase of geodetic measurements accuracy;







# Principles of Geo-solutions for NPPs maintenance

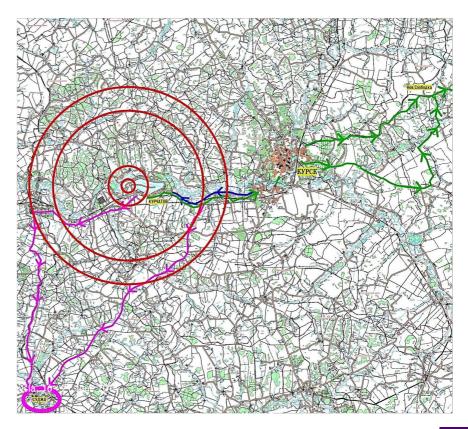


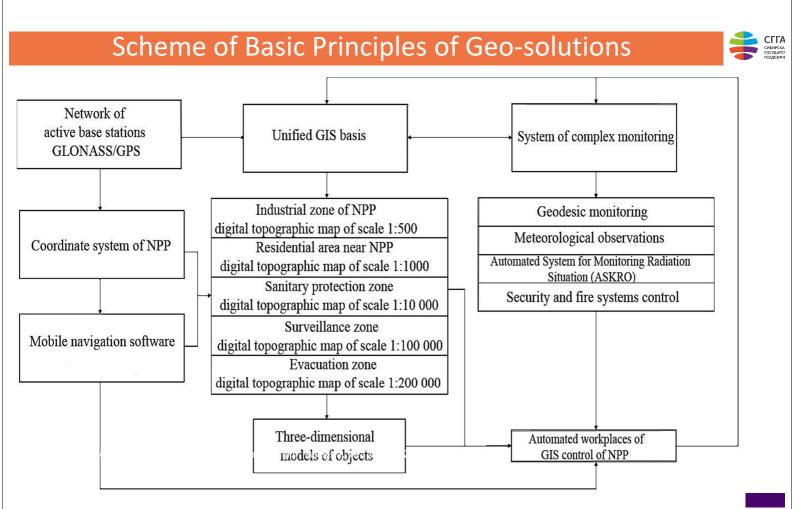
Introduction of the GIS and development of automated workstations (AW) in the departments of NPP office, situation center, Municipal Bodies administration of NPP area, Civil Defense and Emergencies divisions;





 Computer simulation modelling of probable emergencies scenarios of natural and technogenic character







# Thank you!

Siberian State Academy of Go

10, Plakhotn Novosibirsk, Russian Fed Tel: +7 (383) 34. Fax: +7 (383) 34

Email: rector@ Web site: http://www.

ryovors Congress Kuala Lumpur Malaysia 16 21 June 2014