Christehurch Earthquakes Presented at 18 2010, Feb-Jun-Dec 2011, Present

Maurice Perwick

RP Surv - NZIS

Accred Hydro Level 1

Innovation from Disaster



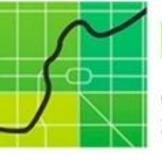
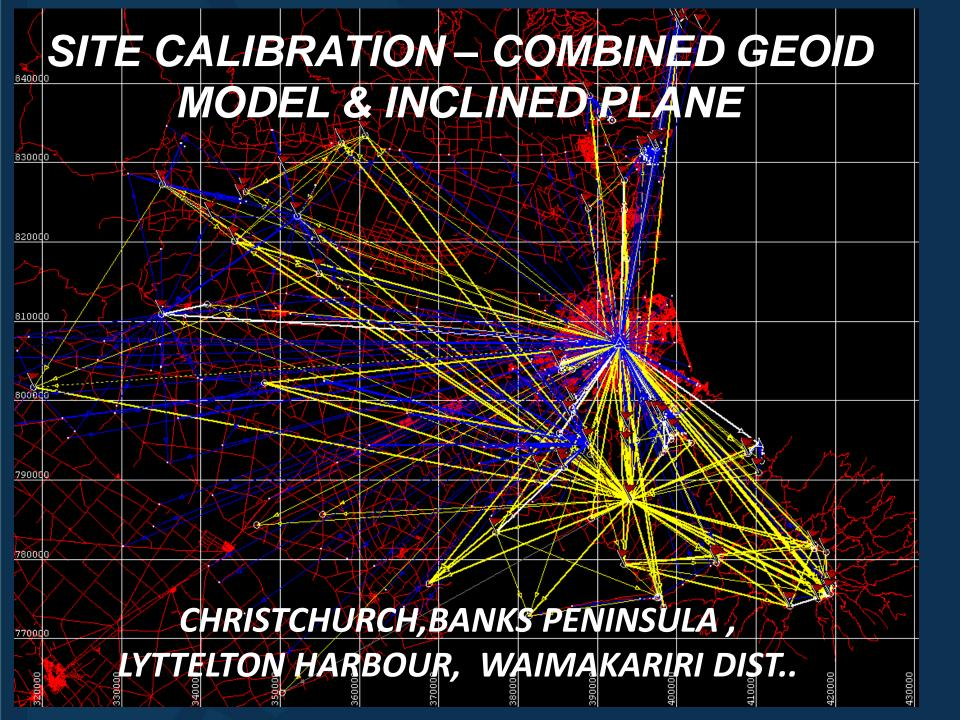


FIG Working Week 2016



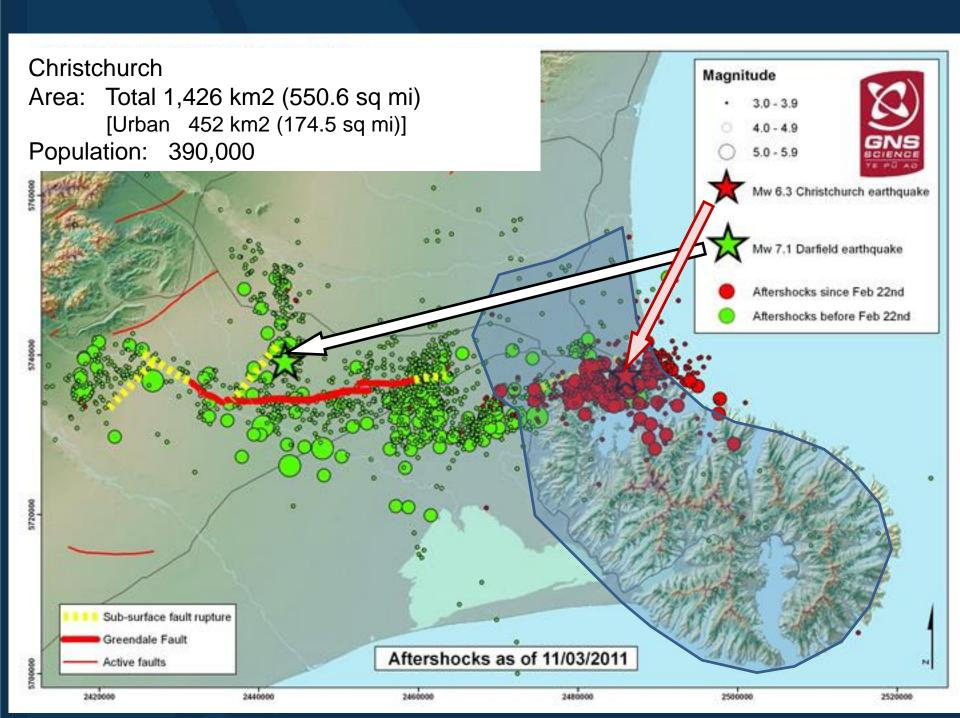




Best Survey Practise

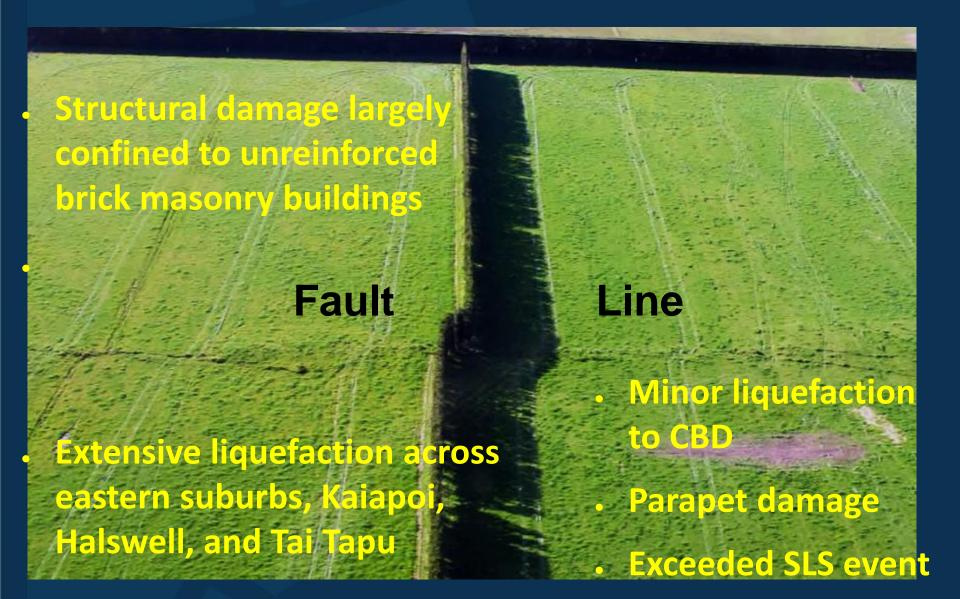
- Global Approach
- Modern Techniques & Equipment
- Use of Geoid –Spheroid Correction Models
- National Geodetic datum & CORS
- Stable and Reliable Ground Monumentation
- Archiving & Access to Data
- ■Baseline & As-Built Surveys



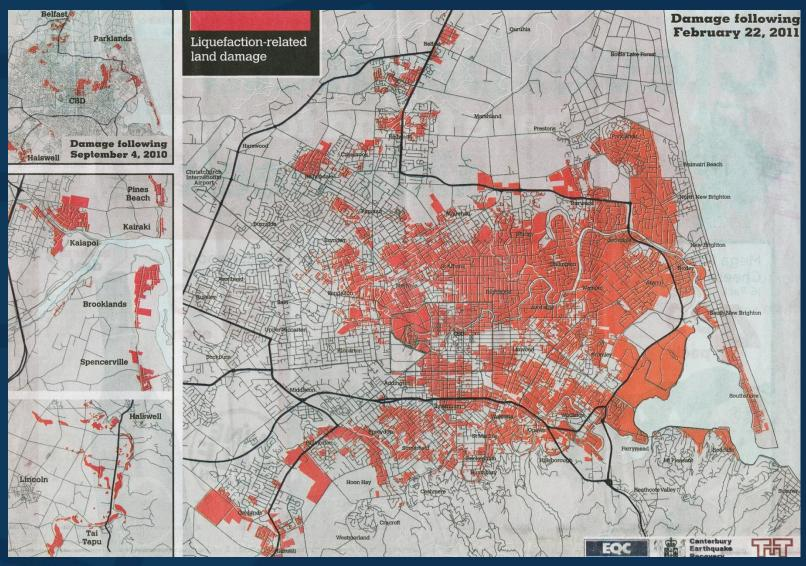


4 September 2010 Earthquake

Greendale Fault



Christchurch Earthquake - Liquefaction





Flooding & Subsidence from liquifaction everytime a big shake

Vectors - Displacements

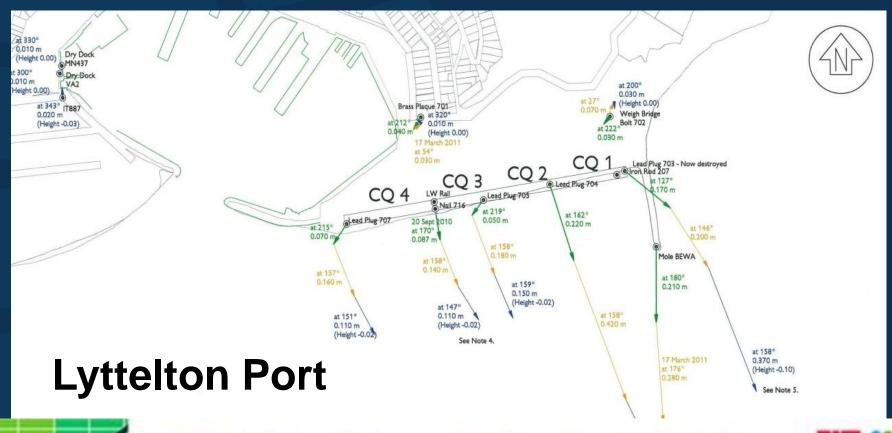




FIG Working Week 2016





Intense monitoring of Tank Farm & Wharf





FIG Working Week 2016





Tank Settlements

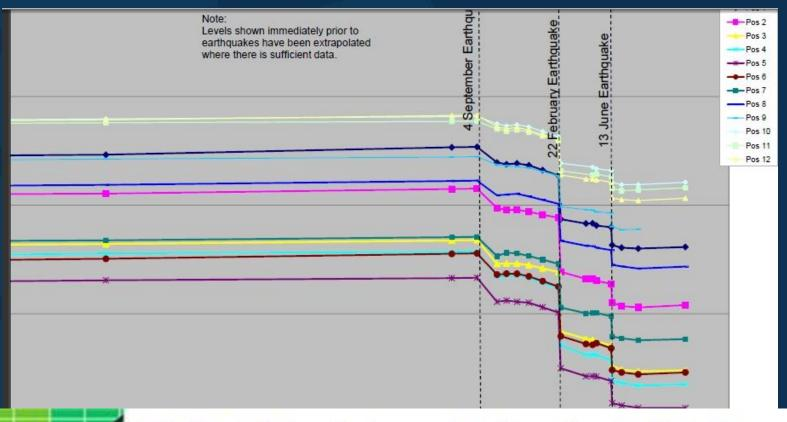


FIG Working Week 2016



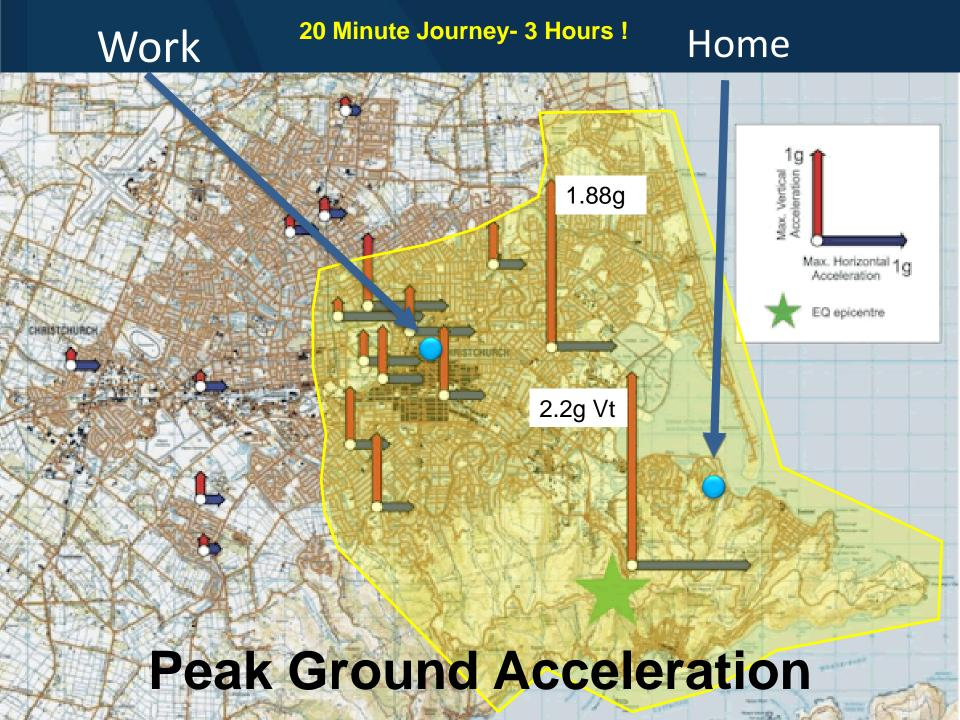


The Second One! Christchurch Earthquake

22-Feb-2011 12:51pm



Images and data sourced from: LINZ, GNS, USGS, WIKI, many Private Photo Albums, WWW public forums





My way home – impassible – huge detours!

Bridges Closed or Dislocated from Carriageway

0.3m – 1.5m Vertically

Horizontal Infrastructure





No telephone (14 days) TXT & Car Charger only

- No Power (10 days)
- ■No Fridge Freezer
- No local shops & super Market
- No rubbish Collection
- No Water (six weeks
- No Sewer (one month, spa water
- No washing (body & clothes)
- -Rain Water captured- Bolled
- Spa water body wash
- Gas BBQ & Hob
- Bottled water





Cashin Quay Breakwater

Lyttelton Port of Christchurch



Marine Embankments Failed






FIG Working Week 2016

FIG





Lateral forces from the hardstand push the decking seaward



Oil Wharf - Lyttelton

Gear Recovery – Day 3 (25/2/2011)



Burglar (level 5)

Crossed Army Cordon

Braved darkness & Quakes

■GPS, Levels, Total Stations

Data recorders, Laptops

Dismantle our CORS
Grab our Server
Pluck our Plotters







Our Office

Bob's garage (North West Christchurch)

Laptops / internet

Governance by Remote control wearysome

Field gear allocated to vehicles to limit travel (fuel rationed)
Permits sought to access city / port





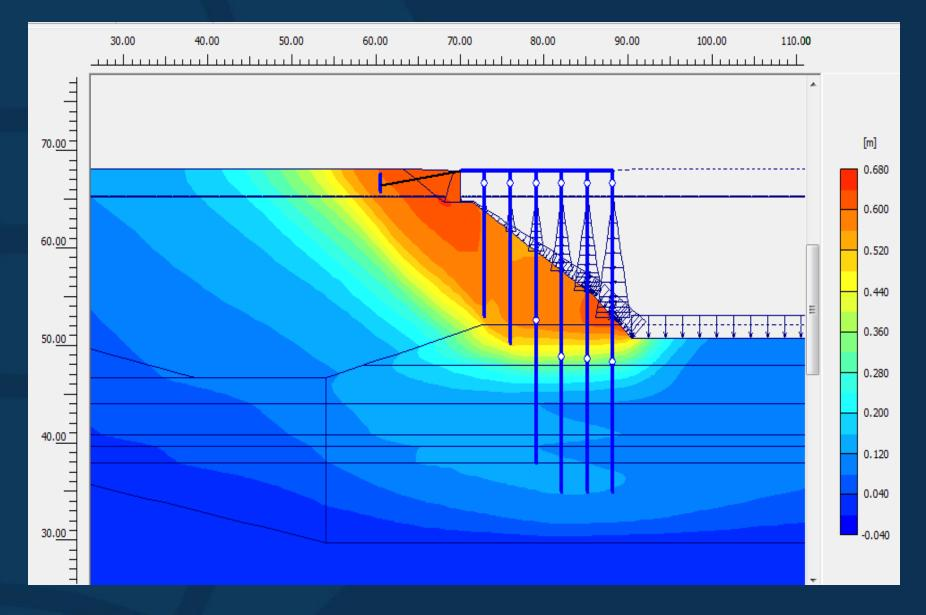
FIG Working Week 2016







Total Deformation Contours - 22 Feb 2011





Coal berth reconstruction & loading ships

Winching along berth and turning with tugs



Reconstruction Monitoring Cashin Quay



- Daylight surveys
- ■15 Minute Cycle
- ■Real-time Reporting sssi.org.au
- Crucial during Construction
- Remote & stable Reference Marks
- Hierarchy of Offset lines





No. 7 Wharf- Seismic Isolation Joint Provided RORO functionality

Sewage treatment Plant



- Liquifaction (shallowing)
- Raw Sewage into Ponds (Loss of Volume)
- Clarifiers suffered mechanical failure and uplift
- Profiles & contours showed differences



Other Tasks

Golf Resort





Ocean Outfall

- Inspections
- Side Scan
- Mapping 3D

Eliot Sinclair surveyors | engineers | planners

Redcliffs Seawall collapse





500 KHz E/S Bow mounted



FIG Working Week 2016





Acknowledgements

Fellow staff at Eliot Sinclair

Sam Cech - Surveyor & IT (Tatras Consulting Ltd)

Warren Haynes - Senior Surveyor

John Aramowicz – Geotech Engineer

Others

Neil Mclennan – Lyttelton Port of Christchurch
Local Internet sites reporting earthquake events
EQC, EQR, GNS,LINZ,T&T



Conclusion Preparedness is the Key

But Nothing can Prepare you!

Share the resources and knowledge!

Use Imagination and be Brave!

Infrastructure Dies

- Telephone-internet- communications
- ■Power Reticulation
- Water supply
- Sewage
- Stormwater drainage (flooding)
- Traffic Management (traffic Lights)
- Roading Network essential services
- ■Bureaucracy goes crazy !! Permits !!!



FIG Working Week 2016









FIG Working Week 2016







Dangerous goods route to port blocked for foreseeable future



Masonary cladding, Tile roof, unsupported ground slopes


Munted!




Rescuers really did risk their lives with ongoing shocks at PGG




Pick up sticks!
Will it fall down?







Walking home thru the rubble!



CDB
Destroyed!



Suburban perils






Dust & liquifaction

Buildings & facards collapsed





Transport routes severely affected



Eastern suburbs are flooded after Christchurch, New Zealand, was hit by a 6.3 magnitude earthquake.



Eliot Sinclair surveyors | engineers | planners