



THE CADASTRAL SYSTEM MANAGEMENT: THE

ITALIAN CHALLENGE

Franco MAGGIO, Alessandro DALMASSO, Daniele BRANCATO, Cromwell MANALOTO, Luca DAL BUONO, Gianrico BALDINI.



FIG Working Week 2016

CHRISTCHURCH, NEW ZEALAND 2-6 MAY 2016

Recovery

from disaster

Organised by





Platinum Partners









CHRISTCHURCH, NEW ZEALAND 2-6 MAY 2016

Recovery

Italy before 1861 unity



from disaster

















CHRISTCHURCH, NEW ZEALAND 2-6 MAY 2016

Recovery

from disaster Pre Unity Pre Unity Pre Unity Pre Unity Cadastre Cadastre Cadastre Cadastre 1886 Unified Italian Cadastre **New Land Cadastre Building Cadastre** 1939 **New Building Cadastre TODAY TODAY New Land Cadastre New Building Cadastre**













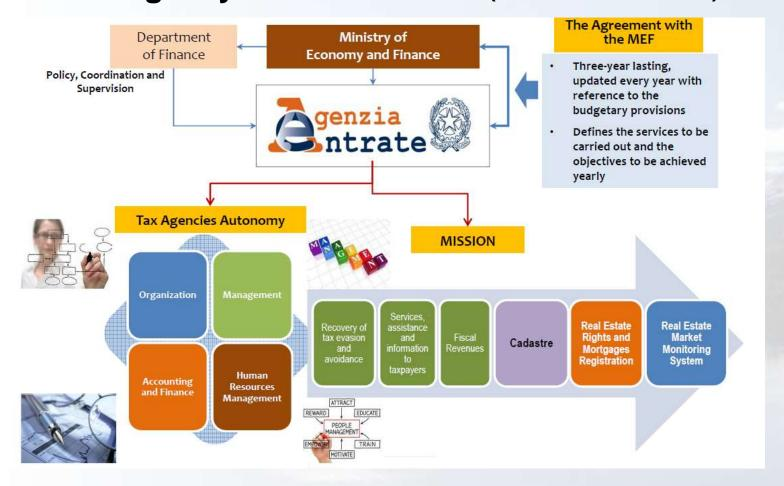




CHRISTCHURCH, NEW ZEALAND 2-6 MAY 2016

Recovery

Revenue Agency - From 1st Dec. 2012 (Decree no. 95/2012) from disaster




















CHRISTCHURCH, NEW ZEALAND 2-6 MAY 2016

Recovery

from disaster

REAL ESTATE INFORMATION SYSTEM



It shows the technical characteristics of the objects and the holders of real estate rights (not for legal evidence).

It gives the values used for taxation purposes.

LAND REGISTRATION (real estate rights and mortgages)



By registering real estate deeds, it manages the information about the transfer of real estate rights and about the mortgages enrolment.

REAL ESTATE MARKET OBSERVATORY



It collects and processes information from real estate market and continuously shows the real estate values trend.

















CHRISTCHURCH, NEW ZEALAND 2-6 MAY 2016

Recovery

from disaster

LAND CADASTRE

URBAN BUILDING CADASTRE

CENSUS ARCHIVE



includes technical and descriptive data related to the parcels

about 60 million inhabitants about 300,000 square kilometres

CENSUS ARCHIVE



includes technical and descriptive data related to the real estate units

CARTOGRAPHIC ARCHIVE



includes about 300,000 maps in vector format

(344,000 cartographic files)

PLANS ARCHIVE





includes graphic information (plans) related to each urban real estate unit


















CHRISTCHURCH, NEW ZEALAND 2-6 MAY 2016

Recovery

from disaster

The CADASTRE is the inventory of the real estate assets in the national territory

LAND CADASTRE



Cadastral valuations

Inventory basic element: the cadastral parcel

Owner's rent

Farmer's rent

Continuous portion of land, located in a single municipality, owned by the same person, having the same quality or class, and the same assigned use

about 85.4 nillions of cadastral parcels, 60 millions of which producing an income

URBAN BUILDING CADASTRE



Cadastral valuation

Cadastral income

Inventory basic element: the urban real estate unit



Part of a building, a whole building or groups of buildings, or an urban area, suitable to have a functional and income autonomy

about **72,4** illions of buildings or parts of them, 62 millions of which having a rent













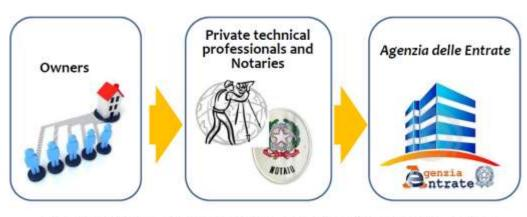




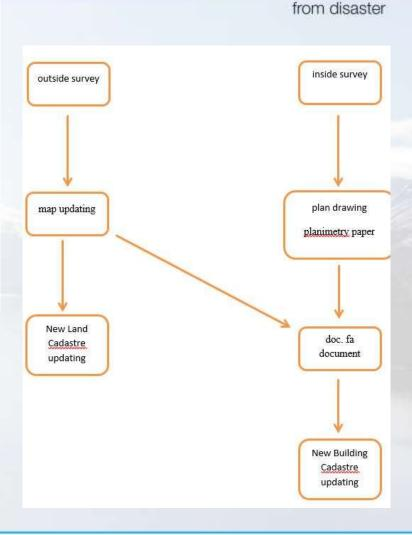
CHRISTCHURCH, NEW ZEALAND 2-6 MAY 2016

Recovery

Involved players and related roles



The updating of cadastre is mainly committed to real estate owners, through private technical professionals and notaries, under control of Agenzia delle Entrate




















CHRISTCHURCH, NEW ZEALAND 2-6 MAY 2016

Recovery

from disaster

PREGEO is a software application for the updating of land cadastre

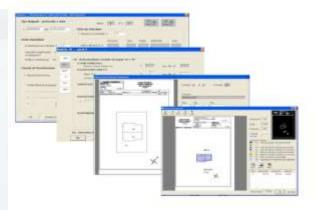


 The IT application PREGEO makes possible the cartographic and census updating of the Land Cadastre through the filling in and submission of divisions and forms to introduce in the map new constructions or enlargements

- The application manages administrative, technical and geographic data
- The new version of procedure Pregeo 10, tested during 2014, together with the professional orders, has made possible the automatic approval of all the updating documents. This procedure is going to become compulsory by 1° January 2015

apout ... million documents registered each YEAR related to about 2 million parcels

DOCFA is a software application for the updating of urban building cadastre



about 1.3 million documents registered each YEAR related to more than 2 million urban real estate units

- The IT application DOCFA makes possible to fill in and submit to the Offices of Agenzia delle Entrate the form "Declaration of urban real estate property". This form is meant to submit to Cadastre declarations of new constructions and changes.
- The application manages administrative, technical and graphic
- Through DOCFA procedure the updating document is immediately registered in the data base. Thus, no more backlog!



















CHRISTCHURCH, NEW ZEALAND 2-6 MAY 2016

Recovery

from disaster

ACCESS THROUGH THE AGENCY WEB SITE

www.agenziaentrate.gov.it



OVER THE WHOLE NATIONAL TERRITORY



Dati della ricerca

Elenco Immobili

Foglio

28

Comune: ROMA Codice: H501

Particella


27

Foglio:28 Particella:27 Subalterno:38

Sub

38

Catasto: Fabbricati



Categoria

A/3

Zona cens







Indirizzo

ROMA VIA LENZI, 28 Piano 5 int. 10



Classe

2





Rendita

Euro:568,10

L.1.100.000

Consistenza

4 vani





CHRISTCHURCH, NEW ZEALAND 2-6 MAY 2016

Recovery

FISCOnline

from disaster

ACCESS THROUGH «FISCO ON LINE» SERVICE

http://telematici.agenziaentrate.gov.it

SEARCH BY FISCAL CODE



Data: 21/11/2007 12:57:59 Provincia: ROMA Provincia: ROMA
Persona fisica
Ult.Aggiornamento: 20/11/2007
Comune: ROMA
Codice fiscale: TRGNIN69E19E634G
Catesto: Fabbricati

Foglio Particella Sub. Titolarità Tipo Numero Anno Proprieta Proprieta

Indirizzo VIA LENZI nr. 32 sc.O piano 2 int.3 VIA LENZI nr. SC

lotto 8 piano S1 int.128

SEARCH RESULT

SERVICE ENABLING

through registration and issuing of PINCODE and PASSWORD

> Zona Cat. CL. Consist. A/3 2 4 vani 6 C/2 7 5 mg

L.1.100.000 Euro:14,72 L.28,500

INTEGRATED WITH DATA CONCERNING OWNERSHIP

Through «Fisco on line» service, general public can search and view free of charge information related to their own properties, by means of:

- CADASTRAL DESCRIPTIVE DOCUMENT (titled as subject or as object)
- MAP with land parcels
- **Building PLAN**
- LAND REGISTRIES DESCRIPTIVE DOCUMENT

















CHRISTCHURCH, NEW ZEALAND 2-6 MAY 2016

Recovery

from disaster

ACCESS THROUGH «SISTER» PORTAL

http://sister.agenziaentrate.gov.it/



Signing of an AGREEMENT to join the service


(200 Euros una tantum + 30 Euros / year for each enabled password)











Over the whole national territory

Different search keys

- Owners
- Cadastral identifiers

PLANS *

•Only for subjects enabled to the online submission of cadastral updating documents

As from 2014 it is possible to buy - through the «Sister» channel - the **descriptive documents** in a format **suitable to be processed** and the **map sheets.** This will be especially helpful for public bodies and private professionals, which will have their operational range increased







Platinum Partners:







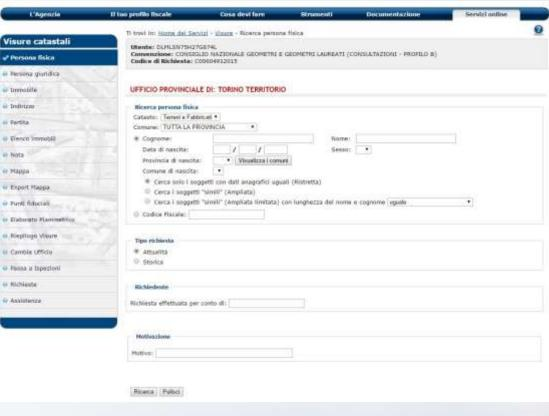


CHRISTCHURCH, NEW ZEALAND 2-6 MAY 2016

Recovery

from disaster



















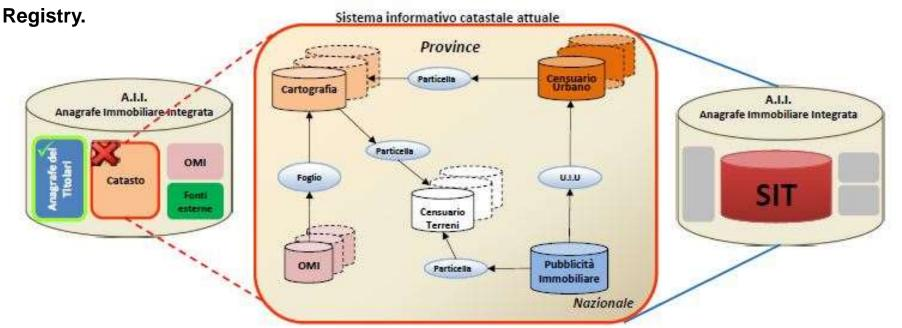


CHRISTCHURCH, NEW ZEALAND 2-6 MAY 2016

Recovery

from disaster

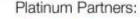
A review and evolution process of the information system, in collaboration with Sogei, is in progress. The overall goal is the creation of an integrated real estate registry by the separation of the updating process related to information concerning subjects, from the one related to information concerning objects, as well as at creating two centralized and integrated information databases: the Register of the Owners and Holders and the Real Estate



















CHRISTCHURCH, NEW ZEALAND 2-6 MAY 2016

Recovery

from disaster

The SIT is the evolution of the current cadastral system, characterized by the separation of its main components (maps, planimetric, land and urban value base for revenues,) and distributed in 101 provincial offices, towards a new information system, geo-referenced, integrating the buildings identifying information, technical, census and income base, as well as their commercial value

This web service is currently in its testing phase and at the moment, only the web surf and consultation procedures have been realized, while updating functions are going to be implemented soon.















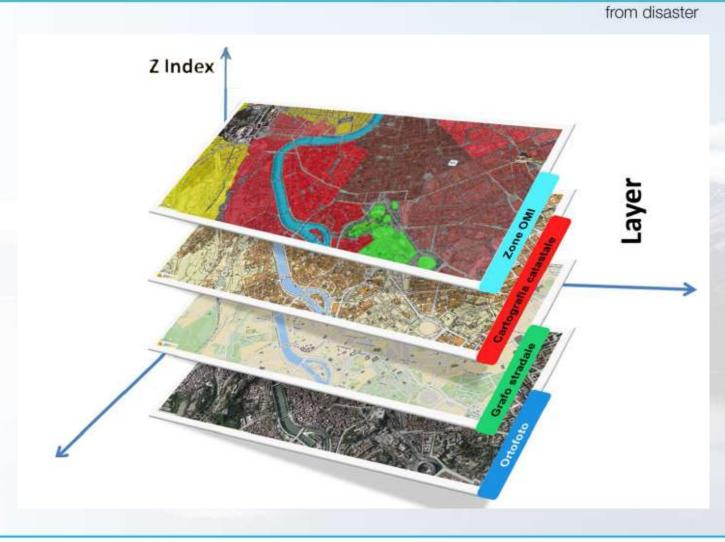




CHRISTCHURCH, NEW ZEALAND 2-6 MAY 2016

Recovery

The SIT makes it possible to surf and search on a geographical basis, all the land information managed by the Agency (cartographic, cadastral, graphic and alphanumeric)













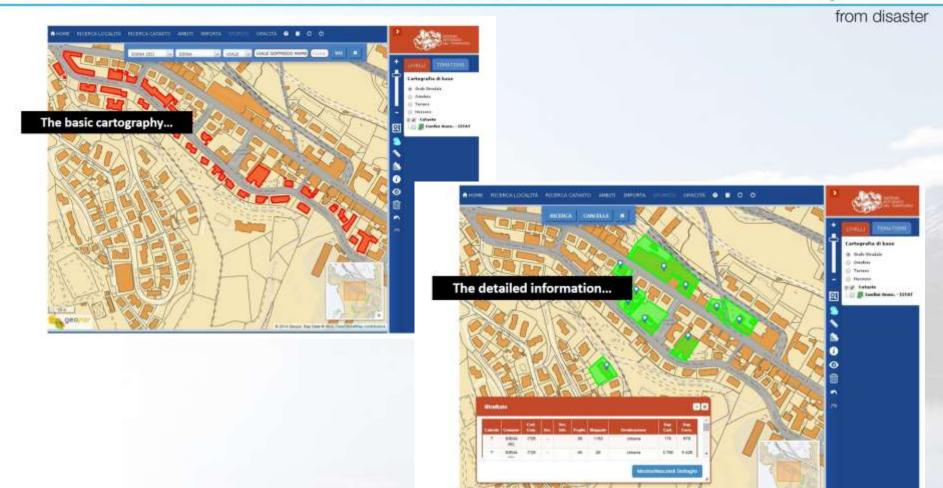






CHRISTCHURCH, NEW ZEALAND 2-6 MAY 2016

Recovery















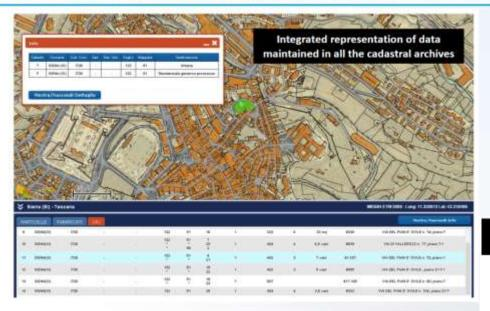




CHRISTCHURCH, NEW ZEALAND 2-6 MAY 2016

Recovery

from disaster



Data surfing with overlapping of territorial images

















CHRISTCHURCH, NEW ZEALAND 2-6 MAY 2016

Recovery

from disaster


The main functional features of the SIT can be described as follow:

- Presence of a unique cadastral database:
 - Unique identification of properties (parcels or buildings)
 - Data quality and integration management
 - Management of the information regarding the subjects and objects
- Management of the building registry as an autonomous entity,
 - U.I. ground and territory positioning
 - Unified management of the construction process
 - Building positioning and management in support of the reform
 - Adoption of a unique reference system the WGS84 ETRF2000
 - Possibility to look for and surf the data throughout the national territory
 - cadastral cartography organized in persistent topology model











CHRISTCHURCH, NEW ZEALAND 2-6 MAY 2016

Recovery

from disaster

The SIT will support the Agency central and satellite offices in their usual and special activities:

- control of the territory
- · technical verification activities
- assessment of cadastral incomes
- data quality improvement
- territorial government and real estate revenues activities
- Switching to a cadaster based on "per square meter unit" instead of the current concept of "room"
- Other professionals and experts can also use the SIT.















CHRISTCHURCH, NEW ZEALAND 2-6 MAY 2016

Recovery

from disaster

THANK YOU






















CHRISTCHURCH, NEW ZEALAND 2-6 MAY 2016

Recovery

from disaster

Franco Maggio
Central Director Cadastre, Cartography and
Real Estate Publicity
Italian Revenue Agency
e-mail: Dc.ccpi@agenziaentrate.it

Daniele Brancato
ITALY
e-mail: danielebrancato@gmail.com
Web Site: www.danielebrancato.it

Luca Dal Buono ITALY e-mail: luca.dalbuono@collegiogeometri.bo.it Alessandro Dalmasso ITALY e-mail: alessandro.dalmasso@gmail.com Web site: www.dalmale.it

Cromwell Manaloto ITALY e-mail: cromwell.manaloto@libero.it

Gianrico Baldini ITALY e-mail: geombaldini@hotmail.com









