


# **Social Tenure Domain Model**

**Technical Development** 

**JOHN GITAU** 

31ST MAY 2017

**HELSINKI, FINLAND** 



## **FIG** WORKING WEEK 2017

Surveying the world of tomorrow – From digitalisation to augmented reality

Nay 29 - June 2 Helsinki Finland



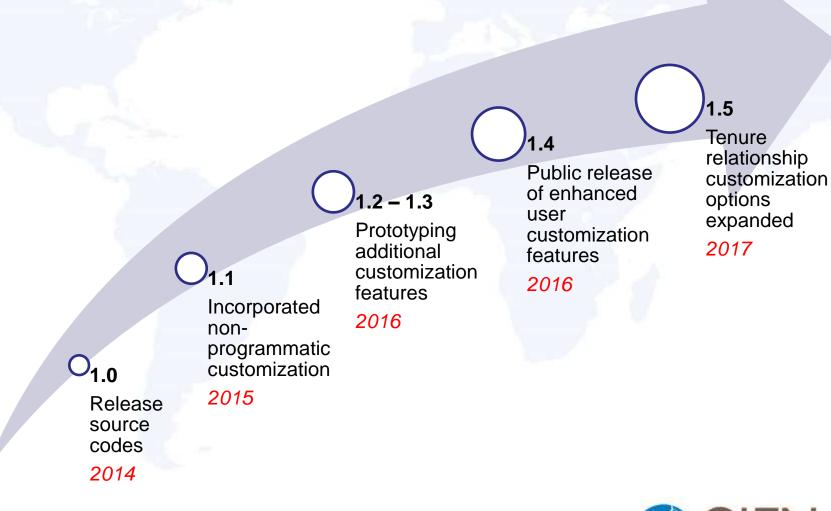




FACILITATED BY:

UN HABITAT

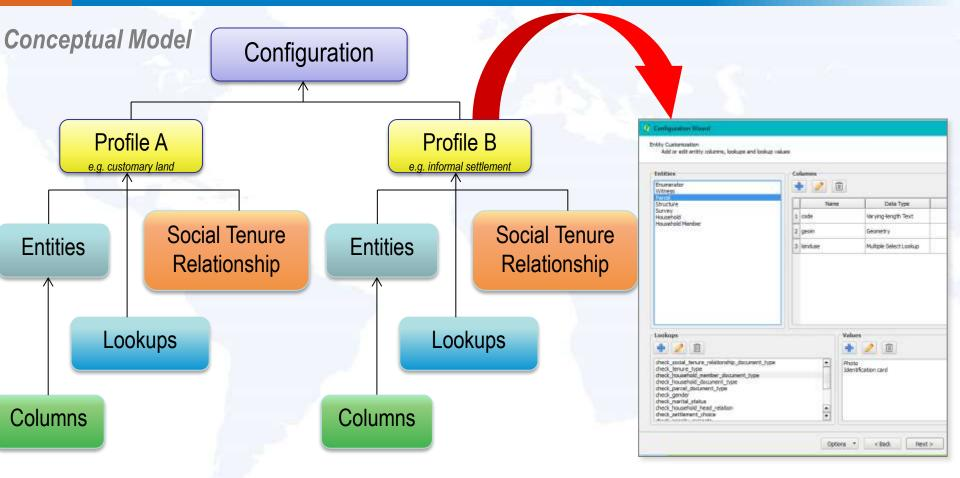
### **VERSION RELEASES**







#### **CUSTOMIZATION OPTIONS**



- Non-programmatic creation of tables and corresponding attribution
- Framework for designing report templates and performing statistical analysis

#### **STDM CODE SPRINT**

# Partners - OSGeo, Kartoza, RCMRD, Metaspatial

- Software translated to 3 languages – French, Portuguese and German
- Developed proof-of-concept for GeoPackage data format
- Prototyped integration of desktop with GeoODK
- Extensively reviewed end-user manual







# **2017 ROADMAP**

Release	Highlight
1.6 (June)	Tool translation in 4 languages (French, Portuguese, German and Arabic)
1.7 (August)	Integration with GeoODK
2.0 (October)	Enterprise features



