

Land Tools for Tenure Security for All

PROF. JAAP ZEVENBERGEN

UNIVERSITY OF TWENTE - ITC

1ST JUNE 2017

HELSINKI, FINLAND



FIG WORKING WEEK 2017

Surveying the world of tomorrow – From digitalisation to augmented reality

May 29 - June 2 Helsinki Finland







GLOBAL LAND CHALLENGES



- Only 30 % cadastral coverage
 (versus 70% tenures off register)
 – Need to secure tenure ASAP
 to all citizens.
- Only 2-3% ownership by women – how to increase?

- •Dealing with the <u>affordability issue</u> how to modernize systems in a pro-poor way?
- Complexity of land rights, claims, and records how to capture the information in a participatory, affordable and acceptable way?







OTHER CHALLENGES WITH LAND DIMENSION


- Climate change & natural disasters
- Rapid urbanization
- Resource conflicts
 - Increased demand for land
- Food, water and energy insecurity





THE KEY CHALLENGE

How to support various tenure types & systems at scale to enable land reform and secure land and property rights for all?









GLTN OVERVIEW

The Global Land Tool Network (GLTN) is an Alliance of over 75 Global, Regional and National Partners contributing to poverty alleviation through land reform, improved land management and security of tenure

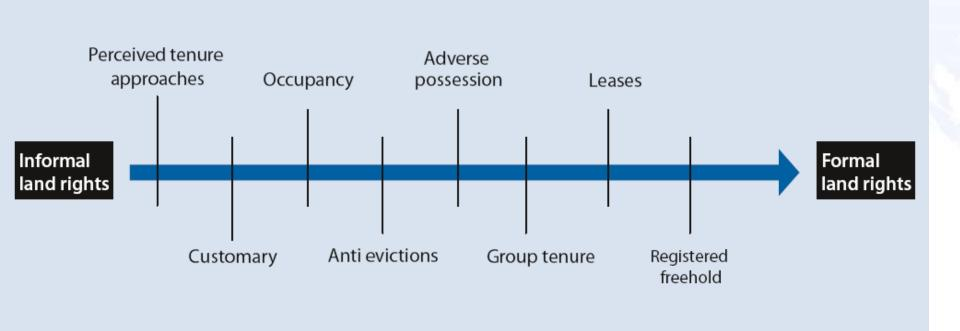
- GLTN Conceived in early 2004 to:
- Develop and disseminate pro-poor and gender sensitive Land Tools at global scale to implement pro-poor land policies and land reform
- GLTN works with partners to assist Member States in implementing land policies that are pro-poor, gender sensitive and at scale
- GLTN Partners include: Bilateral Organizations, International Professional Bodies, International Training/ Research Institutions, Multilateral organizations, Rural & Urban Int. CSO





CONTINUUM OF LAND RIGHTS

Paradigm Shift







LAND TOOLS

1. ACCESS TO LAND & TENURE SECURITY

- 1a. Enumerations for tenure security
- 1b. Continuum of land rights
- 1c. Deeds or titles
- 1d. Socially appropriate adjudication (STDM)
- 1e. Statutory and customary
- 1f. Co-management approaches
- 1g. Land record management for transactability
- 1h. Family and group rights

2. LAND MANAGEMENT & PLANNING

- 2a. Citywide slum upgrading
- 2b. Citywide spatial planning
- 2c. Regional land use planning
- 2d. Land readjustment (slum upgrading and/or post crisis; PILaR)

3. LAND ADMINISTRATION & INFORMATIONS

- 3a. Spatial units
- 3b. Modernizing of land agencies budget approach

4. LAND-BASED FINANCING

4a. Land tax for financial and land management

5. LAND POLICY AND LEGISLATION

- 5a. Regulatory framework for private sector
- 5b. Legal allocation of the assets of a deceased person (Estates administration, HIV/AIDS areas)
- 5c. Expropriation, eviction and compensation

CROSS CUTTING ISSUES (8), incl:

Gender

Land Governance

Youth,....

A Land Tool is a practical method to achieve a defined objective in a particular context. It can be a guide, criteria, software, training package, manual, guidelines, frameworks, etc.





TYPICAL LAND TOOL DEVELOPMENT PROCESS

- Devt. of training packages
- Conduct of training, i.e. TOTs

Training (6)

Revision/ Adoption/ Dissemination

- (5)
- -Consultations with partners
- -Revisions, enhancement
- -Publication and dissemination

FACILITATED BY:



Scoping Studies (1)

TOOL DEVELOPMENT

Piloting/Testing (4)

- At country level, with partners

- -Global knowledge
- -Current initiatives

Consultations (2)


- EGMs, E-Forum, Meetings Workshops

> Product Development (3)

- -With (and through) partners
- -Specific products, i.e. criteria, guidelines, software (STDM)




Select Land Tools for Tenure Security



FIT-FOR-PURPOSE: WHAT IS IT?

- Fit-For-Purpose The systems should be designed for serving the basic purposes such as including all land; provide secure tenure for all; and control of the use of land.
- Flexibility Scale and accuracy relate to geography, density of development, and budgetary capacity; the legal and institutional framework should be designed to accommodate both legal and social tenure rights.
- Incremental Improvement Advanced Western-style concepts may well be seen as the end target —but not as the point of entry.








FIT-FOR-PURPOSE: WHY?

Cadastral gap

- Only about 40 countries in the world have well functioning land administration systems.
- In most developing countries less then 10 per cent of the land is included in formal systems.
- Limitations Western-style systems are too costly and too time consuming and capacity demanding –and they do not serve the millions of people whose tenure are predominantly social rather than legal.
- Benefits- A Fit-For-Purpose approach will ensure that basic and appropriate land administration systems are built within a relatively short time frame and at affordable costs.

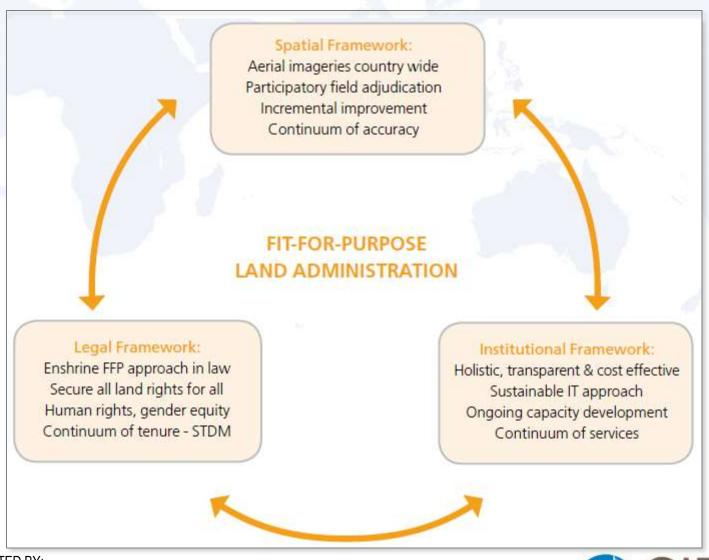








FIT-FOR-PURPOSE: CONCEPT







GENDERING LAND TOOL DEVELOPMENT



GENDER ISSUES IN LAND

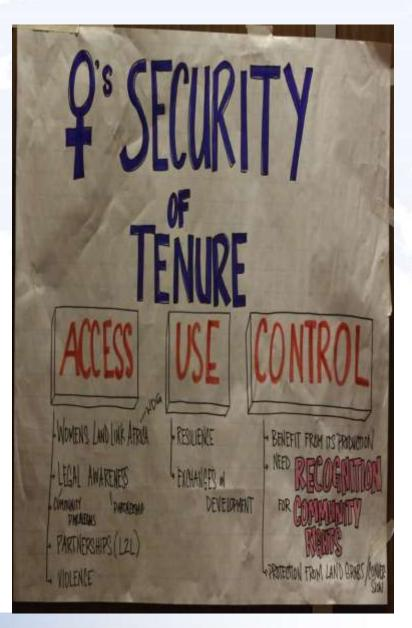
- To remind ourselves, gender refers to socially constructed or culturally ascribed characteristics, roles and capabilities of women and men.
- Women's ownership of land varies from region to region, but is estimated to be less than 2% worldwide
- Providing equal property rights for women as compared to men is first, and foremost, a right in itself.
- It is important to be aware of gender stereotypes which often occur around land, and their implications for land access and tenure security.



GENDER EVALUATION CRITERIA (GEC)

- •A set of questions against which the extent of gender responsiveness of a given land policy or intervention can be assessed
- Three key-steps: data collection, consolidation and validation
- •Score-card methodology for validation of the results and making the results more accessible





GENDER EVALUATION CRITERIA TOOL

- 2009/10: Grassroots Pilot Testing GEC in Brazil, Ghana and Nepal
- 2013 Roll-out by key GLTN Partners and UN-Habitat Regional Programmes in The Caribbean and Asia-Pacific (40 Countries in Total)
- 2014 Synthesis Lessons Learned, Monitoring + Reporting





FACILITATED BY:

UN HABITAT FOR A BETTER URBAN FUTURE

TRAINING TOOLS

TRAINING PACKAGE: TOOLKIT









TOOLS TO SUPPORT TRANSPARENCY IN LAND ADMINISTRATION

SECURING LAND AND PROPERTY RIGHT'S FOR ALL









Trainers' Guide – Tools to Support Transparency in Land Administration

FACILITATED BY:



Training Package – Tools to Support Transparency in Land Administration





GOING FORWARD

- Demand-driven support:
 - Country level implementation
 - Learning exchanges with other countries
 - Donor and technical partners coordination mechanism
- Support to regional land policy initiatives









THANK YOU

Questions?

GLTN Secretariat
UN-Habitat, P.O Box 30030, Nairobi 00100, Kenya

gltn@unhabitat.org www.gltn.net

SECURING LAND AND PROPERTY RIGHTS FOR ALL

FACILITATED BY:

UN HABITAT
FOR A RETTER URBAN FUTURE

