

G YOU TO THE

www.eurogeographics.org

Semen at two row and a the Sinki, F **Beyond INSPIRE** Brokering a future for European Location Services

Hansjoerg Kutterer Vice President EuroGeographics

FIG Working Week 2017

31 May 2017

EUROGEOGRAPHICS

63 members 46 countries

from the whole of geographical Europe

Members invest over

€I.5B

each year in the development of geo-information



Relied on by European Commission Businesses & Citizens

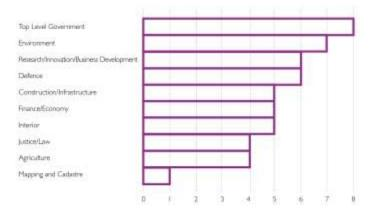
Share best practice through

8 expert knowledge exchange networks

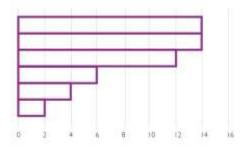


Eurogeographics members

Geospatial information provided by EuroGeographics' members contributes to a wide range of social, economic and environmental activities.



EuroGeographics represents a diverse number of organisations. The smallest employs just nine people whilst the largest has more than 10,000 staff.





Official national sources of geodata

REMOTE SENSING LAND SERVICE GEODETIC TOPOGRAPHY CADASTRE **SURVEYS** REAL ESTATE INSTITUTE AUTHORITATIVE GEODATA LAND REGISTRY AUTHORITY BOARD SURVEYING **APPING** COUNCIL COMMITTEE CARTOGRAPHIC NATIONAL SERVICE **GEOGRAPHIC** PROPERTY AGENCY ADDRESS

Euro Geographics AU

INSPIRE – opening the door to interoperable data



To do list:

- Full harmonisation
- Support further implementation
- Use principals to benefit delivery of other policies
- Consistent interpretation & reporting



A vision for future European Location Services

To provide the single access point for international users of harmonised, pan-European, authoritative geospatial information and services.

For national mapping, cadastral and land registry authorities to be recognised in our International effort to contribute to the wider public good.



Open ELS Project

Develop & implement Open European Location Services

- Develop Open Data services for the priority domain of geospatial information from European NMCAs
- Improve the quality, availability and interoperability of data from different, cross-border public authorities, facilitating access to and encouraging the uptake and use of data
- Strongly user oriented
- Involve SMEs through a programme of engagement to encourage the SME sector to take up Open Data services and develop innovative solutions for the market





Drivers for European Location Services







New methods of consumption

Fulfil need for Pan-European, authoritative data

European Commission Policy



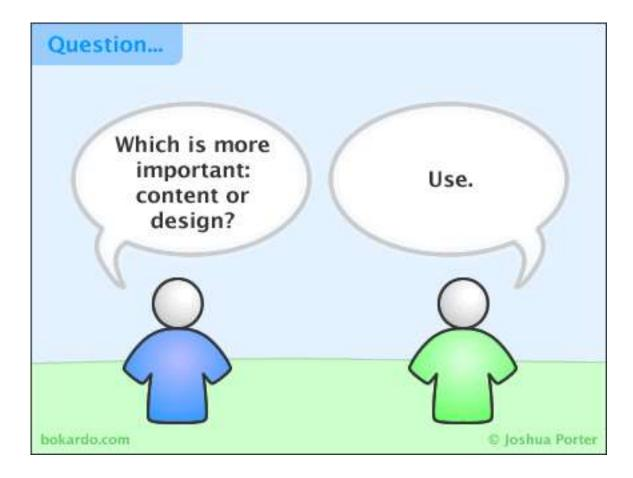
Support Members' INSPIRE Obligations



Support Members in a global market



Meeting user expectations & fulfilling potential





A gateway to data from official national sources



that information is consistent and comparable regardless of its national source ✓ Enables data to be easily shared ✓ Provides information to define, implement and analyse policies

 \checkmark Gives confidence



A fundamental resource for Europe



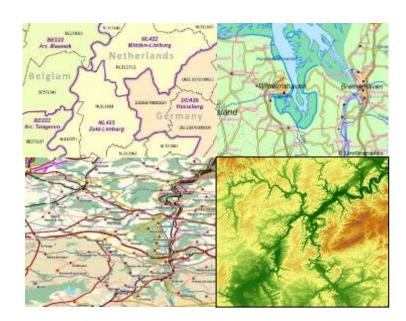


Why EuroGeographics?



- Expertise in delivering harmonised products
- Know the market
- Relationships with end users & external data providers

- Strong track record of working in partnership
- Respected authority
- Trusted source of data & information





Facilitating geodata services

Bringing geodata producers together

Facilitating the transaction

- Increase use of geodata
- Raise visibility of geodata
- Improve quality of geodata

•



Working in partnership



- NMCAs and others to deliver content
- The Commission
- Private sector
- Academic partners



Data on demand



