

Capt. Axel Annaert

Movement of the fairway around the Molenplaat and Rug van Baarland in the River Scheldt based on old navigation charts

Surveying the world of tomorrow -From digitalisation to augmented reality














Antwerp Maritime Academy

INSTITUTE FOR HYDROGRAPHY





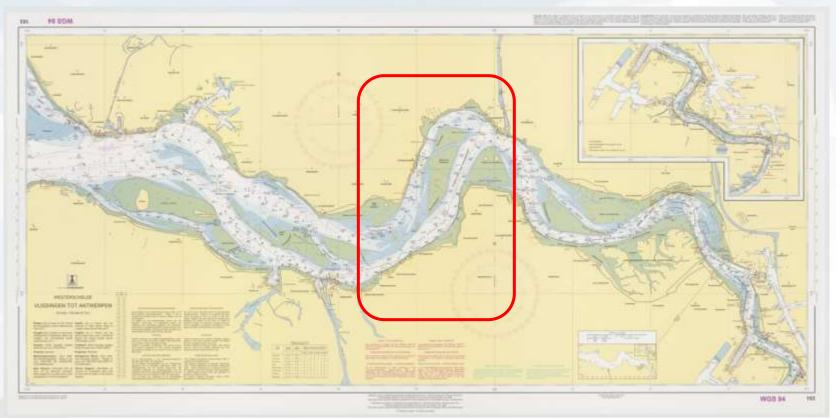


Surveying the world of tomorrow -

Helsinki Finland 29 May - 2 June 2017

From digitalisation to augmented reality

Area of Investigation




















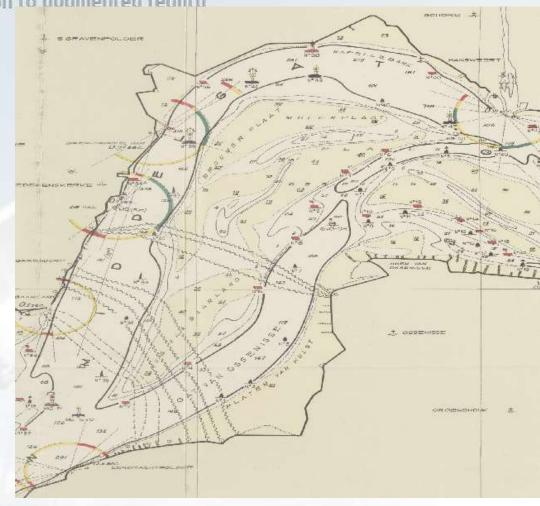


Surveying the world of tomorrow -

Helsinki Finland 29 May - 2 June 2017

From digitalisation to auamented reality

Situation in 1956






















Surveying the world of tomorrow -

Helsinki Finland 29 May - 2 June 2017

From digitalisation to augmented reality

Situation in 1962




















Surveying the world of tomorrow -

Helsinki Finland 29 May - 2 June 2017

From digitalisation to augmented reality

Chart Beautemps Beauprez 1799






















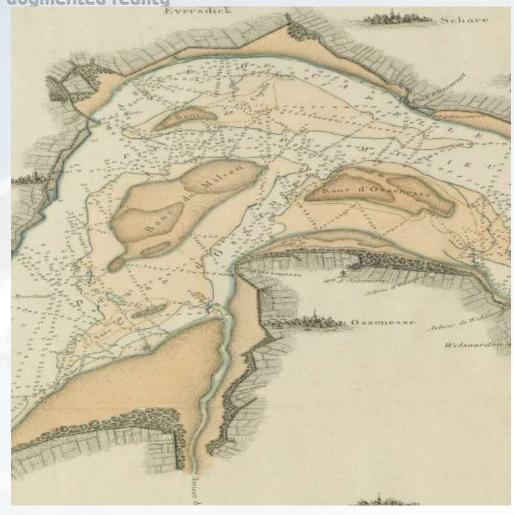
Surveying the world of tomorrow -

Helsinki Finland 29 May - 2 June 2017

From digitalisation to augmented reality

Beautemps Beauprez






















Surveying the world of tomorrow -

Helsinki Finland 29 May - 2 June 2017

From digitalisation to augmented reality

Dutch chart 1867 by A.R. Blommendal





















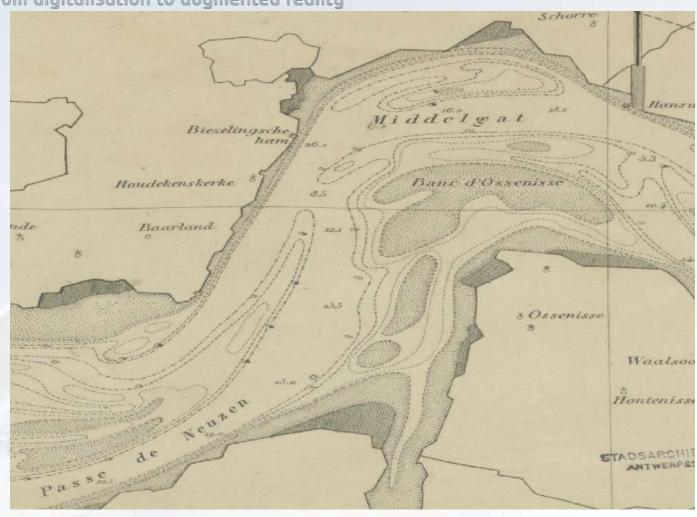


Surveying the world of tomorrow -

Helsinki Finland 29 May - 2 June 2017

From digitalisation to augmented reality

Belgian Chart Stessels 1869




















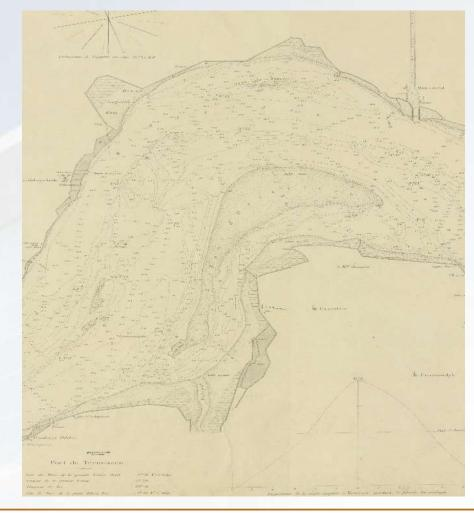


Surveying the world of tomorrow -

Helsinki Finland 29 May - 2 June 2017

From digitalisation to augmented reality

Belgian Chart Sainctelette 1880




















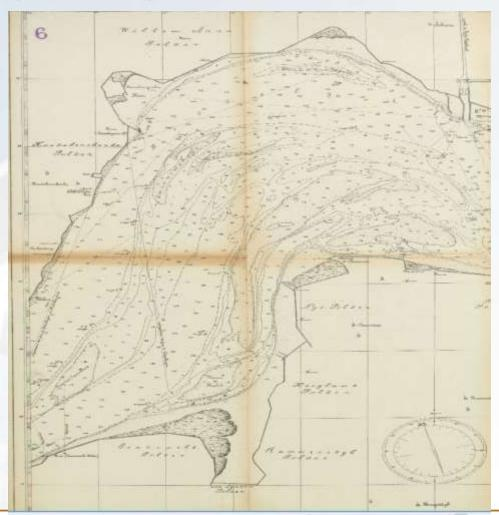


Surveying the world of tomorrow -

Helsinki Finland 29 May - 2 June 2017

From digitalisation to augmented reality

Belgian Chart 1898


















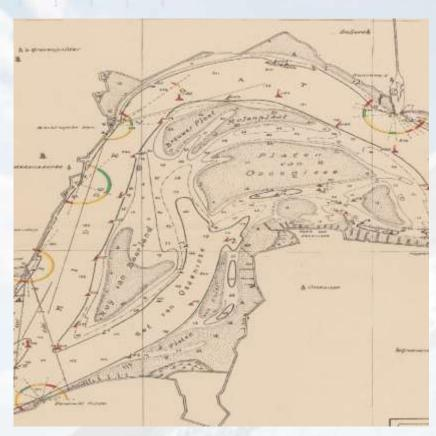


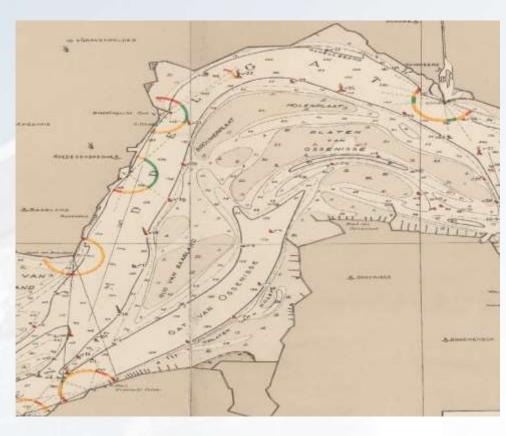


Surveying the world of tomorrow -

Helsinki Finland 29 May - 2 June 2017

From digitalisation to augmented reality





1936 1946














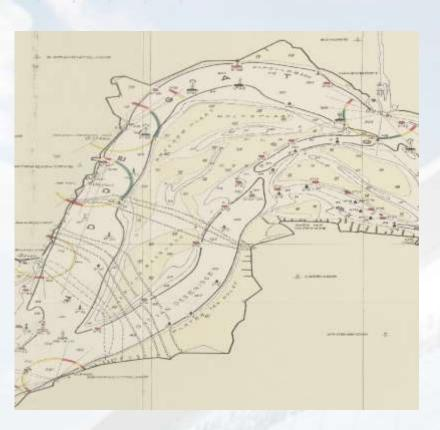




Surveying the world of tomorrow -

Helsinki Finland 29 May - 2 June 2017

From digitalisation to augmented reality





1956 1962


















Surveying the world of tomorrow -

Helsinki Finland 29 May - 2 June 2017

From digitalisation to augmented reality






1978












1996



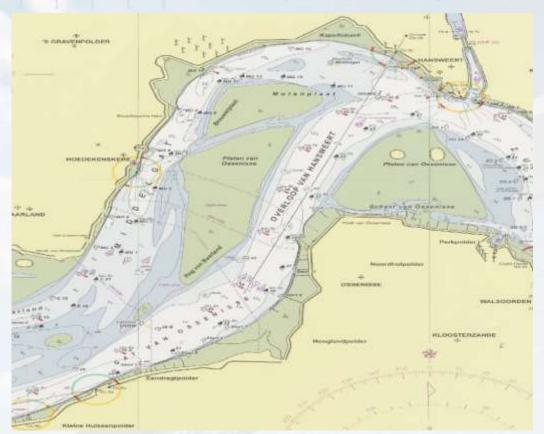




Surveying the world of tomorrow -

Helsinki Finland 29 May - 2 June 2017

From digitalisation to augmented reality









2010

Georeferencing by churchtowers


















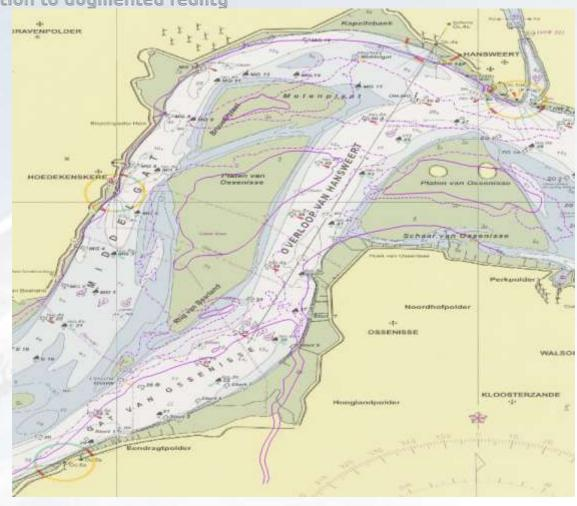


Surveying the world of tomorrow -

Helsinki Finland 29 May - 2 June 2017

From digitalisation to augmented reality

Contours chart of 1799 on chart of 2010




















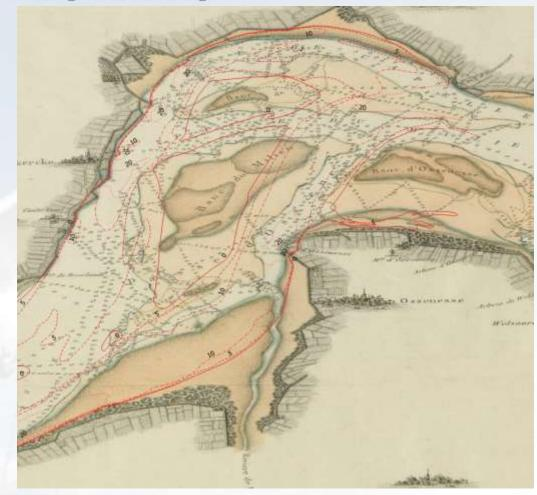


Surveying the world of tomorrow -

Helsinki Finland 29 May - 2 June 2017

From digitalisation to augmented reality

Contours chart of 1799 on chart of 2010






















Surveying the world of tomorrow -

Helsinki Finland 29 May - 2 June 2017

From digitalisation to augmented reality

Conclusions

- North riverbank matches on all charts.
- South riverbank with signs of erosion
- Sedimentation of North side of the river results in changing of Fairway in 1956 without human interference, later deepening of fairway by dredging works.
- Still missing: depth reference plane

Thank you for listening axel.annaert@hzs.be















