

WORKING WEEK 2017

Helsinki Finland

29 May - 2 June 2017

The role of SAMBRO as Cross-Agency Situational-Awareness Platform for Disaster Risk Management

Biplov Bhandari, Nuwan Waidyanatha and Manzul Hazarika

Research Associate, Asian Institute of Technology Software Developer, Sahana Software Foundation bionicbiplov45@gmail.com, biplov@sahanafoundation.org





Surveying the world of tomorrow - From digitalisation to augmented reality







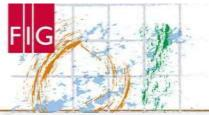












Surveying the world of tomorrow -

Helsinki Finland 29 May - 2 June 2017

CAP on a Map Project (Jan. 2015 - Dec. 2016)

GOAL: Improve institutional responsiveness to coastal hazards through Cross-Agency Situational Awareness in Myanmar, Maldives, and the Philippines

ESCAP Trust Fund for Tsunami, Disaster and Climate Preparedness

The ESCAP Trust Fund for Tsunami, Disaster and Climate Preparedness was established in 2005, originally to support tsunami early warning through a multi-hazard approach. The destructive Indian Ocean Tsunami that occurred in December 2004 stressed the need for an effective regional disaster preparedness mechanism in the Indian Ocean and Southeast Asia. In 2010, the scope of the Fund was broadened to include overall disaster and climate preparedness within the Fund's core areas of support. The Fund contributes to narrowing the capacity gaps in the region and ensures the development of an integrated regional early warning system.



Myanmar Department of Meteorology and Hydrology (DMH)



Philippines Atmospheric, Geophysical, and Astronomical Service Administration (PAGASA)



Philippine Institute of Volcanology and Seismology (PHIVOLCS)





Maldives National
Disaster Management
Center (NDMC)

http://www.unescap.org/disaster-preparedness-fund



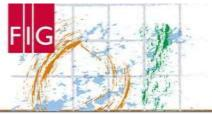








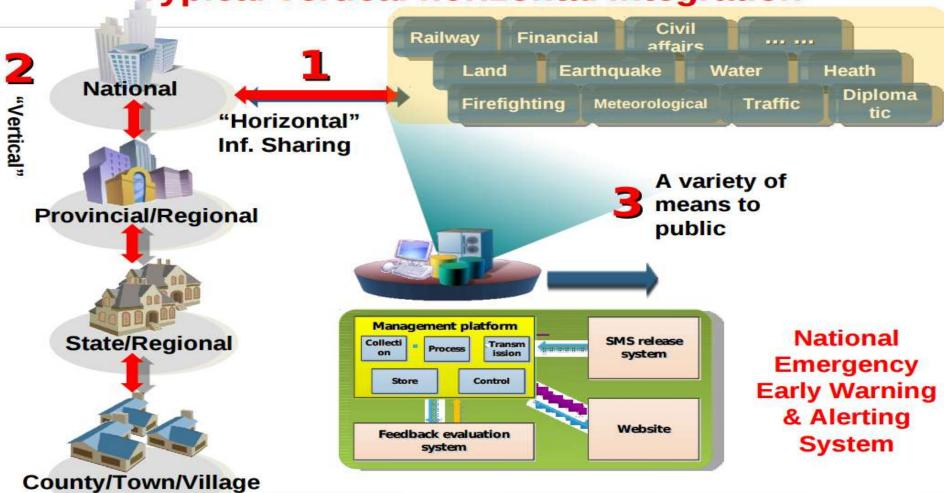




Surveying the world of tomorrow -

Helsinki Finland 29 May - 2 June 2017

Typical vertical horizontal integration



















Surveying the world of tomorrow -

Helsinki Finland 29 May - 2 June 2017


Common Communication Challenges





Your City / Province / Country

Volcano



All governments have various public alerting systems:

- Earthquakes/tsunami by e-mail, news wire,
 Web, pagers, telephone calls ...
- Weather by news wire, fax, radio, television,
 e-mail, SMS text on cell phones ...
- Fire, Security, Transportation by television, radio, sirens, police with bullhorns...

Another City / Province / Country

Another City / Province / Country

_

Storm

Earthquake
Tsunami
Fire

Sirens
Radio
Television
Fax
Cell / SMS





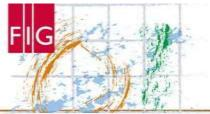












Surveying the world of tomorrow -

Helsinki Finland 29 May - 2 June 2017

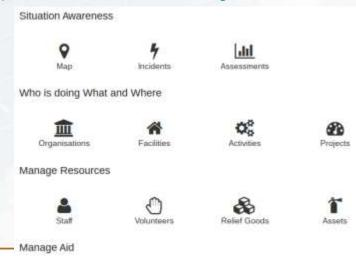
What is Sahana?

Sahana is an Open Source Community with a mission to save lives by providing free and open source information management systems that improves the effectiveness of organizations and communities throughout the disaster cycle.

- Sahana EDEN is open source.
- No licensing fees or restrictions.
- You have "the rights to study, change, and distribute the software to anyone and for any purpose."
- Sahana adopts MIT license



Driving adoption to over 25 countries with 20 different disaster management modules: https://sahanafoundation.org/eden/features/

















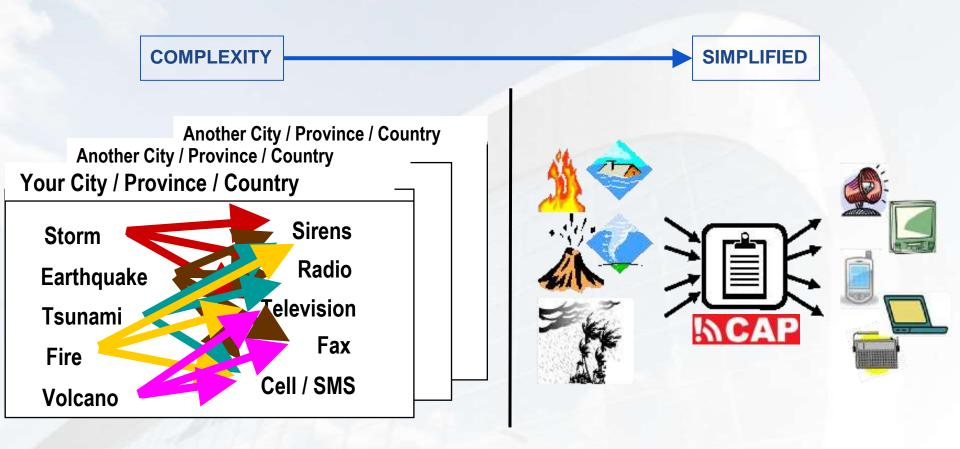




Surveying the world of tomorrow -

Helsinki Finland 29 May - 2 June 2017

SAMBRO - Simplifying All-Hazard All-Media Warning







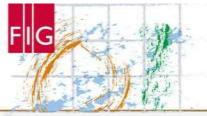












Surveying the world of tomorrow -

Helsinki Finland 29 May - 2 June 2017

Common Alerting Protocol

alert

Message ID (identifier)

Sender ID (sender)

Sent Date/Time (sent)

Message Status (status) Message Type (msgType)

Source (source)

Scope (scope)

Restriction (restriction)

Addresses (addresses)

Handling Code (code) *

info

Note (note) Reference IDs (references)

Incident IDs (incidents)

resource

Language (language)

Event Category (category) *

Event Type (event)

Response Type (responseType)

Urgency (urgency)

Severity (severity)

Certainty (certainty)

Audience (audience)

Event Code (eventCode) *

Effective Date/Time (effective)

Onset Date/Time (onset)

Expiration Date/Time (expires) Sender Name (senderName)

Headline (headline)

Event Description (description)

Instructions (instruction)

Information URL (web)

Contact Info (contact)

Parameter (parameter) *

!ACAP

Elements in boldface are mandatory; elements in *italics* have default values that will be assumed if the element is not present; asterisks (*) indicate that multiple instances are permitted.

Description

(resourceDesc)

File Size (size)

Digest (digest)

Area Description

Area Circle (circle) *

Altitude (altitude)

Ceiling (ceiling)

Area Polygon (polygon) *

Area Geocode (geocode) *

(areaDesc)

URI (uri)

area

MIME Type (mimeType)

Dereferenced URI (derefUri)

Standard is Managed by **OASIS** - Organization for the Advancement of Structured Information Standards - EM-TC

Recommended (**X.1303**) by the International Telecommunications Union Standardization Sector (**ITU-T**) – aligned with ISO standards notation



Strongly advocated by the World Meteorological Organization's Public Warning Services



Complies with the US National Science and Technology Council (NSTC) six principles of alerting, designed for:

- Coordination (avoid duplication)
- Consistency (believable)
- Channels (Multiple)
- Completeness (unambiguity)
- Coverage (Geo-targeting)
- Control (security)



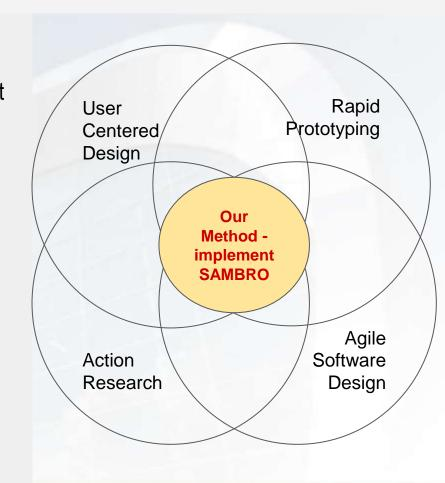


Surveying the world of tomorrow -

Helsinki Finland 29 May - 2 June 2017

Information System Design

- User Centered Design
 - a. Understanding user need
 - b. Involving users from the beginning of the project
- 2. Rapid Prototyping
 - Rapid prototyping of the interfaces and functionality
 - b. User models, workflows and information needs
 - c. Iterating and reiterating design until agreed
- 3. Agile Software Design (SCRUM)
 - a. SCRUM lightweight software engineering framework
 - b. Tightly-knit teams, close collaboration
 - c. Business side user stories
- 4. Action Research
 - a. Knowledge generation with planned action
 - b. Understand the problem and provoke change, actionable outcomes









Surveying the world of tomorrow -

Helsinki Finland 29 May - 2 June 2017

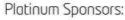














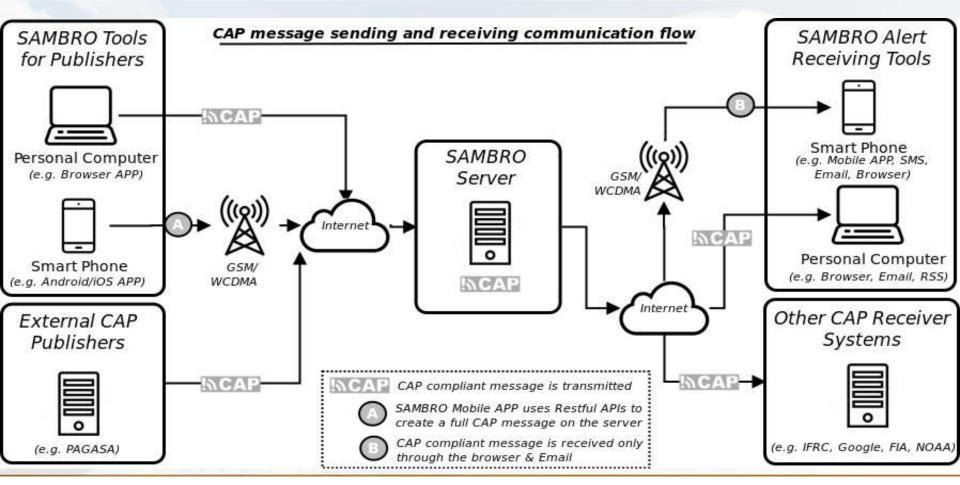




Surveying the world of tomorrow -

Helsinki Finland 29 May - 2 June 2017

SAMBRO Message Communication















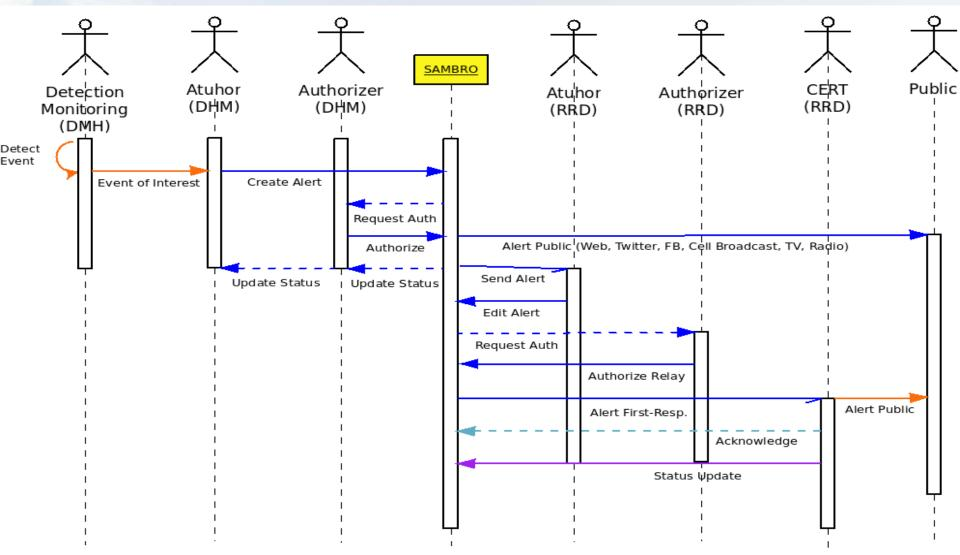





Surveying the world of tomorrow -

Helsinki Finland 29 May - 2 June 2017

SAMBRO - Sequence of Operations





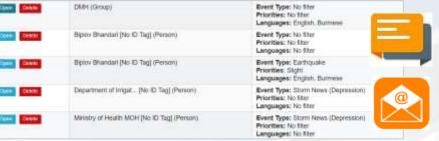
Twitter Feeds

Surveying the world of tomorrow -

Helsinki Finland 29 May - 2 June 2017

SAMBRO - System-to-Human Interfaces

Subscribe to Event, Warning Priority, and Language specific Email & SMS alerts of choice



316 Tweets Tweets & replies dmhwaming @dothwaming - May 16. amhwaming.gov.mm/eden/gap/pubil... dehwarning @domscarring - May 18 Actual Alert as procoporar a Earthquake News. Sender: Department of Meteorology and Hydrology dehearning @dethearning - May 15 Hydrology Website: dmfwarning.gov.mm/edev/cap/publi... dmhwarning @comwarring - May 58 Actual Alert: Bay Bulletin, monoconogope, mrs, emi, poema Sender: Department of Meteorology and 49 April 6 - Minusely Completion Committee Market Manager Manager Street
















Britis Region) ကို မေဂိုျပို၍ အဌာဒ ရနု(g)ကာစစကား (၄-ရှင်အတွေ့ကိုျှ အဌာဒ အနည္း





US. The hardest remaindance of a production of second

PRINTALA DOUB





App

Human Readable CAP Profile Page







issued By: Department of Meleonology and Hydrology





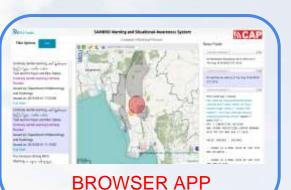




Surveying the world of tomorrow -

Helsinki Finland 29 May - 2 June 2017

SAMBRO - System-to-System Interfaces







SAMBRO Server (Browser App) and Mobile APP talk to each other through RESTful APIs

Google, IFRC, FIA, and any other CAP Alert Hubs can talk to SAMBRO through **RSS**





Google Public Alerts



Red Cross Hazard APP



Federation of Internet Alerts















Surveying the world of tomorrow -

Helsinki Finland 29 May - 2 June 2017

SAMBRO - Evaluation

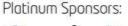
- 1. Prior the exercises No Surprises
 - a. Implementation should be complete (terminology, classifications, templates, predefined areas) and users should understand the workflows
 - b. Users should have already been trained for originating / relaying messages
 - c. Silent-test should have been carried out after the training
- 2. During the exercises
 - a. Users defined a real-case scenario, KPI, goals, intent, and actions.
 - b. Follows the present SOP
 - c. Discuss the steps for issuing with SAMBRO
 - d. Issue the alert with SAMBRO
- 3. After the exercises Evaluation
 - a. Observers record the user's behavior applying a complexity index
 - b. Record the behavior with screen capture software
 - c. Users indicate the gulf of execution; i.e. "achieved level of the goal, intent, and actions
 - d. Users indicate their perception on the technology acceptance (usefulness, ease-of-use)













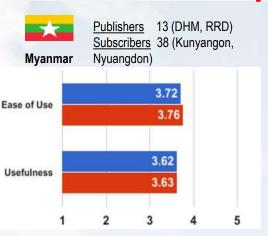





Surveying the world of tomorrow -

Helsinki Finland 29 May - 2 June 2017

SAMBRO Acceptance (TAM)







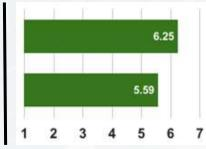
While Myanmar has a slightly lower opinion, users from all three countries, are inclined to, **AGREE** that SAMBRO is easy to use and useful for their warning practices

Subscriber

1 = Strongly Disagree, 2 = Disagree, 3 = Impartial, 4 = Agree, 5 = Strongly Agree







The attitude of the users from all three countries is that, all things considered SAMBRO is **QUITE** a **GOOD**, Beneficial, Wise, and Positive tool

"All things considered, my using SAMBRO for alerting is a(n) ______ idea."

A = {Bad, Harmful, Foolish, Negative} B = {Good, Beneficial, Wise, Positive}

1 = Extremely A, 2 = Quite A, 3 = Slightly A, 4 = Neither A Nor B, 5 = Slightly B, 6 = Quite B, 7 = Extremely B















Surveying the world of tomorrow -

Helsinki Finland 29 May - 2 June 2017

Implementation Issues and Challenges

- Despite several efforts, the stakeholder engagement was a challenge with trained staff unable to influence the top executive, i.e. decision maker.
- Warning Practice National Warning Center (NWC) Vs National Disaster Management Organization (NDMO). Update by NDMO is slow.
- Many first-responders in the township of Myanmar do not have email.
- Acquiring Bulk SMS service is a tough nut to crack for DHM. PAGASA were very reluctant to coordinate with Telcos on acquiring service as stated by "Free Mobile Disaster Alerts Act" in Philippines.
- CAP related issues (multiple incidents from an event, eg. a cyclone causing storm surge and heavy rain; <geocode> issue with lat and lon; use of elements like <ack>, <cancel> only or cancel/delete>?)





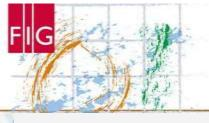












Surveying the world of tomorrow -

Helsinki Finland 29 May - 2 June 2017

Next Steps

- Revise the implementation strategy especially the stakeholder engagement, MoU and sustainable intake for scaling SAMBRO in other countries.
 - Further analyze and engage with current users to develop hazard specific simplified user interfaces with enhanced automation; continue to improve SAMBRO.
 - Produce more CAP resource person in the country.
 - Toward a National Level Instance, which subscribing into the instances of NDMOs (long term vision)

















Surveying the world of tomorrow -

Helsinki Finland 29 May - 2 June 2017

Conclusion

- The uptake of CAP is still poor and policies must be exercised for CAP adoption.
- Geocodes are useful for archipelago like Philippines.
 - Nations should consider and practice a cross-agency situational-awareness approach to early warnings.

















Surveying the world of tomorrow –

Helsinki Finland 29 May - 2 June 2017

From digitalisation to augmented reality

THANK YOU













