

Surveying the world of tomorrow -

Helsinki Finland 29 May - 2 June 2017

From digitalisation to augmented reality

#### **Contents**

- Background
- Case study themes
- Results and Discussion
- Conclusion


















Surveying the world of tomorrow -

Helsinki Finland 29 May - 2 June 2017

From digitalisation to augmented reality

### **Background**

(RRR-Right, Restriction and Responsibility)


















Surveying the world of tomorrow -

Helsinki Finland 29 May - 2 June 2017

From digitalisation to augmented reality

#### **Background**

(RRR-Right, Restriction and Responsibility)

#### These components can be described as follows:

- What the RRR is in law?
- Who (or which organization) holds the RRR or is subject to it?,
- When the RRR came into effect? or when it ceased to apply?
- Where the land or real property is that it applies to, including its extent (Gogolou, 2013).


















Surveying the world of tomorrow -

Helsinki Finland 29 May - 2 June 2017

From digitalisation to augmented reality

#### **RRR** and Cadastral system

Interests in relation to land can be characterized as identifying,

- a) things that you can do (rights),
- b) things that you can't do (restrictions), and
- c) things that you have to do (responsibilities)

-(Grant, 2014).

A cadastral system can be suitably defined as a parcel-based and up-to-date land information system containing a record of interests in land e.g. RRRs(Williamson, Enemark, Wallace, & Rajabifard, 2010).


















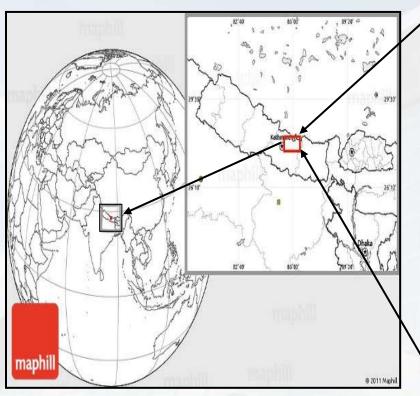
Surveying the world of tomorrow -

Helsinki Finland 29 May - 2 June 2017

From digitalisation to augmented reality

### Case study area

Banepa Municipality, Kavre District in Nepal






















Surveying the world of tomorrow -

Helsinki Finland 29 May - 2 June 2017

From digitalisation to augmented reality

### **Case study Themes**

- 1. Araniko Highway,
- 2. Punyamata River,
- Chandeshwori Stream and
- 4. High-tension (power line)
  - -which belongs to cadastral map sheet of 157-1324, located in Banepa Municipality, Kavre District in Nepal


















Surveying the world of tomorrow -

Helsinki Finland 29 May - 2 June 2017

From digitalisation to augmented reality

### Case Area-1 : Araniko Highway




















Surveying the world of tomorrow -

Helsinki Finland 29 May - 2 June 2017

From digitalisation to augmented reality

### Case Area-2, 3: Punyamata River and Chandeshwori Stream












Platinum Sponsors:







Surveying the world of tomorrow -

Helsinki Finland 29 May - 2 June 2017

From digitalisation to augmented reality

### **Case Area-4: High-tension (power line)**




















Surveying the world of tomorrow -

Helsinki Finland 29 May - 2 June 2017

From digitalisation to augmented reality

#### Norms/ Rules of Nepal

S.	Case Issues	Norms		
N.		Local	National	Remarks
17.		Government	Standard	
1	Araniko Highway	22.86 Meters/	25 Meters / 82	From center of
		75 feet	feet	highway
2	Punyamata River	15 Meters		From Bank of River
3	Chandeshori Stream	7 Meters		From Bank of Stream
4	High-tension (Power	17/44	9 Meters/ 30 feet	In between two end
	line) 132kv.	\$110°		power line


















Surveying the world of tomorrow -

Helsinki Finland 29 May - 2 June 2017

From digitalisation to augmented reality

### Case Area-1 : Araniko Highway













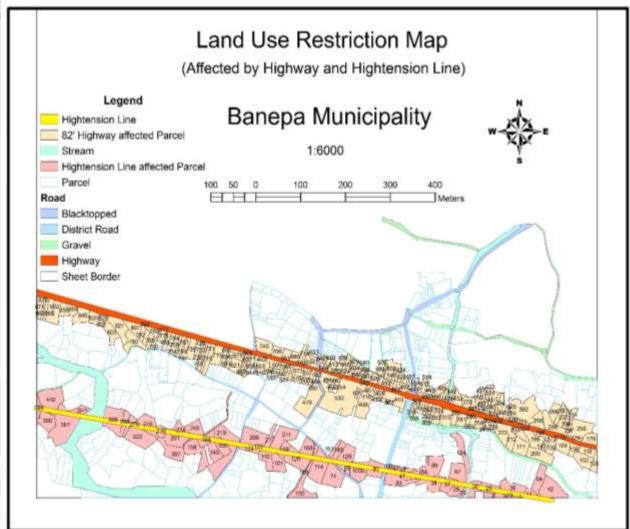






Surveying the world of tomorrow -

Helsinki Finland 29 May - 2 June 2017


















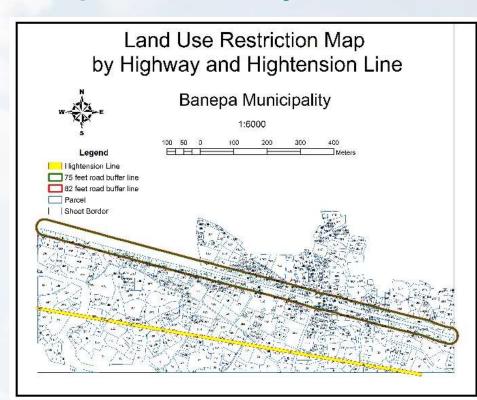


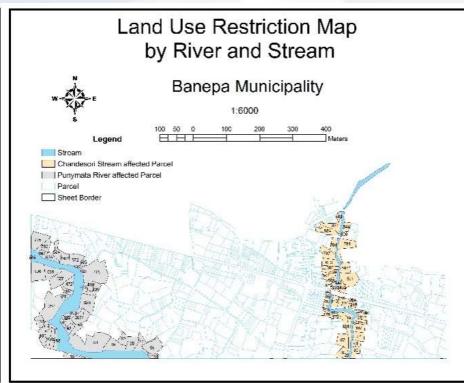
Surveying the world of tomorrow -

Helsinki Finland 29 May - 2 June 2017

From digitalisation to augmented reality

#### Map of Case study area and Themes




















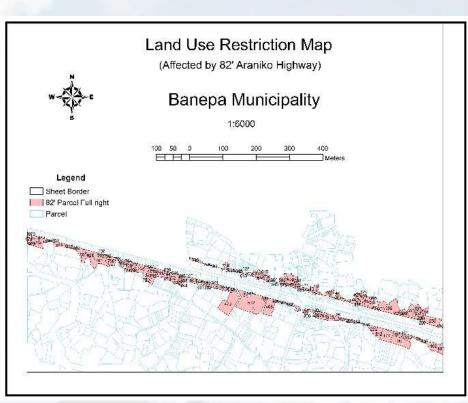


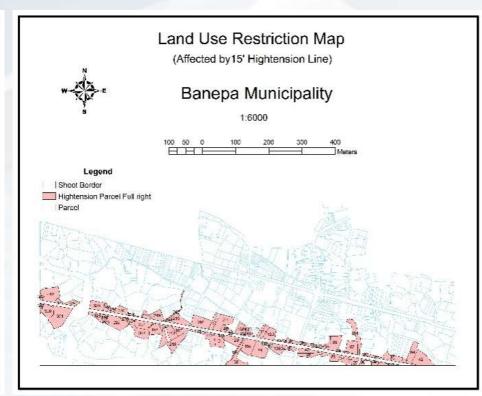
Surveying the world of tomorrow –

Helsinki Finland 29 May - 2 June 2017

From digitalisation to augmented reality

### Restrictions Maps: Araniko Highway and High tension line









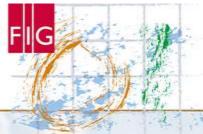










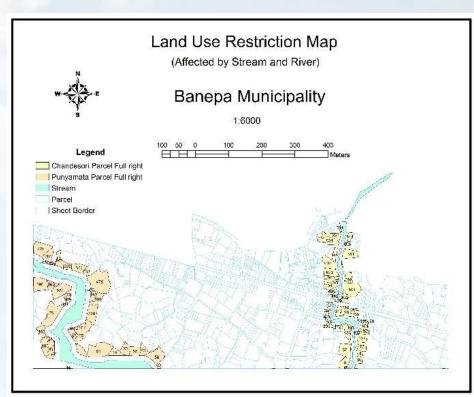


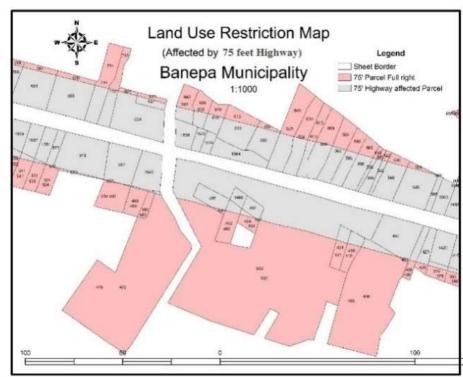
Surveying the world of tomorrow –

Helsinki Finland 29 May - 2 June 2017

From digitalisation to augmented reality

#### Restrictions Maps: River, Stream and Highway


















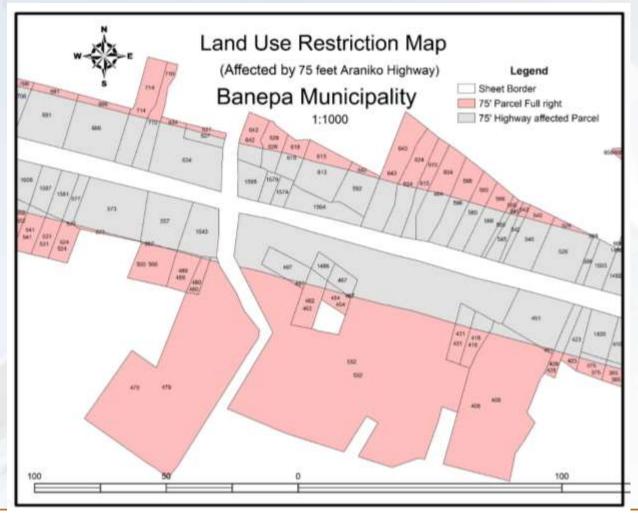




Surveying the world of tomorrow -

Helsinki Finland 29 May - 2 June 2017

From digitalisation to augmented reality




















Surveying the world of tomorrow -

Helsinki Finland 29 May - 2 June 2017

From digitalisation to augmented reality

#### Parcel Area related to 75' Araniko Highway

Parcel FID	Parcel Area		Parcel FID	Parcel Area	
raicei rid	Certificate	Corrected	raiceirid	Certificate	Corrected
102	1034.56	927.42	573	488.31	16.90
105	441.09	385.22	577	76.90	0.07
118	612.42	0.47	580	190.88	73.64
136	480.65	116.01	592	203.50	25.85
139	472.08	371.98	596	248.43	114.00
141	110.11	86.66	598	264.73	144.38
152	104.88	74.98	604	295.23	143.04
159	66.40	39.88	607	482.86	302.13
164	859.07	251.61	608	980.12	951.36
171	1051.42	1051.42	610	109.88	57.48
179	692.30	108.38	613	304.70	97.35
198	1076.06	439.75	615	166.50	91.97
200	1769.11	1474.65	618	130.04	56.15
212	705.59	537.28	621	661.48	651.34
223	1108.40	578.48	624	277.65	145.01
226	116.70	30.75	627	87.61	31.76





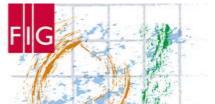






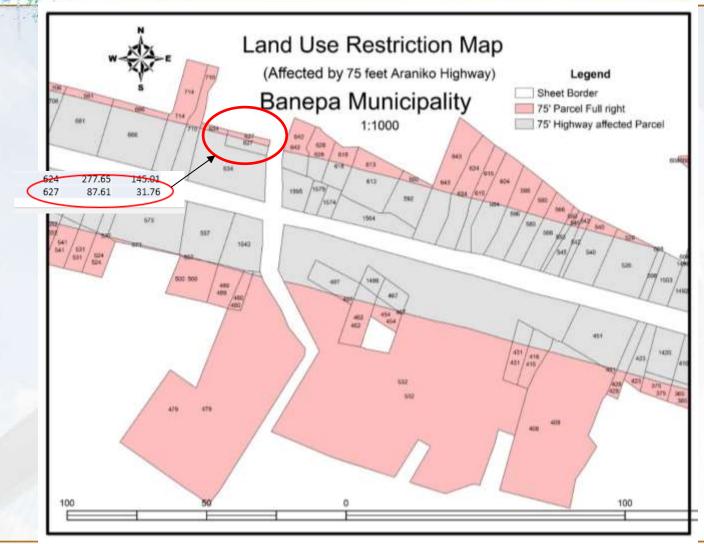






Surveying the world of tomorrow -

Helsinki Finland 29 May - 2 June 2017




















Surveying the world of tomorrow -

Helsinki Finland 29 May - 2 June 2017

From digitalisation to augmented reality

### **Findings: Reality vs Documents**

- Actual Land to Land Certificate
- Assigned RRR to Real RRR
- Owner have full right on parcel in authorized official certificate and map/ documents.
- But actually the certificate and parcel map may differ or wrong with actual situation in case of RRR.
- The provision offered by land certificate of these areas surely variation in area and value.


















Surveying the world of tomorrow -

Helsinki Finland 29 May - 2 June 2017

From digitalisation to augmented reality

### **Findings:**

#### Unclear RRR is creating,

- land disputes, controversy and confusion, which directly affects in land value, land use, land ownership, land taxation and even in land development process.
- That variation on certificate and ground situation is badly governing to right, restriction and responsibility issues.


















Surveying the world of tomorrow –

Helsinki Finland 29 May - 2 June 2017

From digitalisation to augmented reality

#### **Discussion:**

#### Party-RRR- Spatial Unit: Linkage based on LADM

#### **Party**

- Individual person
- Joint person
- Other stake holders
- Communal
- Organization
- Government

#### **RRR**

Right (1): 1.1, 1.2, 1.3....1.n

Restriction (2): 2.1, 2.2, 2.3....2.n

Responsibility (3):

3.1, 3.2, 3.3....3.n

#### **Spatial Unit**

- Parcel Id
- Spatial hierarchy related to Parcel


















Surveying the world of tomorrow -

Helsinki Finland 29 May - 2 June 2017

From digitalisation to augmented reality

### **Discussion: Party-RRR- Spatial Unit**

Douby		Coatial Unit			
Party	Right	Restriction	Responsibilities	Spatial Unit	
<ul><li>Individual</li></ul>	R1.1 Occupy	R2.1 Exclude	R3.1	Parcel ID	
person	R1.2 Use	R2.2 Land use type	Environmental	• Area	
<ul> <li>Joint person</li> </ul>	R1.3 Sell	R2.3 ROW	requisition	• Value	
<ul><li>Other stake</li></ul>	R1.4 Transfer	R2.4 Rule of NEA	R3.2 Pollution	• Use	
holders	R1.5 Mortgage	R2.5 Local act	control	• Spatial	
Communal	R1.6 Compensation	R2.6 Land use zone	R3.3 Disturbance	hierarchy	
<ul> <li>Organization</li> </ul>	R1.7 Easement	R2.7 Subdivision	R3.4 Structures	related to	
• Government	R1.8 Derive income	regulations	for access	parcel	
	R1.9 Purchase	R2.8 Minimum	R3.5		
	R1.10 Grant	parcel size	Construction		
	R1.11 Inherit	R2.n	R3.6 Setbacks		
	R1.12 Develop		R3.n		
	R1.n Land Certificate				


















Surveying the world of tomorrow -

Helsinki Finland 29 May - 2 June 2017

From digitalisation to augmented reality

#### Conclusion

- Clear identification and assigning RRR in land certificate through cadastral system will support to better relation with party to parcel /spatial object.
- Being cadastral system is the foundation of the land administration system, the clear identification, allocation and assignation of RRR can reduce conflict and rise positive aspect.
- It will be the base for sustainable land administration system of country.


















Surveying the world of tomorrow -

Helsinki Finland 29 May - 2 June 2017

From digitalisation to augmented reality

#### Thank You for attention.

Please for your suggestions, comments and questions.













