

# **XXVI FIG CONGRESS**

11 May 2018, İstanbul

Single base RTK solutions obtained individually with Galileo and BeiDou as well as in combination with other fully operational GNSS



Organized by





Main Supporters









Platinum Sponsors

### Outline:

- Introduction
- Current status of the GNSSes
- Real Time Kinematic (RTK)
- Geodetic Network Establishment (CROPOS)
- RTK measurements
  - GNSS receivers & equipment
  - Mission planning
  - Accuracy & Precision estimation
- Conclusions







Main Supporters











### Introduction:

- Real Time Kinematic: Single-base & Networked
- GPS & GLONASS: Fully Operational GNSSes
- Galileo & Beidou: still under construction
- In 2006 some leading manufacturers (Leica, Topcon, Trimble) started a production of receivers with a capability of tracking Galileo (GIOVE) satellites
- Today, almost all recently produced GNSS receivers support a tracking of Galileo (GAL) and BeiDou (BEI) satellites
- A possibility and feasibility of GAL and BEI systems for single-base RTK positioning has been tested (assessed) and presented

















6-11 May 2018, İstanbul



- GPS (first launch in 1978; FOC in 1995)
  - 31 satellites (12 Block IIR, 7 Block IIR-M, 12 Block F)
  - CDMA (L1, L2, L5); next generation Block III (L1C)
- GLONASS (first launch in 1982; FOC in 1996, again in 2011)
  - 23 satellites (GLONASS-M, GLONASS-K)
  - FDMA (CDMA on GLONASS-K)

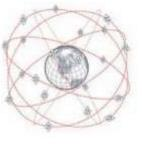


- 6 Orbital Planes
- 24 Satellites + Spare
- 55° Inclination Angle
- Altitude 20,200 km



#### GLONASS

- 3 Orbital Planes
- 21 Satellites + 3 Spares
- 64.8° Inclination Angle
- Altitude 19,100 km

























### **Current status of GNSSes:**

- GALILEO (first launch in 2005; 2008 (GIOVE A&B);
  - FOC started in 2014 expected to be completed by 2020)
  - 22 satellites (14 usable, 2 testing, 4 under commissioning, 2 not usable/available)
- BeiDou
  - 28 satellites (15 included in operational constellation (Beidou-2); 13 not included in operational constellation (BeiDou-3)
  - FOC by 2020 (5 GEO, 3 IGSO, 27 MEO)





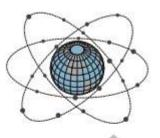








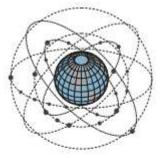




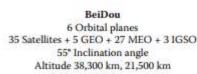



Galileo 3 Orbital planes 27 Satellites + 3 spares 56° Inclination angle Altitude 23,222 km





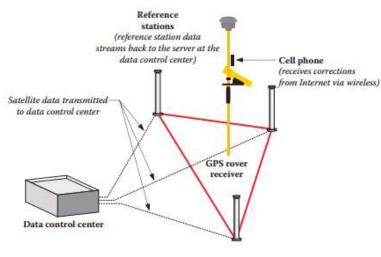






## Real Time Kinematic (RTK):

- Single base RTK (10-20 km for rapid and reliable ambiguity resolution)
  - TTFA depends on a distance-dependent biases (iono, tropo, orbit) Reference
- Network RTK (distance-dependent biases are modelled)
  - **CROPOS**



Van Sickle (2015)





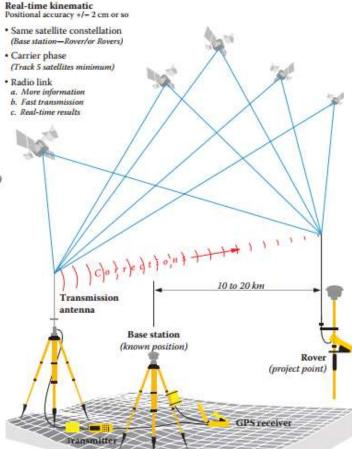












## CROatian Position System (CROPOS):

- 33 national GNSS stations + 18 GNSS station from neighbouring networks
- $\sim 70 \text{ km}$
- established in 12/2008
- DPS, Highly Precise Positiong Service (HPPS); Geodetic Precise Positiong Sservice (GPPS)
- VRS concept implementing Trimble's solution
- **Currenty CROPOS supports GPS and GLONASS** observations
- GPPS was used for geodetic network establishment















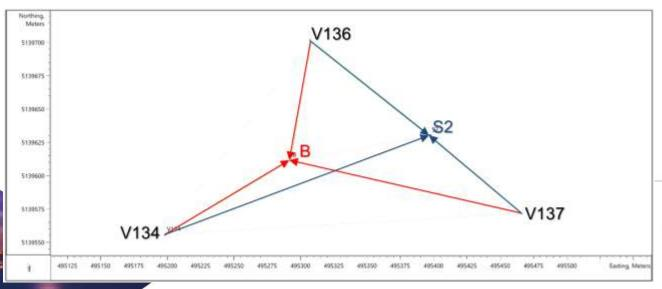






## Geodetic Network and Static GNSS observations:

- 6 stations (S1, P1, P2, P3, **S2**, **B**)
- Static observations at S2 and B for 44 min
- CROPOS GPPS (Rinex 3.02): 3 VRS
- Topcon Magnet Office Tools
- (E, N, h)
- $\sigma(E) = 3 \text{ mm}; \ \sigma(N) = 3 \text{ mm}; \ \sigma(h) = 6 \text{ mm}$





Topcon Hiper SR (station S2) & Hiper HR (station B)



## MBRACING OUR SMART WORLD WHERE THE CONTINENTS CONNECT: ENHANCING THE GEOSPATIAL MATURITY OF SOCIETIES 6. 11 May 2018 Interpret

6-11 May 2018, İstanbul



- GNSS receivers (base & rover) with a capability of tracking and positioning using GALILEO and BeiDou satellites
- Tracking vs. Positioning
- 2x Topcon Hiper HR (452 channels)
- FC-5000 controller with installed TRU
- Topcon Receiver Utility (TRU)
- Single-base RTK
- Topcon's LongLink















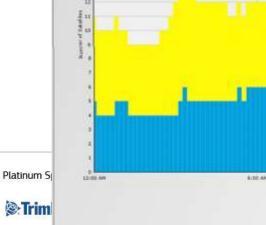






## **GNSS** planning

- **GNSS Planning Online tool** http://www.trimble.com/GNSSPlanningOnline
- 2x Topcon Hiper HR receiver were available for two consecutive days: August 23<sup>th</sup> and 24<sup>th</sup> 2017.
- Planning has involved Galileo and BeiDou satellites only
- GPS (visible 8-12 SV)
- GLONASS (visible 6-10 SV)



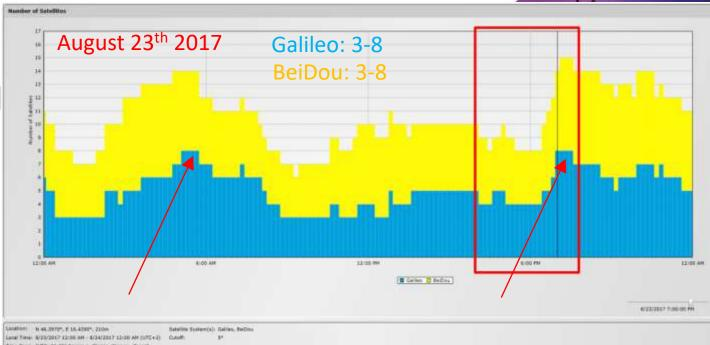


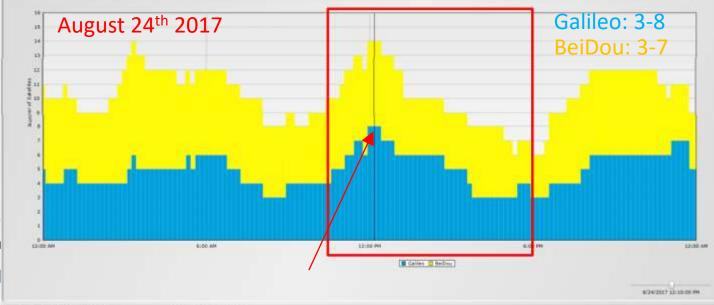
















## RTK positioning:

- August 23<sup>th</sup> and 24<sup>th</sup> 2017
- Static observations  $\rightarrow$  accuracy assessment
- Two consecutive days  $\rightarrow$  precision assessment
- Base GNSS receiver set up on tripod
- Rover GNSS receiver on the range pole
- Base receiver started by TRU running on FC-5000 controller (set to track all visible and available satellites);

RTCM 3.02 via LongLing Bluetooth connection

#### 13 different satellite system combinations:

- 1. GPS+GLO+GAL+BEI (GGGB)
- 2. GPS+GLO+GAL (GPS.GLO.GAL)
- 3. GPS+GLO+BEI (GPS.GLO.BEI)
- 4. GPS+GAL+BEI (GPS.GAL.BEI)
- 5. GLO+GAL+BEI (GLO.GAL.BEI)
- 6. GPS+GLO (GPS.GLO)
- 7. GPS+BEI (GPS.BEI)
- 8. GPS+GAL (GPS.GAL)
- 9. GLO+BEI (GLO.BEI)
- 10.GLO+GAL (GLO.GAL)
- 11.GAL+BEI (GAL.BEI)
- 12.GAL only (GAL)
- 13.BEI only (BEI)





















#### RTK measurement results:

- The photos were systematically named and stored, taking care about GNSS constellation combination
- Ellipsoidal coordinates along with the PDOP, HRMS, VRMS were typed in Excell spreadsheet
- The most vulnerable step → special attention was paid including multiple checks
- $(\varphi, \lambda, h) \rightarrow Magnet Office Tools \rightarrow (E, N, h)$
- Accuracy and Precision estimation enabled

















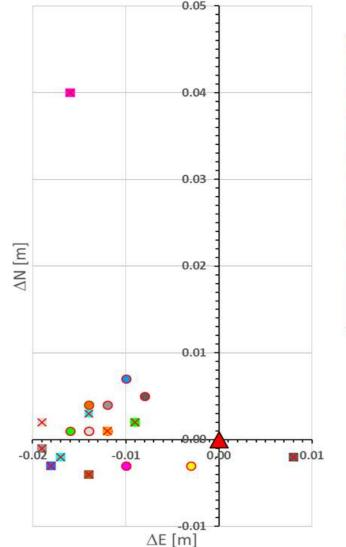




## RTK accuracy estimation (2D):

- Static observations (B, S2)
- $\Lambda$  = Measured Reference
- August 23<sup>th</sup> 2017 (all combination provided a FIXED solution)
  - (2D): 4 to 16 mm (AVE 13 mm)
- August 24<sup>th</sup> 2017 (BEI only combination with Autonomuous solution)
  - (2D): 8 to 43 mm (AVE 17 mm)

RTK results ( $\Delta E$ ,  $\Delta N$ ) obtained with different GNSS combinations (23<sup>th</sup> (1) and 24<sup>th</sup> (2) August 2017)















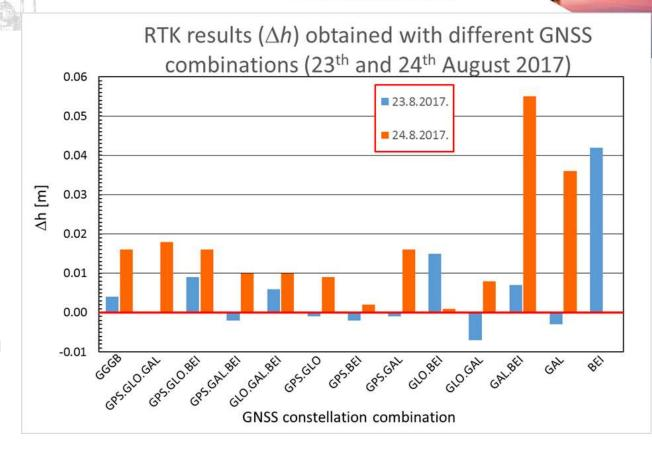






## RTK accuracy estimation (h):

- Static observations (B, S2)
- $\Lambda$  = Measured Reference
- August 23<sup>th</sup> 2017 (all combination provided a FIXED solution) (h): -7 mm to 42 mm (RMS 13 mm)
- August 24<sup>th</sup> 2017 (BEI only combination with Autonomuous solution) (h): 1 mm to 55 mm (RMS 22 mm)























## RTK precision estimation (23th vs 24th August):

- Each GNSS constellation combination results are compared among two consecutive days of observation
- 2D: 0 to 43 mm (RMS 14 mm) largest differences obtained from GAL only (43 mm) and GAL.BEI combination (17 mm)
- $\Delta h$ : -14 mm to +48 mm (RMS: 21 mm) largest differences obtained from GAL.BEI (48 mm) and GAL only (39 mm)
- CONCLUSION: combinations including at least on fully operational GNSS (GPS or GLONASS) can provide consecutive results within 2 cm



















## **CONCLUSIONS:**

- Single base RTK results obtained with 13 GNSS constellation combinations
- Individual and joint combinations consisting of observation data of systems under construction (Galileo and BeiDou)
- Exclusion of GPS observations from RTK solution (enabling individual solutions)
  has been carried out by TRU SW running on field controller
- Planning tool has pointed out optimal time windows allowing individual (GAL, BEI) solutions
- For reliable RTK positioning results (2 cm (2D) & (h)) the usage of at least one fully operational GNSS is needed
- Results obtained with few constellations (3 or 4) haven't shown a significant improvement in terms of accuracy and precision.

















### **REMARK:**

 This paper has been compiled from the students' publication rewarded with the Dean's Awards of the Faculty of Geodesy for the academic year 2016/2017.

















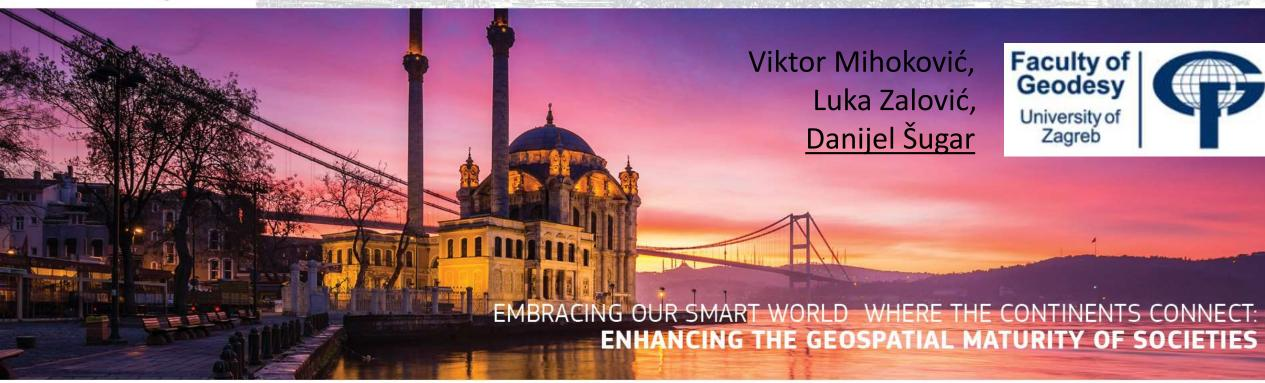




## **XXVI FIG CONGRESS**

6-11 May 2018, İstanbul

Single base RTK solutions obtained individually with Galileo and BeiDou as well as in combination with other fully operational GNSS



Organized by



TIBES.

Main Supporters



Platinum Sponsors





