























6-11 May 2018 ISTANBUL

EMBRACING OUR SMART WORLD WHERE THE CONTINENTS CONNECT:

ENHANCING THE GEOSPATIAL MATURITY OF SOCIETIES

INTRODUCTION

- Land resource is finite; vs. increasing human demand on land
- Development on land resources will become more intense
- Need to establish 3D multi-layered land ownership to facilitate overlapping developments under or above existing structures
- Propose legislation for 3D air space title in Malaysia

















6-11 May 2018 ISTANBUL

EMBRACING OUR SMART WORLD WHERE THE CONTINENTS CONNECT:

ENHANCING THE GEOSPATIAL MATURITY OF SOCIETIES

Gate Tower Building Osaka, Japan

http://forum.skyscraperpage.co m/showthread.php?t=151423





6-11 May 2018 ISTANBUL

EMBRACING OUR SMART WORLD WHERE THE CONTINENTS CONNECT:

ENHANCING THE GEOSPATIAL MATURITY OF SOCIETIES



The Hangover: Cantilevered Buildings of New York

http://cdn.archinect.net/images/650x/a8/a 87156746965e9d06a32fc9d4d4585c4.jpg















FIG XXVI FIG Congress 2018 6-11 May 2018 ISTANBUL

ENHANCING THE GEOSPATIAL MATURITY OF SOCIETIES

Unilever Building in Rotterdam, The Netherlands. Unilever was not permitted to tear down the traditional Dutch architecture so they built up and over it. https://c1.staticflickr.com/3/2129/1541194486_ca07c2ad75_z.jpg?zz=1

EMBRACING OUR SMART WORLD WHERE THE CONTINENTS CONNECT:

























6-11 May 2018 ISTANBUL

EMBRACING OUR SMART WORLD WHERE THE CONTINENTS CONNECT:

ENHANCING THE GEOSPATIAL MATURITY OF SOCIETIES

OBJECTIVES

- Propose legislation for 3D air space title in Malaysia
- Introduce a new Part Five (B) to the **National Land Code**
- Serve as starting point for deliberation















6-11 May 2018 ISTANBUL

EMBRACING OUR SMART WORLD WHERE THE CONTINENTS CONNECT:

ENHANCING THE GEOSPATIAL MATURITY OF SOCIETIES

CURRENT SCENARIO

- 3D underground title introduced in 1990
- Part Five (A) inserted into the National Land Code
- Currently, there are 3 types of land titles in Malaysia:
 - Traditional or "normal" land lot
 - Strata parcel in a fully built-up environment, which is 2D based with height definition
 - Stratum lot, which is 3D (volumetric) based for underground land only















NEGERI JOHOR

DAERAH JOHOR BAHRU

BANDAR JOHOR BAHRU

LOT 46168 - 46170

SKALA 1 1000

+91 DWX PUBLIANI - 2006

Fiel Pay Foron PEMB-97/94

Lembar Plawa, 66 C 8/3

Ж 3592 M 791, 196 A Ж 3599 M 796

ac area

Topo, 196 505 6550 to be seen and the see determ of bearing here. The see of the see of

Saya berranggangawab asas salah berutiya usuran in

Between II terdalon April 30 DE

MAT

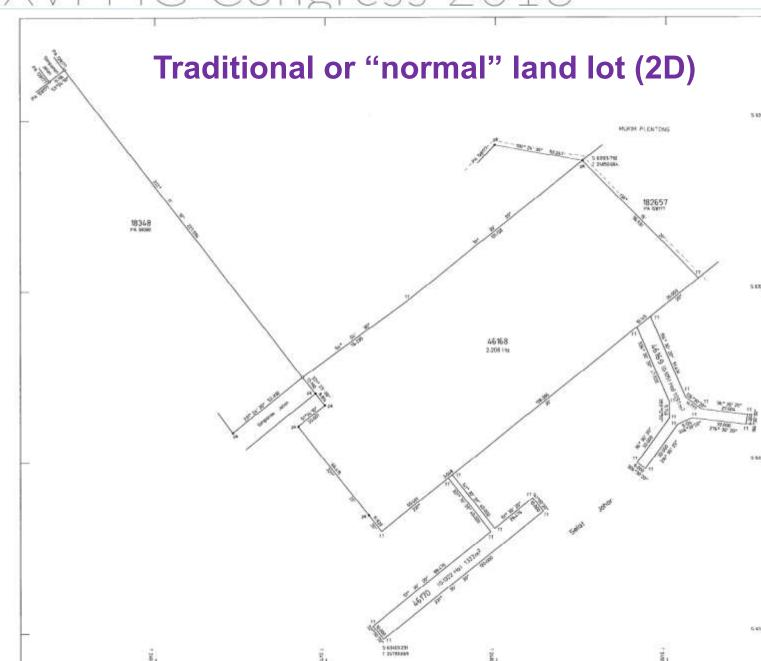
benefited Tarock Young Objects (It Showed) State 478

Otobickers sigh

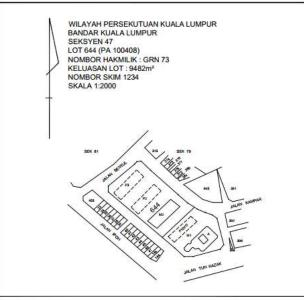
WW 2.7.2008

| Junamee by Dallar | | Personal User day Peterson

PA 128176







seorang Juruukur Tanah yang dilesenkan di bawah Akta Juruukur Tanah Berlesen 1958 [Akta 458], memperakui bahawa pengukuran dari mana pelan ini telah disediakan, telah dijalankan dan ditanda di atas tanah oleh saya atau di bawah arahan saya sendiri secara langsung di lapangan semata-mata mengikut Peraturan-peraturan Juruukur Tanah Berlesen, dan bahawa pelan ini secara tepat mewakili pengukuran yang telah disempurnakan pada haribulan .

Bahawa saya bertanggungjawab sepenuhnya ke atas salah betulnya ukuran ini.

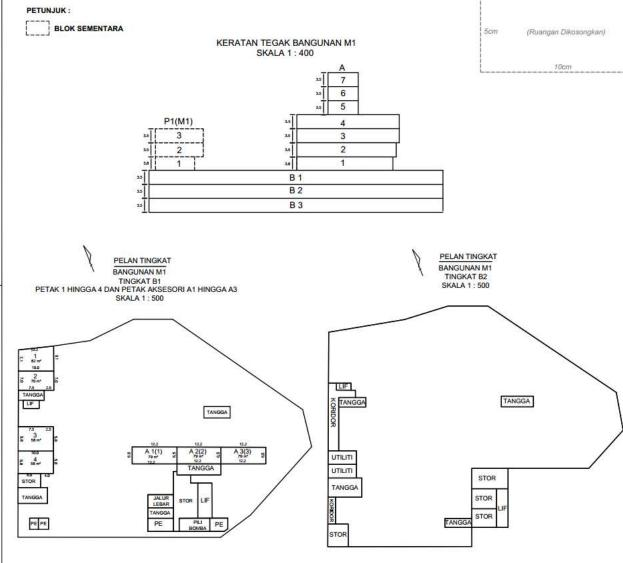
haribulan

Juruukur Tanah yang dilesenkan di bawah Akta 458

FAIL UKUR PUBLWP 90 2015 FAIL PTG WP 6/2345/15 LEMBAR PIAWAI 85-B BK 2005

DILULUSKAN OLEH:

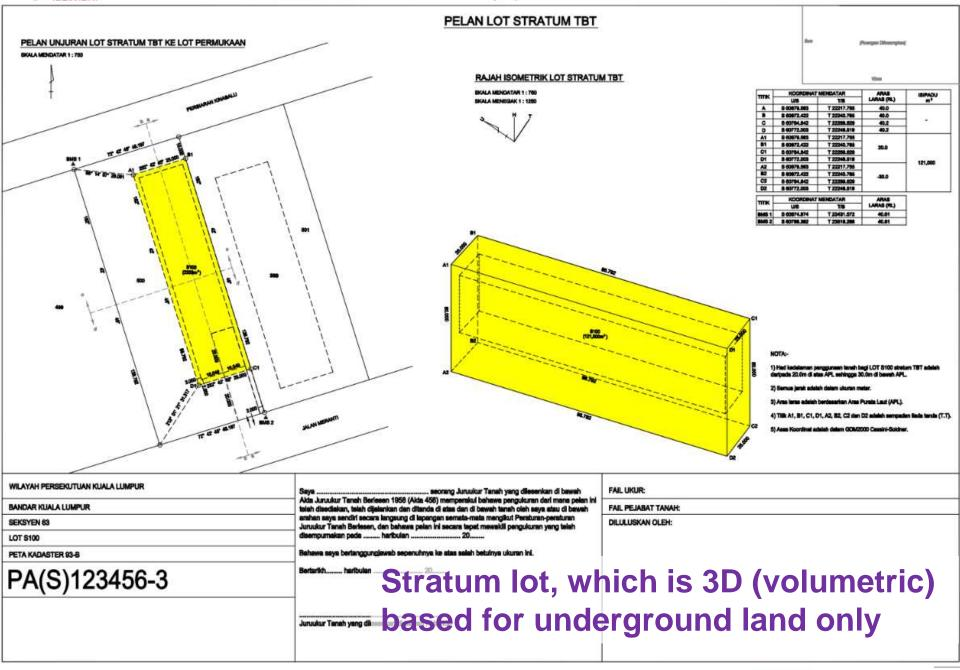
TANGGA JALUR TANGGA PE PE STOR Strata parcel, which is 2D based with height definition



PA(B) 123451-01

FIG 2018

XXVI FIG Congress 2018





6-11 May 2018 ISTANBUL

EMBRACING OUR SMART WORLD WHERE THE CONTINENTS CONNECT:

ENHANCING THE GEOSPATIAL MATURITY OF SOCIETIES

THE 3D CADASTRE CONCEPT

- 3D parcel having limitations in 3 dimensions duly registered with 3Rs
- 3D parcel may extend from a specified level and as far into the ground defined by its depth or upwards into the air define by its height













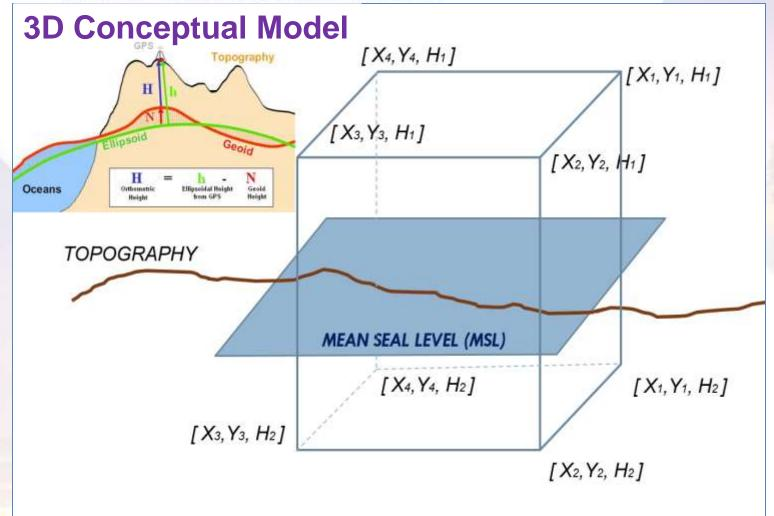
FIG 2018 ISTANBUL

XXVI FIG Congress 2018

6-11 May 2018 ISTANBUL

EMBRACING OUR SMART WORLD WHERE THE CONTINENTS CONNECT:

ENHANCING THE GEOSPATIAL MATURITY OF SOCIETIES

















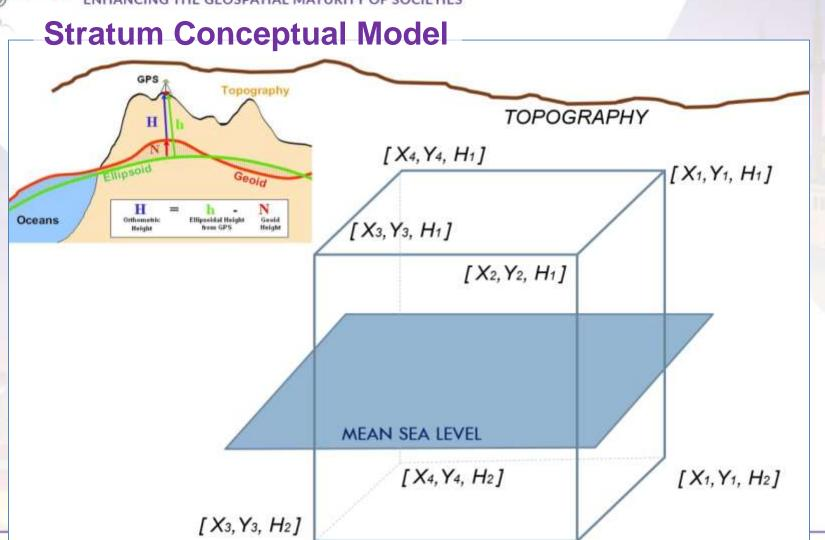




6-11 May 2018 ISTANBUL

EMBRACING OUR SMART WORLD WHERE THE CONTINENTS CONNECT:

ENHANCING THE GEOSPATIAL MATURITY OF SOCIETIES





ORGANIS









[X2, Y2, H2]



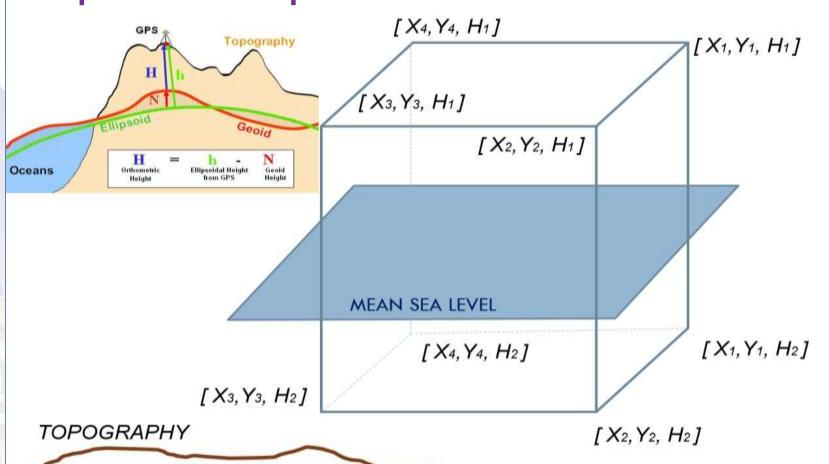


6-11 May 2018 ISTANBUL

EMBRACING OUR SMART WORLD WHERE THE CONTINENTS CONNECT:

ENHANCING THE GEOSPATIAL MATURITY OF SOCIETIES





ORGAN















6-11 May 2018 ISTANBUL

EMBRACING OUR SMART WORLD WHERE THE CONTINENTS CONNECT:

ENHANCING THE GEOSPATIAL MATURITY OF SOCIETIES

Potential Application for Spatium Title

Spatium Lot only covers the airspace within a specified height, thereby allowing the surface land owner to own and utilise the space above and below the viaduct structures.

ORGANISED BY





MAIN SUPPORTERS





PLATINUM SPONSORS

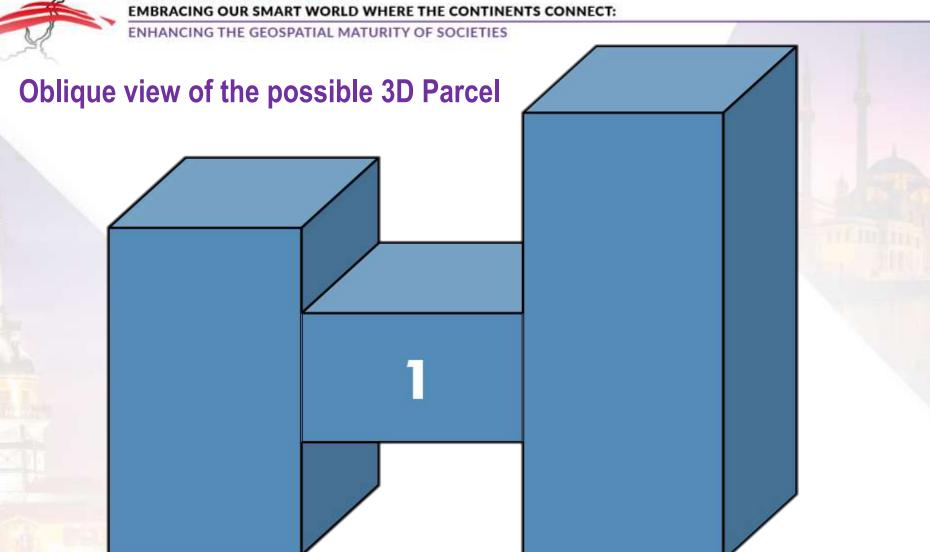








FIG 2018 STANBUL 6-11 May 2018 ISTANBUL EMBRACING OUR SMART WORLD WHERE THE CONTINENTS CONNECT: ENHANCING THE GEOSPATIAL MATURITY OF SOCIETIES























6-11 May 2018 ISTANBUL

EMBRACING OUR SMART WORLD WHERE THE CONTINENTS CONNECT:

Cross section of the 3D Parcel











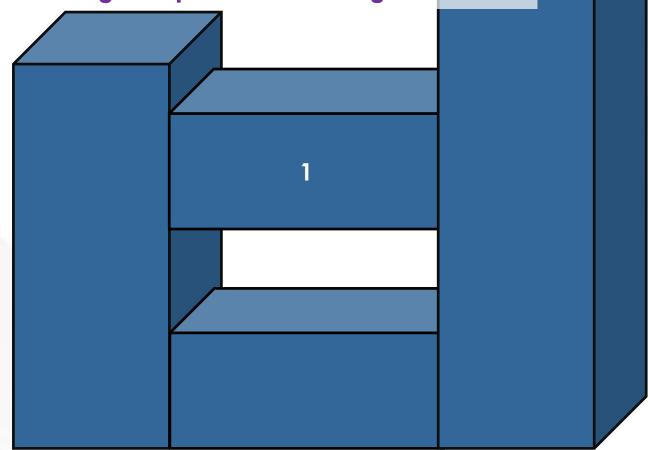








FIG 2018 6-11 May 2018 ISTANBUL EMBRACING OUR SMART WORLD WHERE THE CONTINENTS CONNECT: ENHANCING THE GEOSPATIAL MATURITY OF SOCIETIES 3D Parcel covering air space and underground land




















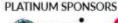




















6-11 May 2018 ISTANBUL

EMBRACING OUR SMART WORLD WHERE THE CONTINENTS CONNECT:

ENHANCING THE GEOSPATIAL MATURITY OF SOCIETIES

RECENT DEVELOPMENTS ON STRATUM MATTERS

- Recent amendments to National Land Code and Land Acquisition Act 1960 came into force on 1 December 2017
- Allows for compulsory acquisition of a stratum or 3D lot of underground land
- Facilitated by various national infrastructure projects, such as the Kuala Lumpur – Singapore High Speed Rail, the East Cost Rail Link and the Klang Valley Mass Rapid Transit
- Early 1977, JUPEM took steps to prepare for a vertical control network
- Precise Levelling Network completed in 1999
- Peninsular Malaysia Geodetic Vertical Datum based on 10-year tidal observation (1984-93)















6-11 May 2018 ISTANBUL

EMBRACING OUR SMART WORLD WHERE THE CONTINENTS CONNECT:

ENHANCING THE GEOSPATIAL MATURITY OF SOCIETIES

THE PROPOSED LEGISLATION

- Missing pieces to solve the 3D Cadastre jigsaw puzzle
 - disposal of air space as spatium lot
 - disposal of surface land with height and depth limitations
- 3D volumetric lot may consist wholly of air space, or air space and land, or possibly underground land which may take any shape or geometrically known as polyhedron













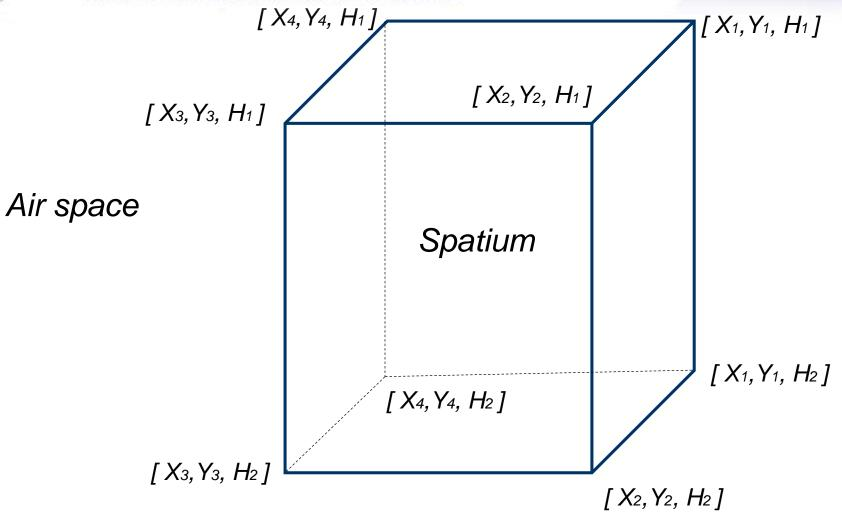
2018 ISTANBUL

XXVI FIG Congress 2018

6-11 May 2018 ISTANBUL

EMBRACING OUR SMART WORLD WHERE THE CONTINENTS CONNECT:

ENHANCING THE GEOSPATIAL MATURITY OF SOCIETIES



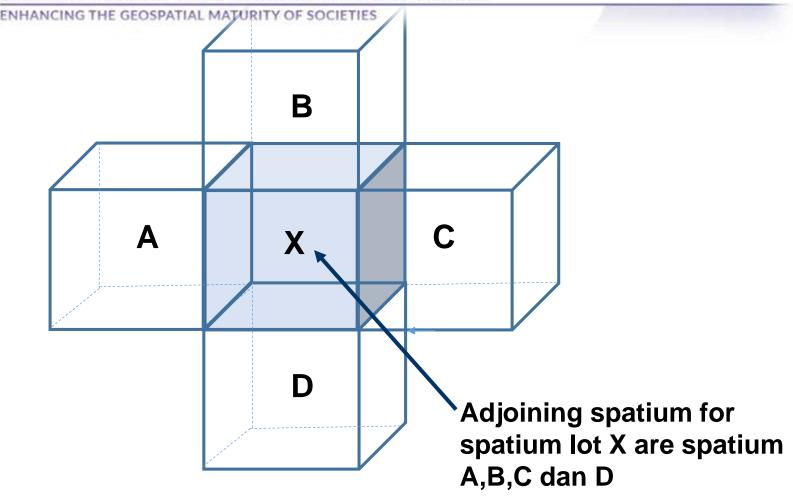
Surface land

2018 ISTANBUL

XXVI FIG Congress 2018

6-11 May 2018 ISTANBUL

EMBRACING OUR SMART WORLD WHERE THE CONTINENTS CONNECT:



Surface land



6-11 May 2018 ISTANBUL

EMBRACING OUR SMART WORLD WHERE THE CONTINENTS CONNECT:

ENHANCING THE GEOSPATIAL MATURITY OF SOCIETIES

THANK YOU









