



11–15 SEPTEMBER 2022 Warsaw, Poland



**FIG Education and Academic Community** 

United Nations Committee of Experts on Global Geospatial Information Management: Americas (UN-GGIM: Americas)

Dra. Ing.Agrim. Rosario Casanova – casanova@fing.edu.uy

Senior Lecturer in Geomatics, Land Surveying Institute, Faculty of Engineering, Universidad de la República.

Chair Academic Network Americas of UN-GGIM.

Vice-president of Asociación de Agrimensores del Uruguay.











# XXVII FIG CONGRESS 11–15 SEPTEMBER 2022 Warsaw, Poland

#### **Comments about:**

- Academic Network UN-GGIM: Americas
- Activities- Surveys
- Comments from national members: 12 Session of UN-GGIM
- Some first ideas of how Commission 2 and FIG contribute













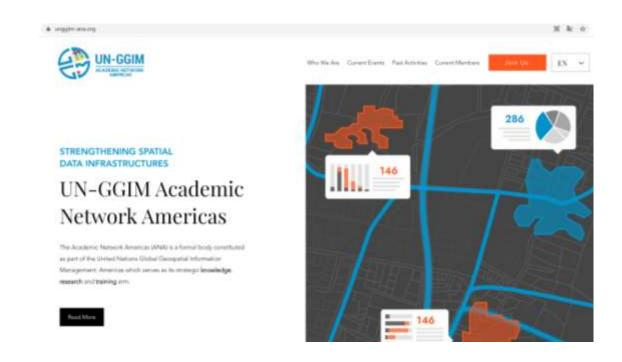
11–15 SEPTEMBER 2022 Warsaw, Poland

Volunteering for the future – Geospatial excellence for a better living



#### **ACADEMIC NETWORK UN-GGIM**

















# XXVII FIG CONGRESS 11–15 SEPTEMBER 2022 Warsaw, Poland

Volunteering for the future – Geospatial excellence for a better living

#### Some functions of ANA:

#### a) Provide:

- a) academic advice geospatial information management.
- coordination and dialogue forum for academics and researchers activities related to the competencies and qualifications needed for the administration, management, and use of geospatial information.
- b) <u>Undertake activities that foster collaboration</u> amongst universities and research centers addressing common research topics and overarching trends.
- c) Elaborate <u>academic strategies</u> according to the UN-GGIM Americas Plan of Action.
- d) <u>Identify the challenges and opportunities</u> can promote inclusion and development based on an academic response.













11–15 SEPTEMBER 2022 Warsaw, Poland

Volunteering for the future – Geospatial excellence for a better living

#### Working Plan UN-GGIM: Americas: 2021- 2025

Current Group	New Denomination
Integration of Statistical and Geospatial Information	WG on Global Statistical and Geospatial Framework(GSGF)
Geospatial Data Infrastructure	WG on Integrated Geospatial Information Framework (IGIF)
Disasters	WG on Strategic Framework for Geospatial Information and Services for Disasters (GISD)
Geodesy	WG on Geodetic Reference Frame for the Americas (GRFA)














11-15 SEPTEMBER 2022 Warsaw, Poland

Volunteering for the future – Geospatial excellence for a better living

#### **Activities:**

#### **Books- Articles**



Book

COVID-19 Pandemic, Geospatial Information, and Community Resilience

Global Applications and Lessons

By Abbas Rajabifard, Greg Foliente, Daniel Paez













Cubo de datos: Distintas

Date Cube: Different tools for

herramientas para cada necesidad



# XXVII FIG CONGRESS

11-15 SEPTEMBER 2022 Warsaw, Poland

Ethics in Geographic

Information

Volunteering for the future -Geospatial excellence for a better living

#### Webinars - Workshop - eLearning

**BEB VIRTUAL SYMPOSIUM 2021** 



BARRAGE

Date: 5 October 2021

1000 AM - 1200 PM (Needed & Tobugo tire)



Mrs. racqueline deCosts - Land information Council lamaics Dr. Michael Satherland - The University of the West Iroles.

Ms. Sendre Surner - National Geographic Certified Educator

Education in the Ethical Use of

GIS and Spetial Data







Dr. Silbum Clarks - Spatial Innovision Limited Ms. Khadija Surer - kodependunt GS Comulant 🕪 Instituto Geográfico Agustin Codazzi - 🕳 🐧 (VipacColom... - 8 p.t.) ₩Revive la #SemanaGeomática2022 y la firma de la carta de DDM/Academic Notwork Intención con la Pdta, de INUN GGIM, ANA, Rosario Casanova. est-Ghause - World Geogganial Information Couwarre - Tombolo Mapo & Design

ectivities of the Working Group on Emboracental

Judges

use the Earth Distensitions (ED) amobite to year

El objetivo de estas alianzas internacionales es generar lazos. aportar a la visión y al infarcambio regional de conocimientos para.



UN-GGIM ANA OUN COOK ANA - 2 mgs. Nucertra presidents Dra. Ing. Agrire. (In September participa en el swarto de FLINOCEVATE con una conferencia autore la ética de dutre geompociales. sal cono ex la 12,º session de MUNICION





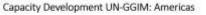




Ciclo de webinarios

«Enseñanza sobre uso ético de los datos geográficos»





Rosario Casanova, Chair Academic Network UN GGIM: Américas

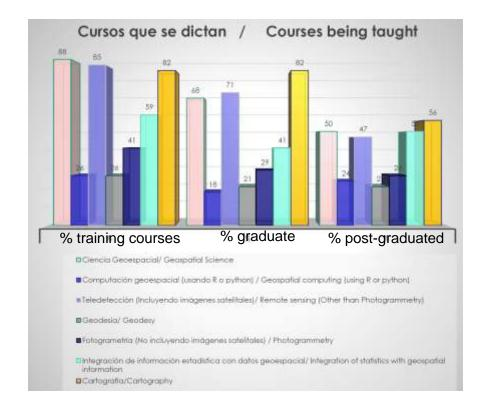




11–15 SEPTEMBER 2022 Warsaw, Poland

Volunteering for the future – Geospatial excellence for a better living

#### Survey of offers of courses regarding GI











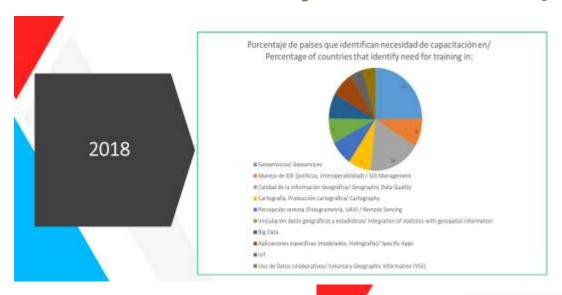





11-15 SEPTEMBER 2022 Warsaw, Poland

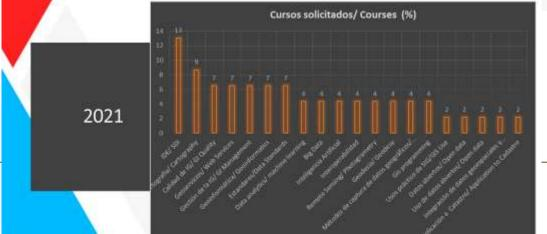
Volunteering for the future – Geospatial excellence for a better living

#### Survey of needs on capacity courses country members





















11-15 SEPTEMBER 2022 Warsaw, Poland

Volunteering for the future Geospatial excellence for a better living

\* EL

Surveys: ethical use of geospatial data (2021 – 2022)

#### Americas: national members and academia

**Existence of National** regulation

9 questions – 16 responses-national members

**Existence of Education** 

8 questions – 90 responses

Europe: academia

**Existence of** Education

8 questions – 40 responses













Volunteering for the future – Geospatial excellence for a better living

11-15 SEPTEMBER 2022 Warsaw, Poland

#### Survey of status of ethics issues in the use of GI state members

**Questions: regulation** 



- 69%: the ethical use of data is not controlled by regulations; norms exist as an orientation.
- 54%: there are no federal or state regulations that penalize the inappropriate use of location data.
- □ 77%: government institutions or agencies <u>do not have standards on the ethical</u> <u>use of geospatial data.</u>





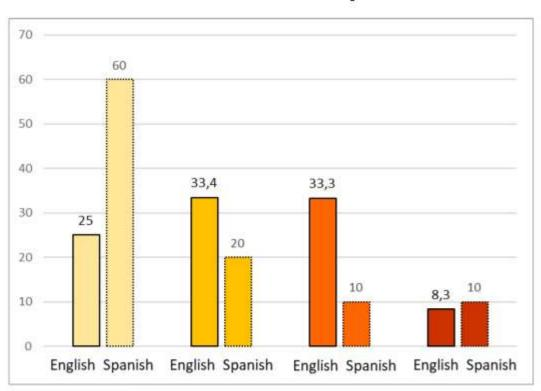




#### SMART SURVEYORS FOR LAND AND WATER MANAGEMENT CHALLENGES IN A NEW REALITY



### How do you include this thematic?



I Include the topic in brief general comments but do not allocate a specific time or embed in another topic or lesson.

I Include the topic as an activity, lesson or discussion embedded within another topic or lesson in the course.

I allocate specific time and space in the syllabus to specifically address ethics.

I teach an entire course on ethics.































11-15 SEPTEMBER 2022 Warsaw, Poland

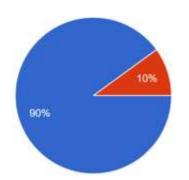
Si

No

Volunteering for the future -Geospatial excellence for a better living

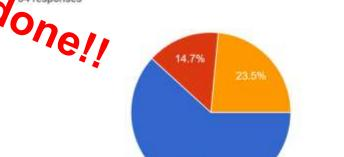
#### Including in the future...

Are you considering including a discussion of ethics in your course in the future? 50 responses





Are you considering including a discussion of ethics in your course in the future?



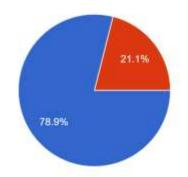
61.8%



Está considerando incluir la discusión de la ética en cursos futuros? 38 responses

No

#### **America**



### Europe















11-15 SEPTEMBER 2022 Warsaw, Poland

Volunteering for the future – Geospatial excellence for a better living

#### **Integrated Geospatial Information Framework (IGIF)**

Strategic Pathway 8

#### **Capacity and Education**

This **strategic pathway** establishes enduring capacity development and education programs so that the value and benefits of integrated geospatial information management is sustained for the longer term.

The **objective** is to raise awareness, build and strengthen knowledge, competencies, skills, instincts, processes, resources, and innovative entrepreneurship for organizations, communities and individuals to utilize geospatial information to the fullest, including government capacities and capabilities for capturing, sharing and integrating geospatial information, for evidence based decision-making and effective service delivery.

https://ggim.un.org/IGIF/



#### The four elements are:

- Awareness raises, advocates and promotes the principles, values, needs and benefits of geospatial information via techniques including 'contact' courses, online courses, and outreach programs involving different interest groups, communities and individuals.
- Formal Education offers sound foundation in topics important to understanding concepts of geography and geographic science; imparts knowledge, science and technology, and develops competencies, skills and instincts in geospatial information management and its application.
- Professional Training offers intensive, up-skilling and hands-on experience, and promotes lifelong learning and development needed to sustain geospatial information management. Aids the adoption, adaptation and embracing of new and emerging paradigms, technologies and methods, bringing enduring benefits to a geospatial information organization.
- Entrepreneurship encourages capacity through innovative and creative applications, design and launch of start-ups, and operating new business ventures that are critical to vibrant and growing digital economies underpinned by geospatial information.













11-15 SEPTEMBER 2022 Warsaw, Poland

Volunteering for the future – Geospatial excellence for a better living

# Some comments from national members of UN-GGIM Americas, 12 session of the UN-GGIM, August 2022.

- Share conceptual and practical experiences- Network- communities connected.
- Formation/training of technicians/professionals in the subject.
- Technologies are converting technicians trained by vendor companies but there is a lack of academic-based technical training.
- Human resources qualified in GIS.
- Leverage synergies and knowledge given the reduced budgets, therefore cooperation for capacity building is essential.
- Continuing education.

"The importance of professional education, continuing professional development, and training as a "life-long" learning approach throughout a whole career"













# XXVII FIG CONGRESS 11–15 SEPTEMBER 2022 Warsaw, Poland

Volunteering for the future – Geospatial excellence for a better living

#### How Comm 2 (and FIG more broadly) links to the academic groups:

- Identify demands and needs on education around the world:
  - regions with common needs
  - groups with less access to education (indigenous, women, etc.)
- Network of Academic Institutions of Surveying around the world: curricula and courses offered
- Inventory of:
  - curricula in Surveying
  - offers of education/ training courses: Hub of courses in GI around the world: Academic Network UN-GGIM

Make an efficiently use of resources/ideas/knowledge around the world

#### FIG Academy?

- Create an international academic "center" Microcredentials?
- Certificate courses/ training permanent courses? As mínimum credits per year?













11–15 SEPTEMBER 2022 Warsaw, Poland Volunteering for the future – Geospatial excellence for a better living

### Thank you - Gracias









