

#### Evaluating Digital Elevation Models: A Comparison of Terrestrial, UAV, Satellite, and Airborne Sources in District Six, Cape Town

Thabani Thuse, PhD (Candidate) Department of Civil Engineering and Geomatics Cape Peninsula University of Technology Cape Town, South Africa

> Co-authors: Dr. Kevin Musungu (CPUT) Prof. Patroba Odera (UCT)



ORGANISED BY FIG Geospatial Council of Australia

PLATINUM SPONSORS







Brisbane,



Council of Australia

alia 6–10 April

hone Not Include





Collaboration, Innovation and Resilience: Championing a Digital Generation

# **Presentation Outline**

- Introduction
  Research Background
- ✤ Methodology

□Flow and design

Study Area

Traditional ground survey

UAV survey

Ancillary data (Satellite and airborne data)

- Results
- Analysis and discussions
- Conclusions



PLATINUM SPONSORS





CHCNAV









Collaboration, Innovation and Resilience: Championing a Digital Generation

## **Research Background**

- Digital Elevation Models (DEMs) serve as vital tools across various fields such as urban planning, environmental oversight, hydrology, and disaster response. As cities expand and evolve, the need for high-quality, accurate, and dependable DEMs has become increasingly urgent (Elkhrachy, 2021)
- Terrestrial, UAV, satellite platforms, and airborne have emerged as prominent techniques for generating DEMs, each with unique benefits and drawbacks (Polat et al, 2015)
- Despite the wide availability of these varied data sources, there remains a significant gap in the literature concerning thorough comparative studies that assess their accuracy, especially within urban settings (Remondino et al, 2019).
- This study aims to assess and compare the accuracy of DEMs obtained from Total Station, UAV, SRTM, and LiDAR sources specifically in District Six. By utilizing rigorous techniques such as Root Mean Square Error (RMSE) analysis, the study will evaluate how closely these different sources match ground truth data collected from extensive field surveys (Pereira et al, 2020)



PLATINUM SPONSORS







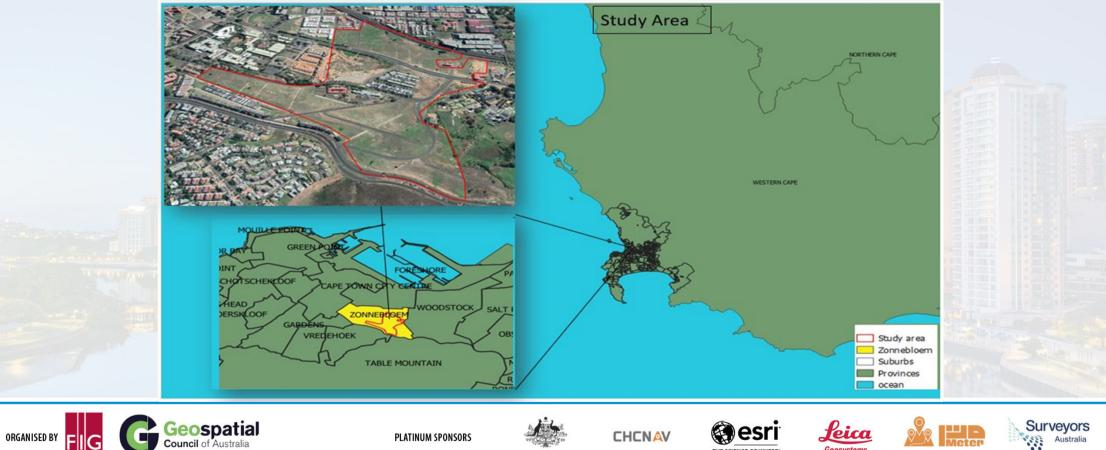






Brisbane, Australia 6-10 April

### **Study Area**



Australian Government

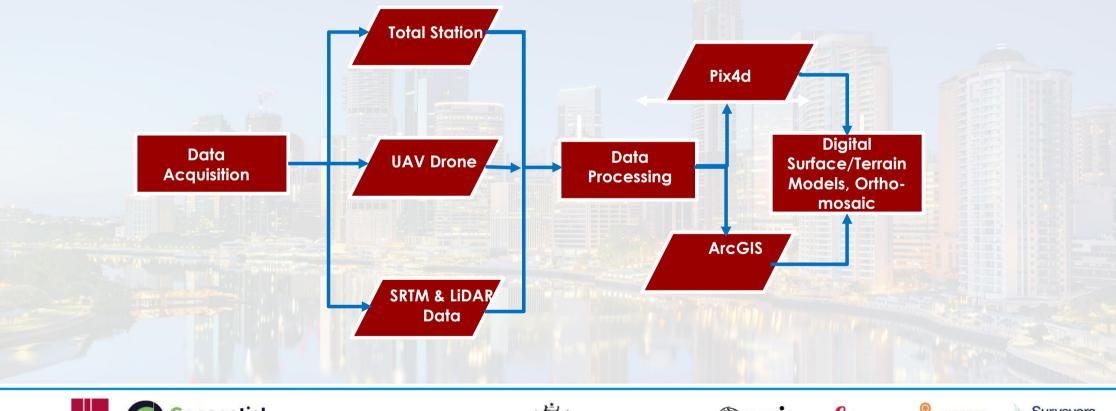
THE SCIENCE OF WHER





Brisbane, Australia 6-10 April

# Methodology (Flow and Design)





PLATINUM SPONSORS

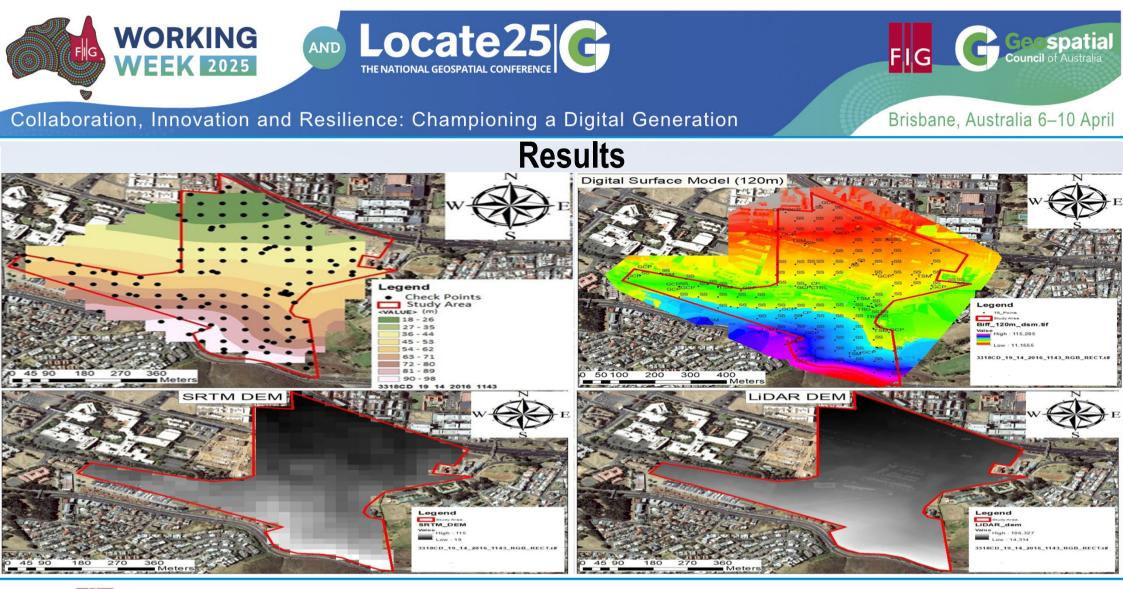




feica Geosystems









PLATINUM SPONSORS



CHCNAV











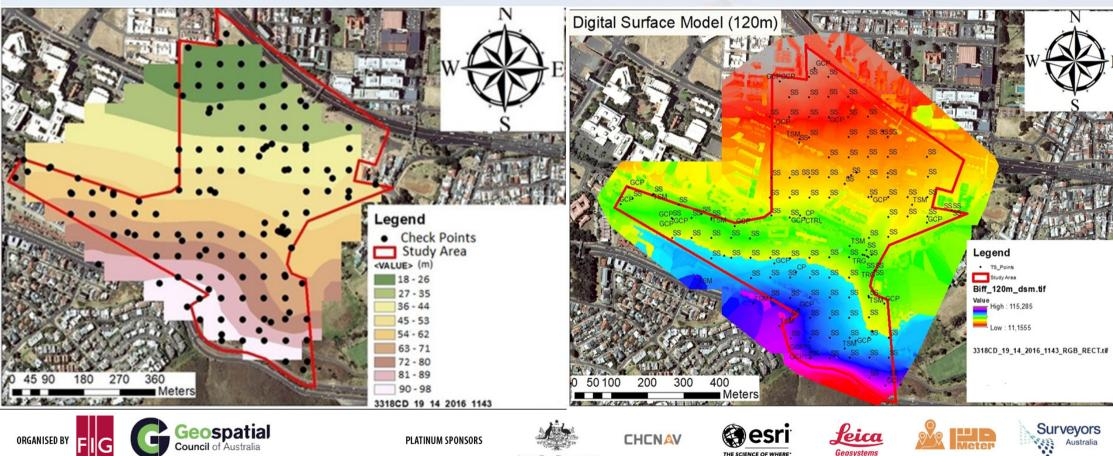
**Total Station-generated DEM** 



Brisbane, Australia 6-10 April

#### Collaboration, Innovation and Resilience: Championing a Digital Generation

UAV-generated DEM





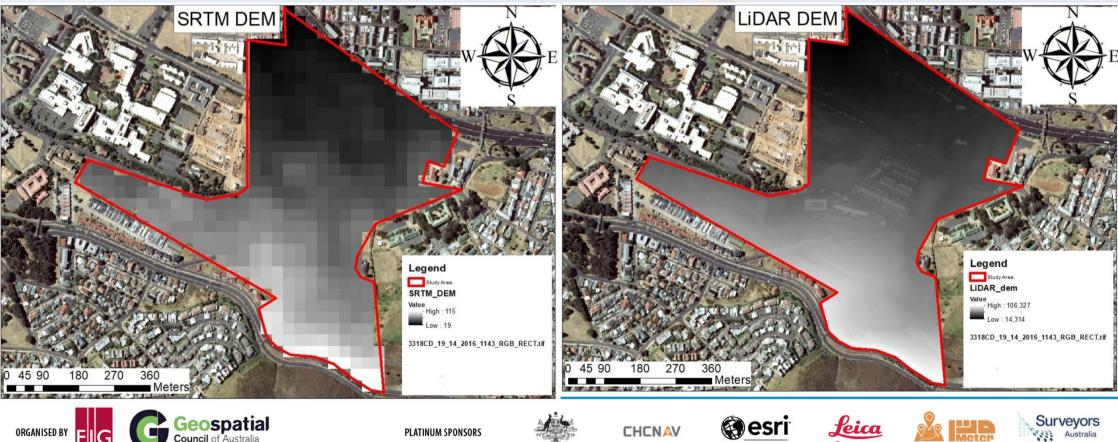
**SRTM-generated DEM** 



Brisbane, Australia 6-10 April

#### Collaboration, Innovation and Resilience: Championing a Digital Generation

### **LiDAR-generated DEM**





PLATINUM SPONSORS













Collaboration, Innovation and Resilience: Championing a Digital Generation

### Results conti.....

Absolute differences in height between, TS, UAV DEM, LiDAR DEM, and SRTM DEM data - 120 flight height at 157 checkpoints:

Coognatial		, hick a			<b>•</b>
LiDAR and SRTM	-14,040	11,785	-0,855	4,003	4,081
UAV and SRTM	-14,074	11,725	-1,011	4,054	4,166
UAV and LiDAR	-2,868	0,718	-0,156	0,401	0,429
TS and SRTM	-14,170	11,676	-1,053	4,054	4,176
TS and LiDAR	-2,867	0,751	-0,198	0,400	0,445
TS and UAV	-0,270	0,369	-0,042	0,067	0,079
Differences in DEMs	Minimum (m)	Maximum (m)	Mean (m)	Standard Dev (m)	RMSE (m)



PLATINUM SPONSORS







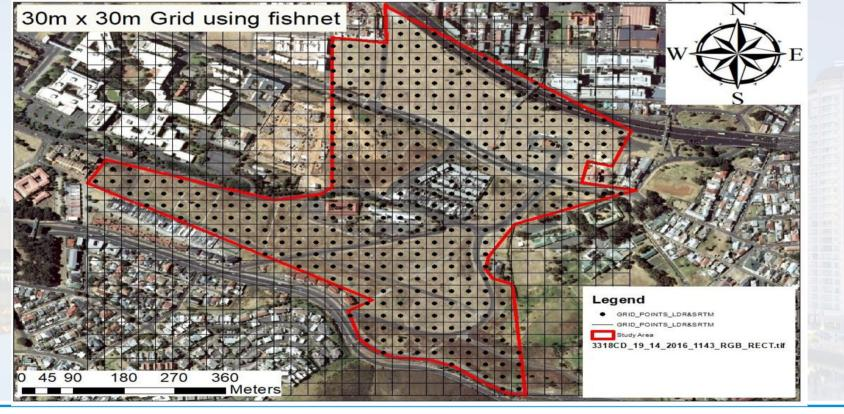






Brisbane, Australia 6-10 April

### **Relative differences in height: Fishnet Analysis**





PLATINUM SPONSORS













Collaboration, Innovation and Resilience: Championing a Digital Generation

# Results conti.....

Relative differences in height between, UAV DEM, LiDAR DEM, and SRTM DEM data - 120m flight height at 369 grid points

Differences in DEMs	Minimum (m)	Maximum (m)	Mean (m)	Standard Dev (m)	RMSE (m)	
UAV and LiDAR	-3,712	1,957	-0,170	0,500	0,528	
UAV and SRTM	-12,079	14,124	-0,635	0,440	4,479	
LiDAR and SRTM	-11,583	14,120	-0,465	4,363	4,382	















Brisbane, Australia 6-10 April

### Analysis and discussion conti.....

- The absolute vertical accuracy of the TS,UAV, LiDAR and SRTM elevation data is significantly lower than the value of 16m specified in the SRTM data specification. The analyses presented in this paper indicate that the absolute vertical accuracy of less than 5m for the flight is less than the original SRTM requirement specification value of 16m
- The relative vertical accuracy of the TS, UAV, LiDAR and SRTM elevation data is less than 5m which is acceptable given the SRTM data relative accuracy specification of 6m. The relative vertical accuracy of the LiDAR and SRTM elevation data is less than 4.5 metres, which is acceptable given the SRTM data relative accuracy specification of 6 metres.
- The findings demonstrate that UAV-generated DEMs significantly outperform satellite-based and airborne methods in terms of accuracy and resolution. This supports the conclusion that UAV technology provides superior data for urban planning and heritage conservation, particularly in densely built environments like District Six.



PLATINUM SPONSORS



CHCNAV











Collaboration, Innovation and Resilience: Championing a Digital Generation

## Conclusion

- The results of this paper indicate that UAV Photogrammetry data are sufficiently precise. It is possible to use UAV Photogrammetry data for map-making, surveying, and topographical surveying applications with low-cost, time-saving, and minimal fieldwork benefits.
- SRTM data are frequently incorporated into global elevation models. Nonetheless, this data, with a resolution of 30m, is not favoured for sensitive geographical research. The error margin is significantly larger, even though the data is widely accepted and widely used.
- It was observed that LiDAR based data produced satisfactory results when compared to traditional ground data.
- This research suggests that integrating UAV-derived DEMs with existing datasets can enhance decision-making and contribute to preserving culturally significant areas like District Six. These findings corroborate those of comparable studies (Agüera-Vega et al, 2020) and further validate the use of UAVs for DEM generation and other general applications such as urban planning and heritage conservation, which offer cost and time savings.



PLATINUM SPONSORS













### The most relevant SDGs related to the presentation and theme of this session







#### Collaboration, Innovation and Resilience: Championing a Digital Generation

### **NGIYABONGA / DANKIE / THANK YOU**





PLATINUM SPONSORS







Mete

