### ASSISTING IN THE MANAGEMENT OF QUEENSLAND'S WATERWAYS

Andrew Hoggarth CARIS Canada Gordon Johnston Venture Geomatics Ltd, UK Daniel Kruimel CARIS Asia Pacific

28th November 2012 8th FIG Regional Conference Montevideo, Uruguay

# Introduction

- About Maritime Safety Queensland (MSQ)
- Introduction to the CARIS Bathy DataBASE Suite
  - Bathy DataBASE
  - BASE Editor
  - Engineering Analysis Module
- Different methods for Volume Calculations
  - End Area Volumes
  - Triangular (TIN) Volumes
  - Rectangular Volumes
  - Hyperbolic Volumes
- Volume Case Study: Port of Weipa
- Volume Case Study: Lake Lyndon Baines Johnson (LBJ)
- Data Visualization

## **Maritime Safety Queensland**

- Division of Transport and Main Roads within Queensland State Government
- Responsible for protecting Queensland's waterways
- Within MSQ, Hydrographic Services section carry out hydrographic surveys on behalf of clients
  - North Queensland Bulk Ports (Hay Point, Weipa, Abbot Point, Mackay)
  - Ports North (Cape Flattery, Thursday Island)
  - Gladstone Ports Corporation
  - Boating Infrastructure and Waterways Management
- Coverage for over 1700 Nm of coastline



## Hydrographic Surveying

- Utilize a variety of survey equipment in operations
  - Simrad EM3002D MBES
  - Klein 3000 Sidescan
  - Starfish 452f sidescan
  - SEA Swath Plus 234 kHz interferometry system
  - Echotrak MK III dual frequency single beam
  - Deso 300 single beam
  - Applanix POS MV 320 and Wavemasters
  - Leica RTK

### Permanent and mobile installations



### **CARIS Bathy DataBase**

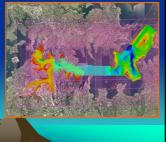
#### BASE Editor

- Standalone Desktop Application
  - Processed bathymetry import
  - Data validation and visualization
  - Bathymetry model operations
  - Bathymetry product creation (e.g. Depth Contours)

#### • BASE Manager + DataBASE Server

- All the functionality of BASE Editor plus...
  - Data Storage / Management
    - Load bathymetry models and metadata into DataBASE Server
    - Access stored data using configured queries
  - Execute processes on the DataBASE Server
    Utilize Server processors for Depth Contour
  - Manage users, their roles, data back-ups, etc.



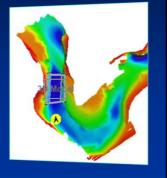


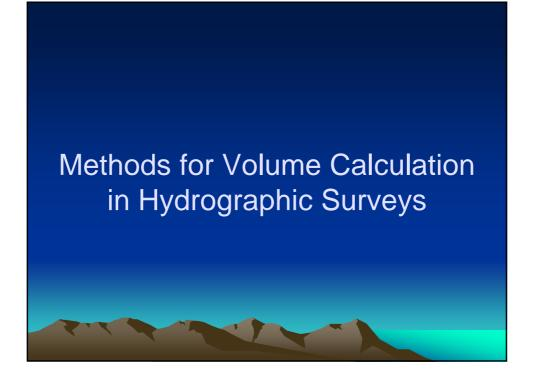
### **CARIS Bathy DataBase**

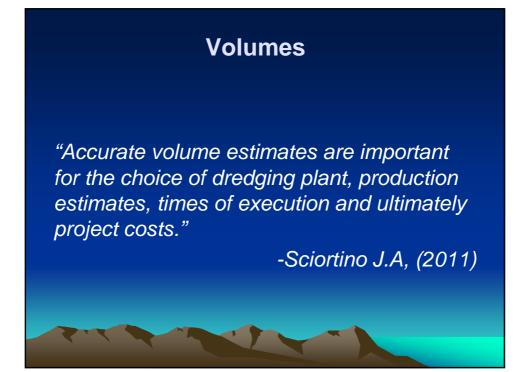
#### Engineering Analysis Module

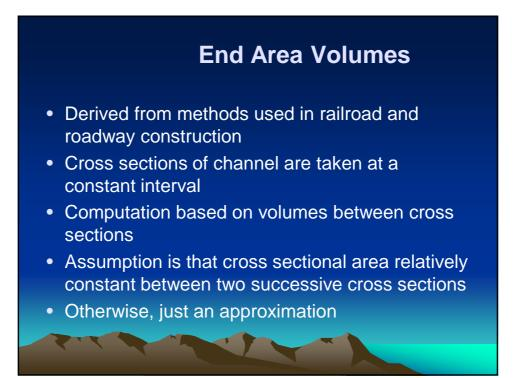
•

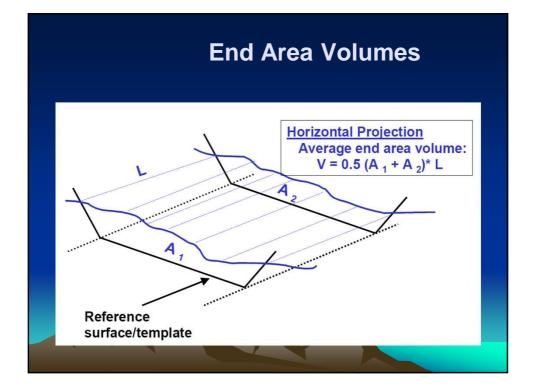
- Extra functionality for BASE Editor/Manager applications
  - Volume Calculations
  - Conformance Analysis
  - Shoal Management
  - Reference Model Creation/Editing









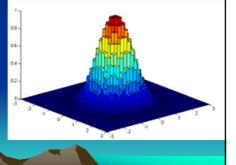


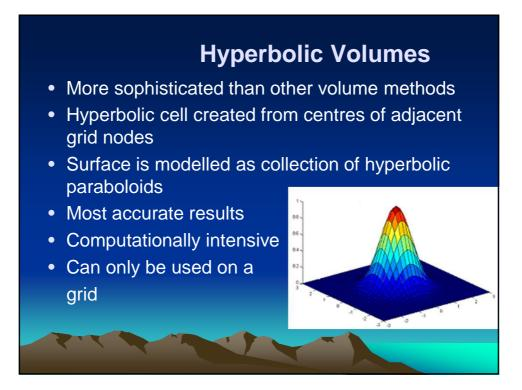
### **TIN Volumes**


- Suitable for point data (i.e. point cloud)
- Could also be derived from a grid
- Uses true positions of depths
- Surface is modelled as collection of small planes
- Fast computation (can depend on software package)
- Quite accurate results


## **Rectangular Volumes**

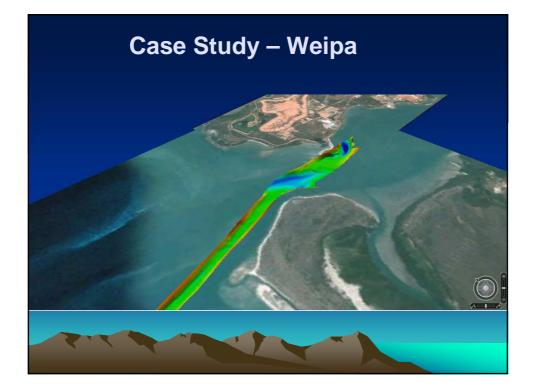
- Simple volume calculation based on a grid
- Assigns a rectangular prism for each cell
- Single depth value for each cell
- Fast processing times
- Degradation of accuracy
- Cannot be calculated against a sloped surface (i.e. bank of a channel)







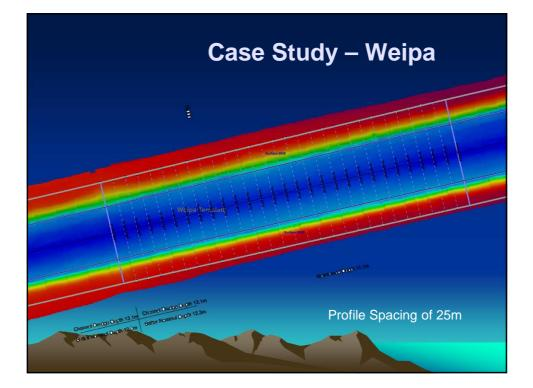




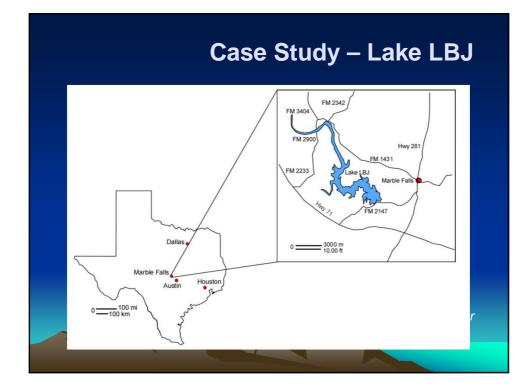
# Case Study – Weipa

- Pre dredge survey October 2011
- Post dredge survey November 2011
- Section of Channel chosen to compare results between volumes

- End Area Volumes
- TIN Volumes
- Rectangular Volumes
- Hyperbolic Volumes

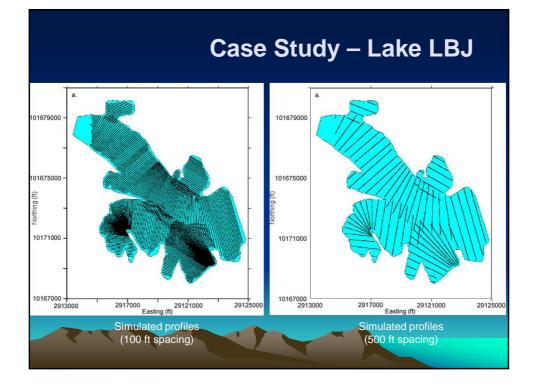


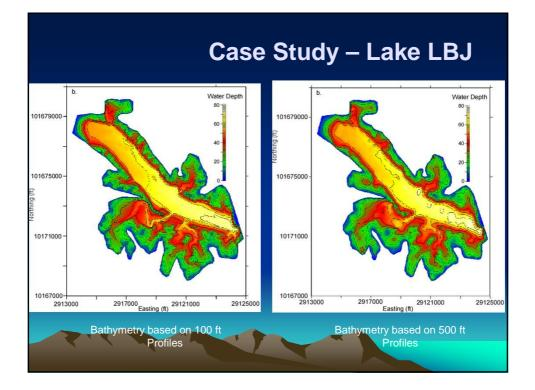
Case Study – Weipa							
Method	Volume (m³)	Difference (m³)	Volume Error (%)				
Hyperbolic Volume	794,912.5 m³	0	0				
Rectangular Volume	805,090.2 m³	10177.7 m³	1.280%				
TIN Volume	798,654.4 m³	3,741.9 m³	0.471%				
End Area (25m)	803,019.1 m <sup>3</sup>	8106.5 m³	1.020%				
End Area (50m)	802,755.3 m <sup>3</sup>	7842.7 m³	0.987%				
End Area (100m)	802,022.8 m <sup>3</sup>	7110.2 m <sup>3</sup>	0.894%				



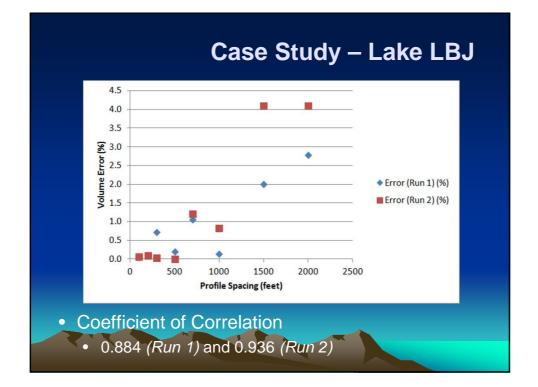
## Case Study – Lake LBJ

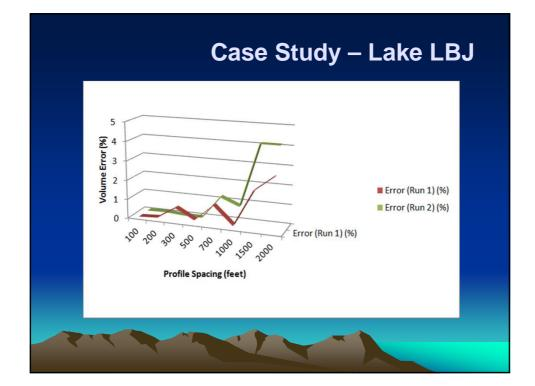
- Study conducted by Baylor University (BU) and Texas Water Development Board (TWDB)
- Studying methods for hydrographic surveying
- In particular, computing sedimentation volumes in a reservoir
- Influence of profile spacing on volume accuracy
- Simulated end area volumes by extracting profiles from MBES data set
- Comparison of 'simulated volumes' and volume
- computed on full MBES data set



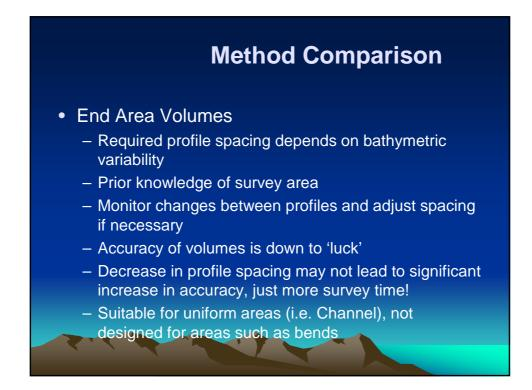


Results				
Simulated Profile Spacing	Run 1 Volume (acre-ft)	Run 1 Volume Error (%)	Run 2 Volume (acre-ft)	Run 2 Volume Error (%)
Full Multi-Beam	51,701.5	0.0	51,701.5	0.0
100 ft	51,726.6	0.048	52,020.9	0.062
200 ft	51,646.9	0.106	51,746.4	0.087
300 ft	52,072.8	0.718	51,712.7	0.022
500 ft	51,803.2	0.196	51,703.9	0.005
700 ft	52,247.2	1.06	51,076.0	1.21
<b>1000 ft</b>	51,775.6	0.14	51,277.4	0.82
1500 ft	52,712.5	2.00	49,581.3	4.10
2000 ft	53,141,1	2.78	49.584.5	4.10





	CARIS Engineering Analysis Module		Existing capability	
Area	Time to Process (hh:mm:ss)	Volume to Dredge (m <sup>3</sup> )	Time to Process (hh:mm:ss)	Volume to Dredge (m <sup>3</sup> )
Whole Channel	0:47:00	116,724	Not enough memory to compute	Not enough memory to compute
BN16 - BN18 (Toe to Toe)	0:01:57	2,234	0:03:14	2,233.8
BN6 - BN 8	0:05:50	31,015	0:19:34	31,016.2
BN 8 - CH15500	0:02:00	19,049	0:02:45	19,048.8
BN2 - BN4	0:05:52	10,492	> 1 hr	9867



## **Method Comparison**

### • TIN Volumes

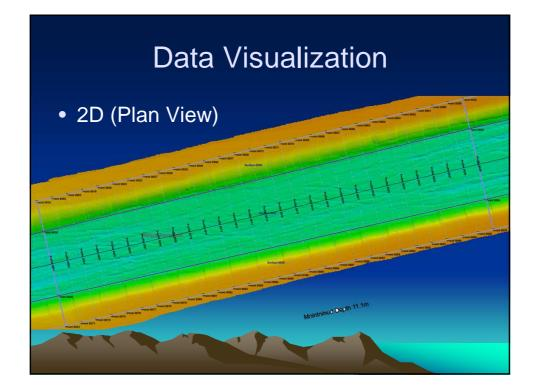
- Suitable for point data
- Good results (depending on density of input data)

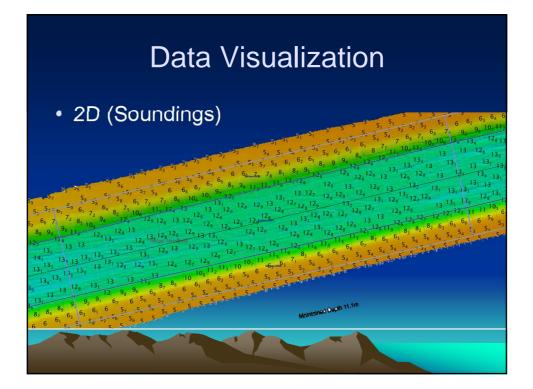
### Hyperbolic Method

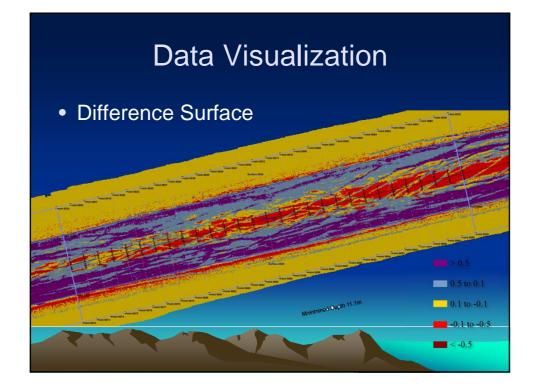
- Suitable for dense multibeam data (especially when gridded)
- Model produced for seabed is 'smooth'
- Not suitable for point data (needs to be grid)

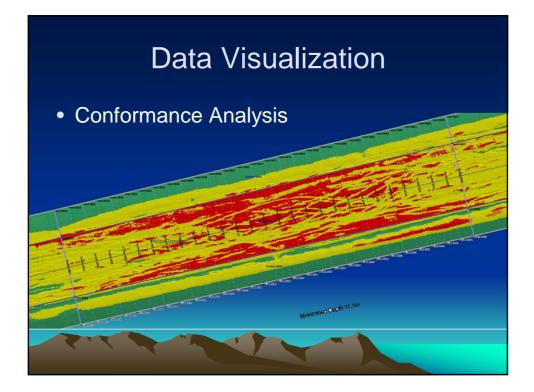
T

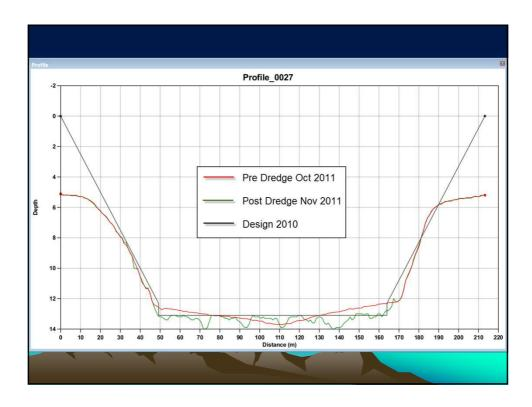


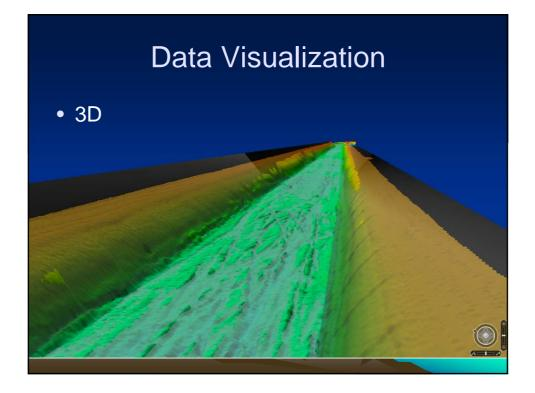


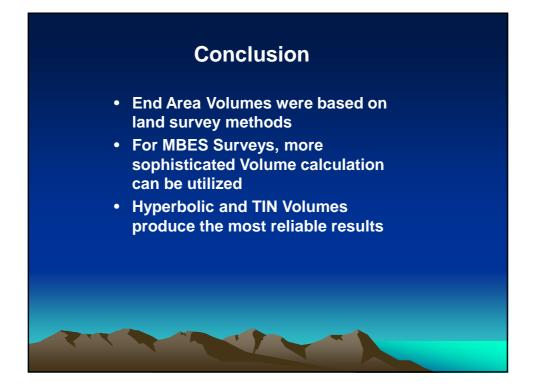












References						
Cantrill, O., (2012) General Aspects of Port Surveying and Shallow Water Bathymetry, Proceedings of SWPHC Ports & Shallow Water Bathymetry Technical Workshop, Brisbane, Australia March 13-14						
Dunbar, J.A., Estep, H., (2009) <i>Hydrographic Survey Program Assessment</i> <i>Contract No 0704800734,</i> Baylor University Department of Geology, Waco, TX						
Kruimel, D., Fellinger, C., (2011) Bathymetric Data Management: The Ports and Waterways Environment, Proceedings of Hydro 2011 Conference, Fremantle, Australia. November 7-10						
Sciortino, J.A., (2011) Fishing Harbour Planning, Construction And Management: Fao Fisheries And Aquaculture Technical Paper No. 539						
USACE, (2001) <i>Hydrographic Surveying, Engineering Manual 1110-2-1003</i> , United States Army Corps of Engineers, Washington, DC.						



