UN/FIG Expert Group Meeting on Secure Tenure: new legal frameworks and tools

Nairobi 10-12 November 2004























complexity of land tenure concepts

- § dual systems of western style ownership and customary concepts of tenure based on group ownership
- § 31 of 44 adopted individual ownership as official tenure while 36 have de facto customary tenure
- § legal pluralism





Land tenure security

- § Different perceptions of land tenure security
- § Customary rules create normative system equal to written law
- § Land tenure and social safety net
- § Tragedy of the commons vs tragedy of the individuals
- § Replacement paradigm vs. adaption paradigm





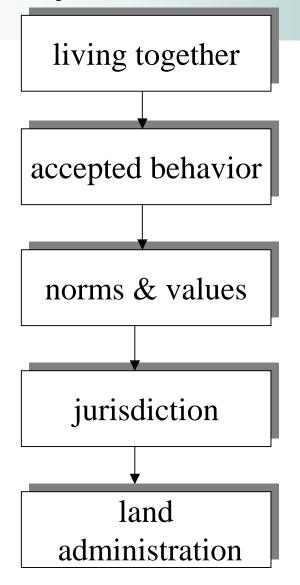
Results

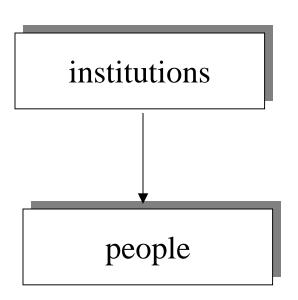
- § Excessive slow progress
- § Land records no resemblance to reality
- § Registration exacerbates uncertainty and conflicts
- § Threatens customary right holders
- § Titling does not reallocate land in most efficient way





Concepts of 'law' development







Group of 60 experts







Observations

- § Village titles
- § Certificates of occupancy
- § Group ranch title
- § Flexible title
- § Co-ownership
- § Communal titles
- § Anti-eviction orders





Observations

- § New data-acquisition methods (orthophoto, satellite imagery, LIDAR, GPS, video)
- § Other forms of spatial units
- § GIS and SDI





Fundamental Questions

- § Subject?
- § Right?
- § Object ?

Additional:


- § Delivery?
- § Conflict?
- § Participation?
- § Systems?
- § Public administration?





Outcomes

- § Neo-customary land delivery strong alternative
- § Upcoming new land policies
- § Cooperation land surveyors, lawyers and social scientist
- § Apathy towards titling programmes
- § Off register systems
- § Evolutionary approach





Outcomes

- § Informal land delivery
- § Demarcation on demand
- § Primary lease, demarcated lease and qualified lease
- § Relief from evication
- § Self help registers
- § Handheld GPS
- § Sdi priority SOK
- § Computer assisted valuation





Outcomes



- § Malpractices
- § Formal system for high value and local users registration for low value lands
- § Demarcation and wildlife
- § Use of satellite images
- § Fiscal cadastre first?
- § GIS for informality





Conclusions

- § All options are open
- § Tolerate informal land delivery
- § Accept evolutionary approach to land tenure security
- § Include derived rights
- § Don't forget implementation aspects of laws
- § Potential low cost and cheap technology available
- § Scalability, flexibility and dynamics
- § Don't re-invent the wheel





Tangible Outcome



