

Organized by



Gold sponsor:







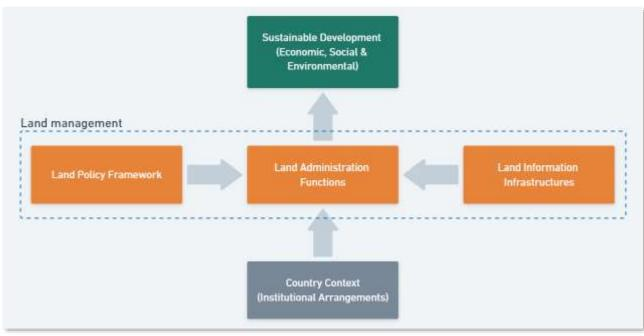


FIG Commission 7 & 2 Annual Meeting 2023

2-4 October 2023, Deventer

What is land management?

Land management is the process of managing the use and development of land resources.



Enemark, S. (2006, January), Understanding the land management paradigm, GIM International, 12-15

Organized by

kadaster

UNIVERSITY OF TWENTE



Gold sponsor:

Silver sponsor:





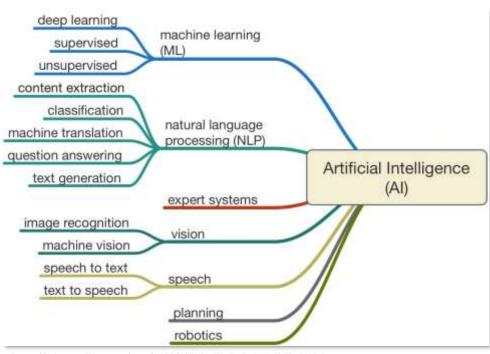


FIG Commission 7 & 2 Annual Meeting 2023

2-4 October 2023, Deventer

What is artificial intelligence (AI)?

All involves the use of computers and algorithms to automate tasks or make predictions better than traditional approaches.



https://miro.medium.com/may/1400/1*SHhnSTnO_Oe1WnEh7kuPHO_in

Organized by

kadaster





Gold sponsor:

Silver sponsor:







FIG Commission 7 & 2 Annual Meeting 2023

2-4 October 2023, Deventer

Why will AI be a gamechanger in land management?

All is naturally suited to land management because of:

- many manual and repetitive tasks
- expensive and time-consuming tasks
- local to national/cross-national geographical scopes
- involves numerous vertical and horizontal hierarchies





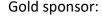












FIG Commission 7 & 2 Annual Meeting 2023

2-4 October 2023, Deventer

Key benefits from adopting Al:

- save time and money from speeding up manual/repetitive tasks
- encourage digitalization and therefore force the improvement/streamlining of current processes
- capture of non-traditional data that will enrich existing datasets
- gain more insights that could lead to operational efficiencies or new revenue streams
- lead to more innovation such as creation of new services not thought possible before





Silver sponsor:



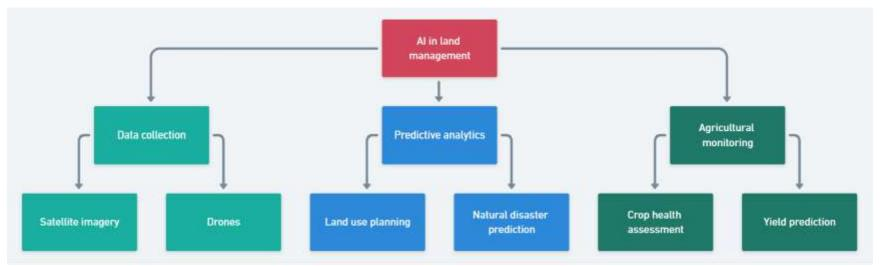




FIG Commission 7 & 2 Annual Meeting 2023

2-4 October 2023, Deventer

Al adoption in land management



Al-generated categorization of Al applications in land management

Organized by

kadaster



Silver sponsor:

Trimble









Digital Transformation for Responsible Land Administration
FIG Commission 7 & 2 Annual Meeting 2023
2-4 October 2023, Deventer

Al in land management: Data collection

- land cover mapping: Al techniques have been widely used to assign labels to individual image pixels (e.g., convolutional neural networks or CNNs)
- object detection: identify objects and their movements over time to correlate with economic activities (e.g., deep neural networks or DNNs)
- 3D and invisible object extraction: LiDAR data allows generation of 3D objects while hyperspectral remote sensing data allows detection of objects often invisible to naked eye, AI techniques such as CNNs allow automated generation of 3D objects and detection of invisible objects

Organized by

Waldaster

UNIVERSITY
OF TWENTE











FIG Commission 7 & 2 Annual Meeting 2023

2-4 October 2023, Deventer

Example: Extracting road easements from imagery




Slice and transform to right resolution





2) Classify Road Pixels (ML)

Apply 'fit-for-purpose' machine learning



Extent that closely match actual road widths



Needed to estimate width of roads



Segments bounded by road intersections (Note: centerlines generated from previous sprint via ML)

Organized by



Average all widths from line posts



Categorize segments based on avg widths

Gold sponsor:



















Digital Transformation for Responsible Land Administration
FIG Commission 7 & 2 Annual Meeting 2023
2-4 October 2023, Deventer

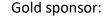
Al in land management: Predictive analytics

All is used mainly in land use planning, particularly in predicting land use land cover (LULC) change.

With the revolution in computing and felt impacts of climate change, research has been increasing the use of AI in natural disaster prediction, with research applications in wildfire detection and management is on the rise.

Organized by







Silver sponsor:









Digital Transformation for Responsible Land Administration
FIG Commission 7 & 2 Annual Meeting 2023
2-4 October 2023, Deventer

Al in land management: Agricultural monitoring

- agricultural production management: Al techniques are used to provide guidance on crop rotation, planting times, water, nutrient management, etc.
- crop monitoring: Al together with Internet-of-Things (IoT) sensors provide an efficient way of monitoring plant health issues or nutrient deficiencies in soil
- yield prediction: using remote sensing data or those collected by drones and ML algorithms increase the accuracy and speed of predicting crop yields

Organized by

Nadaster

UNIVERSITY
OF TWENTE









FIG Commission 7 & 2 Annual Meeting 2023

2-4 October 2023, Deventer

What (Open)Al missed in the categorization?



- Al-assisted property valuation: ML algorithms are increasingly used as alternatives, sometimes better than multiple regression and its variants (e.g., Property Valuation Services Corporation)
- document verification: with digitization of land administration documents, AI techniques can be used to verify authenticity and alignment with other government records
- fraud detection: along with document verification, AI methods have been proven effective in anomaly detection and will be useful in preventing frauds in land transactions

Organized by





Gold sponsor:











FIG Commission 7 & 2 Annual Meeting 2023

2-4 October 2023, Deventer

What (Open)Al missed in the categorization?

- Al-assisted property valuation: ML algorithms are increasingly used as alternatives, sometimes better than multiple regression and its variants (e.g., Property Valuation Services Corporation)
- document verification: with digitization of land administration documents, AI techniques can be used to verify authenticity and alignment with other government records
- fraud detection: along with document verification, AI methods have been proven effective in anomaly detection and will be useful in preventing frauds in land transactions

Most of AI applications in land administration are *unpublished* and therefore not visible to AI scanners or accessible to researchers; hence, there is a need for in-depth research and surveys to arrive at a comprehensive categorization as part of *concerted efforts* to harness AI's potential and minimize negative consequences of its adoption in land management in general, and in land administration in particular.

Organized by

UNIVERSITY OF TWENTE.

Gold Spolisor.



Silver sponsor:









FIG Commission 7 & 2 Annual Meeting 2023

2-4 October 2023, Deventer

Key challenges in Al adoption

- data availability: Al techniques depend on lots of data; for cash-strapped government agencies, this is a major challenge to overcome
- model interpretability: it is a challenge to explain AI models that will be the basis for land policies and regulations as AI models are often seen as a 'blackbox'

Organized by

Madaster

UNIVERSITY
OF TWENTE











FIG Commission 7 & 2 Annual Meeting 2023

2-4 October 2023, Deventer

Conclusion

There is no question that AI has a lot of existing and potential applications in land management. However, there is lack of generally accepted categorization of AI applications in the field and calls for concerted efforts to harness its potential and mitigate negative consequences.

Al adoption may exacerbate power imbalances between powerful and vulnerable sectors of society. With the lack of control mechanisms and transparency, Al tools may end up being a powerful tool for those in power to increase their foothold, if not increase, their ownership of lands at the behest of vulnerable groups.

Organized by

UNIVERSITY OF TWENTE



Gold sponsor:

Silver sponsor:









FIG Commission 7 & 2 Annual Meeting 2023

2-4 October 2023, Deventer

Thank you for your attention!

Ron Dalumpines

Geospatial Data Scientist / Software Engineer ron.dalumpines@gmail.com

Organized by





Silver sponsor:





Leveraging AI & GIS to extract building footprints for property valuation

