DIGITAL TRANSFORMATION FOR RESPONSIBLE LAND ADMINISTRATION

6HH

FIG Commission 7 & 2 Annual Meeting 2023 2-4 October 2023, Deventer

Organized by

G



Gold sponsor:

esri

自由由

Silver sponsor:







Efficiency of Cadastral survey work through combining of GNSS device and AR technology

Jeong O Kim, LX Korea



Silver sponsor:







NOW WE..

In Korea, Client needs fast survey service.

At the same time, Surveyors says Work fatigue.

How we satisfy **both of them.**





Gold sponsor:

Silver sponsor:





Leica Geosystems



Checking Law, process and technical things

Lots of conference, workshop and meeting

Collecting opinions from Young Surveyor



Organized by





Silver sponsor:







The main point of Cadastral innovation

Improving the working process

Total station, GNSS and work program LandyGo software Combining all of it.



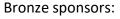
Organized by





Silver sponsor:







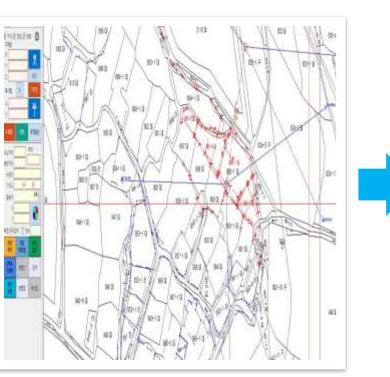


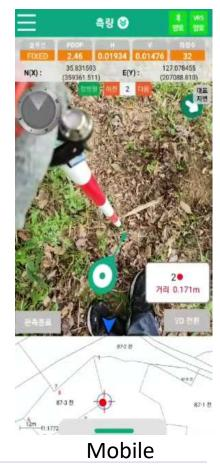
Mobile landygo

Transitioning **desktop** software to **Mobile**

Ease of portability

Add **User-oriented** convenience features



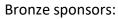




Gold sponsor:

Desktop Silver sponsor:









Change and merge

Making proto type Compact GNSS

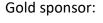
Put it on the prism pole

Add the **AR function** on the mobile Landygo



combine





Proto type Silver sponsor:

Bronze sponsors:

AR



Trimble





https://youtu.be/kF26K5qiP14?si=sBZiYGzOahqxj2Ry



Gold sponsor:

Silver sponsor:







RESULT

- the verification at 23 branch office about 29,228 point.
- the 94.4% of reception rate and cross-verified that point by total station and GNSS receiver.
- the labor reducing effect by 46% and reducing work time 20min for each work.
- being well-received from the all of YS.
- It make easy survey that combination with compacting and visualization.





Conclusion

- Through the result of verification, **we can use it** except high-building area. In this area, we also can use total station at the same time.
- Some issues about compact GNSS such as durability would be improved soon.
- We will effort to make the work condition **not human-centered but technicalcentered.**



Other than that,

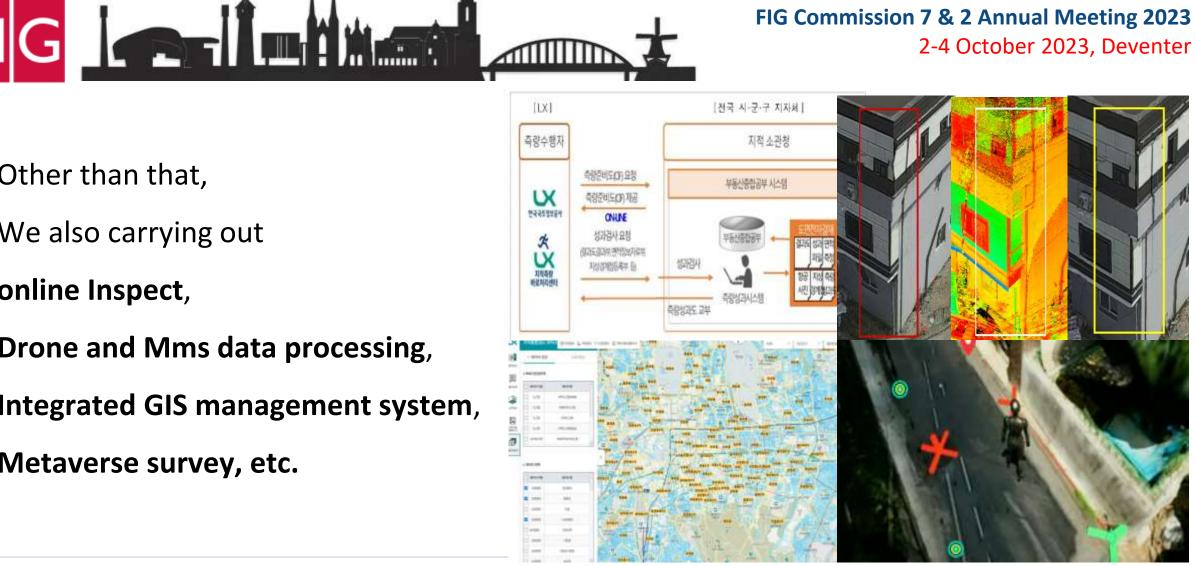
We also carrying out

online Inspect,

Drone and Mms data processing,

Integrated GIS management system,

Metaverse survey, etc.



Organized by kadaster



Gold sponsor:

Silver sponsor:







Thank you



Gold sponsor:

asr

Silver sponsor:



