

Sara Bugera and Martin Tillema

Organized by



Gold sponsor:

Silver sponsor:











FIG Commission 7 & 2 Annual Meeting 2023

2-4 October 2023, Deventer

#### Content:

- Registration in Key Register Topography
- Distribution of solar parks in the Netherlands
- Characteristics of locations
- Benefits for public policy and public debate









Silver sponsor:





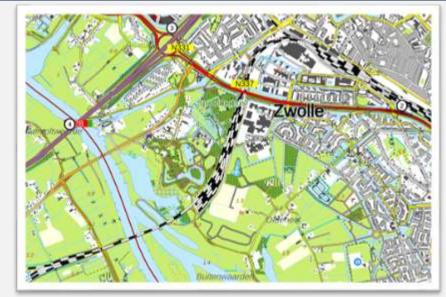


FIG Commission 7 & 2 Annual Meeting 2023

2-4 October 2023, Deventer

## Task Dutch Land Registry

- Maintaining the topographical map of the Netherlands is part of the legal tasks of the Dutch Land Registry
- The map consists of several map layers, including roads, water, buildings and terrain surfaces. But also contains so-called functional areas









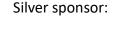










FIG Commission 7 & 2 Annual Meeting 2023

2-4 October 2023, Deventer

## Registration of Solar Parks

- Included as functional areas in the Top10NL(Key register Topography) since 2020
- All solar parks larger than 1,000 m<sup>2</sup> that are visible (under construction) from the aerial photo are registered



Organized by



Gold sponsor:





Trimble









FIG Commission 7 & 2 Annual Meeting 2023

2-4 October 2023, Deventer



## Registration of Solar Parks

- -Only solar parks on land and water are registered. Not on objects, such as buildings and parking lots
- All solar parks larger than 1,000 m<sup>2</sup> that are visible (under construction) from the aerial photo are registered
- Updatet annualy
- -We use 'triggers' to find solar parks (Open Street Maps, image recognition). The topographers then do the drawing themselves

Organized by

UNIVERSITY OF TWENTE.

Gold sponsor:

Silver sponsor:











FIG Commission 7 & 2 Annual Meeting 2023

2-4 October 2023, Deventer

#### **Result:**

- 562 solar parks with a total area of 3,621 hectares. The smallest park is 1,000 m<sup>2</sup>. The largest is over 1 million m<sup>2</sup>
- Provides insight into installed surface area, not into power or capacity
- By combining this spatial data with other spatial datasets, more insight is gained into which land is used and which locations are being developed

Organized by

Gold sponsor:

Silver sponsor:















FIG Commission 7 & 2 Annual Meeting 2023

2-4 October 2023, Deventer

# From data to practice

- Where are solar parks located?
- Multi-functional land use
- Previous land-use
- Benefits for public policy and public debate

Organized by





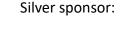










FIG Commission 7 & 2 Annual Meeting 2023

2-4 October 2023, Deventer

#### Where are the located?

- NL population density is high
- Quantity & surface of solar parks
- Multi-functional areas



Organized by

UNIVERSITY |



Silver sponsor:

**Trimble** 







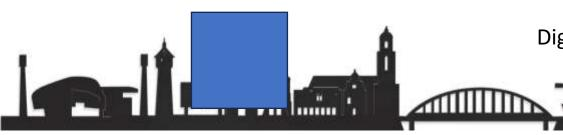


FIG Commission 7 & 2 Annual Meeting 2023

2-4 October 2023, Deventer

## Multi-functional areas





Solar parks

Windfarms

	Total Solar Parks	Windfarms*	
Quantity	562	44	
% of total	100%	8%	
Surface (ha)	3.621	462	
% of total surface	100%	13%	

<sup>\*</sup> within 100 meters

Organized by

kadaster



Gold sponsor:



Silver sponsor:

Trimble





<sup>\*\*</sup> completely within



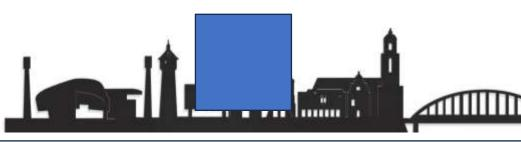



FIG Commission 7 & 2 Annual Meeting 2023

2-4 October 2023, Deventer

### Multi-functional areas







Windfarms



Infrastructure

	Total Solar Parks	Windfarms*	Infrastructure*	
Quantity	562	44	247	
% of total	100%	8%	44%	
Surface (ha)	3.621	462	-	
% of total surface	100%	13%	-	

<sup>\*</sup> within 100 meters

Organized by

kadaster







Gold sponsor:



Trimble





<sup>\*\*</sup> completely within






FIG Commission 7 & 2 Annual Meeting 2023

2-4 October 2023, Deventer

## Multi-functional areas







Windfarms



Infrastructure



**Industries** 

	Total Solar Parks	Windfarms*	Infrastructure*	Industrial sites*
Quantity	562	44	247	203
% of total	100%	8%	44%	36%
Surface (ha)	3.621	462	-	1.376
% of total surface	100%	13%	-	38%

<sup>\*</sup> within 100 meters

Organized by

kadaster





Gold sponsor:

Silver sponsor:

Trimble





<sup>\*\*</sup> completely within





FIG Commission 7 & 2 Annual Meeting 2023

2-4 October 2023, Deventer

### Multi-functional areas







Windfarms



Infrastructure



**Industries** 



Urban environment

	Total Solar Parks	Windfarms*	Infrastructure*	Industrial sites*	Urban Environments **
Quantity	562	44	247	203	107
% of total	100%	8%	44%	36%	19%
Surface (ha)	3.621	462	-	1.376	132
% of total surface	100%	13%	-	38%	4%

<sup>\*</sup> within 100 meters

Organized by

UNIVERSITY OF TWENTE



Silver sponsor:




<sup>\*\*</sup> completely within

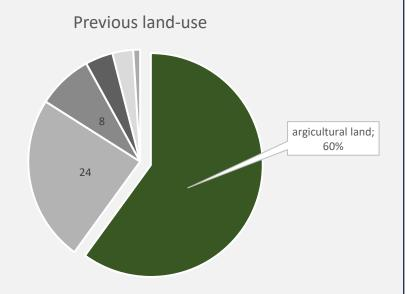


FIG Commission 7 & 2 Annual Meeting 2023

2-4 October 2023, Deventer

## Previous land-use: Agricultural land





However, that is only 0,12% of the total agricultural land in the Netherland.

Organized by





Gold sponsor:









FIG Commission 7 & 2 Annual Meeting 2023

2-4 October 2023, Deventer

# Benefits for public policy and public debate

- (inter)national climate agreements
- provides opportunities for policy monitoring
- encourage public debate

Organized by





Silver sponsor:









FIG Commission 7 & 2 Annual Meeting 2023

2-4 October 2023, Deventer

# Questions



Organized by



Gold sponsor:



