

Organized by



Gold sponsor:

Silver sponsor:













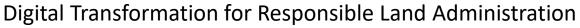


FIG Commission 7 & 2 Annual Meeting 2023

2-4 October 2023, Deventer

The research

- - Derived from cadastral parcel
- Administrative
 - Deeds
 - WOZ value
 - Attribute data
- Difference in surface area
 - Relative/absolute
- Potential of misinterpretation by user
 - 5 m² for a parcel of 100 sqm in 95%

Cadastral parcels of the Netherlands

Bronze sponsors:



kadaster





Gold sponsor:

Silver sponsor:













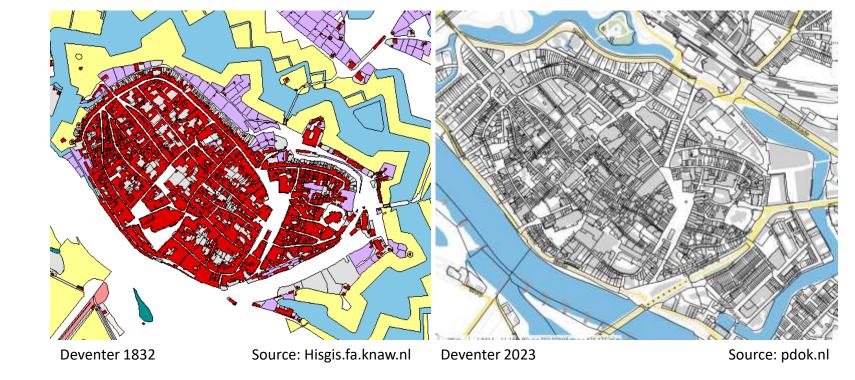


FIG Commission 7 & 2 Annual Meeting 2023

2-4 October 2023, Deventer

The Dutch Cadastral map

- Dutch cadastral map
 - History
 - Emperor Napoleon
 - Dutch cadastre 1811
 - First cadastral map 1832
 - Status
 - 8 million parcels
 - Full coverage
 - BRK
 - Harmonisation of BGT
 - Continues development



Organized by

kadaster

Gold sponsor:



Silver sponsor:

Trimble



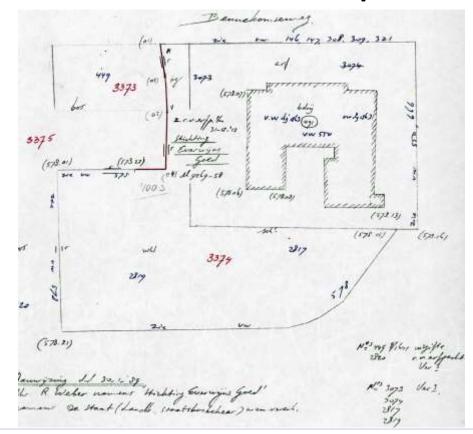


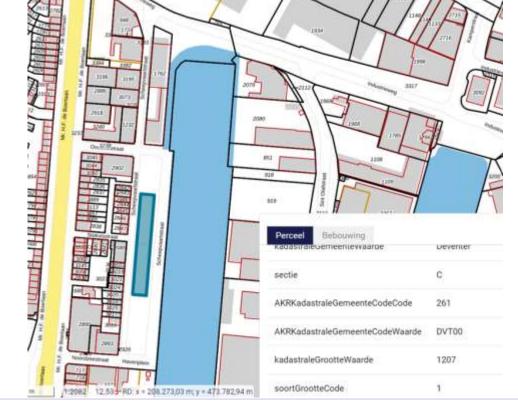


FIG Commission 7 & 2 Annual Meeting 2023

2-4 October 2023, Deventer

Field Sketches and Cadastral Map





Organized by

Gold sponsor:

Silver sponsor:

















Assumed situation parcel /indication

N1: Standard terrestrial local: 1-to-1

Both values are of high quality, with size

etermined from measurement figures, the

N2: Standard terrestrial absolute: 1-

ize determined from measurement figures

(B); map improved graphical quality (C)

N3: Norm graphically improved

letermined from measurement figures (BD)

N4: Norm graphically urban: ~5√a

feets the rural standard: size determined om measurement figures (CE) or a correct

N5: Norm graphic rural / redress

oes not meet standard norm; either size, m

N6: Norm relief rural: ~ 20√a norm

cross errors in one or both numbers

urban: ~ 10√a norm rural area

rea or both do not meet, norm

Meets the urban area standard: size

FIG Commission 7 & 2 Annual Meeting 2023

2-4 October 2023, Deventer

Alternative situation parcel

Beks norm / M-value: 0.0566

Beks norm / M-value: 0,1077

he reverse of the assumed situation

Beks norm / M-value: 0,2236

The reverse of the assumed situation

Beks norm / M-value: 0,4213

he reverse of the assumed situation

Beks norm / M-value: 0.8246

Beks norm / M-value: 1,612

The reverse (CF or FC) or both have large errors

oth values are highly correlated (e.g., size determined from

Classifcation

- Range of A G
 - No point quality data
 - M-value
 - Length-with ratio
 - Geometric and administrative surface area
 - OD value ('oppervlakte delta' or area delta)
- BEKs norm (Hagemans et al., 2020)
 - Based on Handleiding voor technische werkzaamheden (HTW96)

-
$$\sigma_{grootte.verschil} = \frac{1}{10} \sqrt{\left(\sigma_{grens,grootte}^2 + \sigma_{grens,oppervlakte}^2\right) \left(v + \frac{1}{v}\right) op}$$
 ode

$$- M = \frac{Opp_{krt} - Grt_{BRK}}{\sqrt{\left(v + \frac{1}{v}\right) \cdot Opp_{krt}}}$$

-
$$N_{Beks} = 2 \cdot \sqrt{(\sigma_{grens,grootte}^2 + \sigma_{grens,oppervlakte}^2)}$$

Organized by Gold sponsor:

Silver sponsor:

Bronze sponsors:









label

 \mathbf{ODA}

ODB

ODC

ODD

ODF

ODO

(cm2)

(cm2)

(25)

(400)

 $(25) \mid (100)$

(100)(1600)

(100) (6400)

(25)

standard

ap 1-to-1 quality

correct map (DB)

norm urban area









FIG Commission 7 & 2 Annual Meeting 2023

2-4 October 2023, Deventer

Data and tools

- Used Data
 - Pilot data
 - Opensource data
 - Parcel ownership data
- Tools / Programs
 - Postgis
 - GeoDA
 - Qgis

Name	Format	Source	Comment
KKN pilot data	.gkpg	Kadaster	
Basisregistratie Kadaster (BRK)	.gkpg	Kadaster	Contains Parcels and registered area
TOP10NL	.gpkg	cbs.nl	For selecting rural or build-up
Parcel Ownership	.shp	Kadaster	Data specifying public or private ownership and municipality
BAG	. gkpg	PDOK	Basic registery for selecting Verblijfsobjecten
Natura 2000	.gkpg	PDOK	Nature areas with a 2000 classification





Organized by

kadaster



dola sportsor.



Silver sponsor:

Trimble









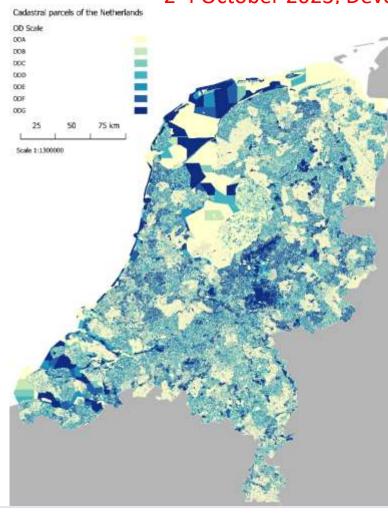
FIG Commission 7 & 2 Annual Meeting 2023

2-4 October 2023, Deventer

Analysis results: National map

- Absolute difference
 - 0,078%
 - 32209515 m2
- Negative outliers
 - North sea parcels
 - Nature areas
 - Factor 10, 100
- Positive outliers
 - New Neighbourhoods
 - Province of Flevoland





Organized by

UNIVERSITY OF TWENTE

Gold sponsor:





Silver sponsor:









FIG Commission 7 & 2 Annual Meeting 2023

2-4 October 2023, Deventer

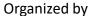
Results: Parcels type

- Area quality difference for parcels types

- Measuring methods
- Age of revision/measurement
- Rural and built-up
 - TOP10NL
 - Built-up (m = 0.10, SD = 0.22)
 - Rural (m = 0.35, SD = 0.85)
 - Similar to residential properties
- Nature areas
 - Nature (m = 0,77, SD = 1.75)
 - Governmental (m = 0.25, SD = 0.89)











Gold sponsor:



Silver sponsor:









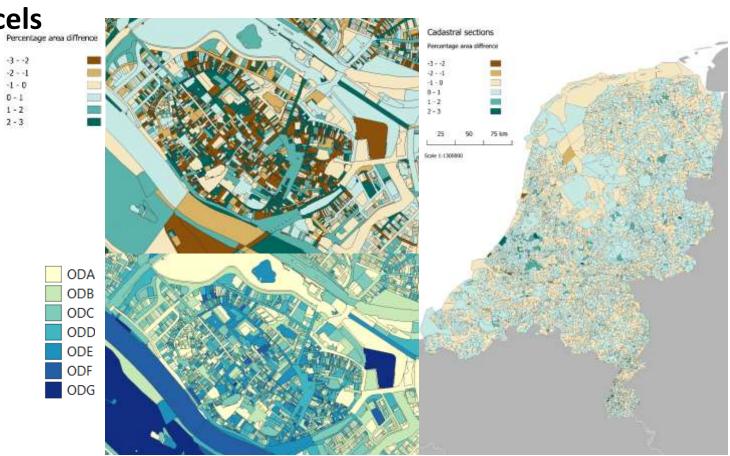


FIG Commission 7 & 2 Annual Meeting 2023

2-4 October 2023, Deventer

Results: Area size difference of parcels

- Difference in surface area
 - Cadastral sections
 - Hagestein
 - Wassenaar
 - Old city centres
 - Rivers



Organized by

kadaster



Gold sponsor:













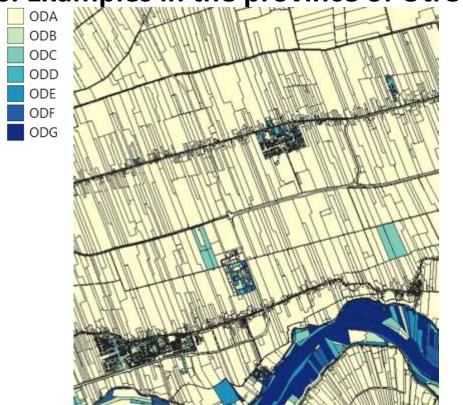




FIG Commission 7 & 2 Annual Meeting 2023

2-4 October 2023, Deventer

Results: Examples in the province of Utrecht



Land consolidation in south of the province Utrecht

ODC ODD ODE ODF ODG

Utrecht old city center

Organized by

Gold sponsor:

Silver sponsor:















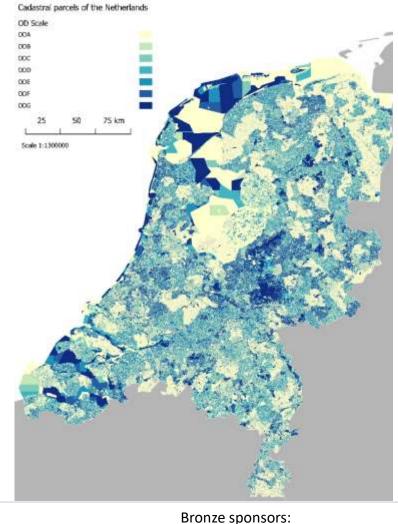


FIG Commission 7 & 2 Annual Meeting 2023

2-4 October 2023, Deventer

Conclusion and potential future research

- Conclusion
 - Difference between parcels
 - Type
 - Location
 - Small amount of clustering
 - Difference in total area size
- Future research
 - Incorporating quality of measurement
 - Effect on the WOZ-value
 - Including more categories of parcels



Organized by

UNIVERSITY OF TWENTE



Silver sponsor:







Organized by



Gold sponsor:



Silver sponsor:





