

sensing)

User-provider relationships - we keep making the same mistakes User User



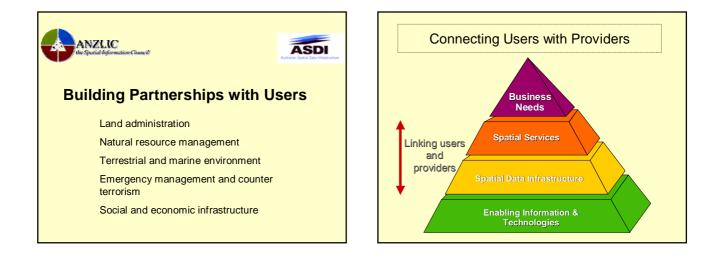


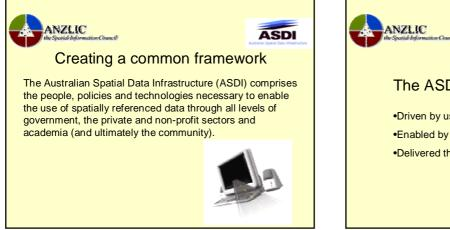




• Promoting more open access to spatial information and associated services.

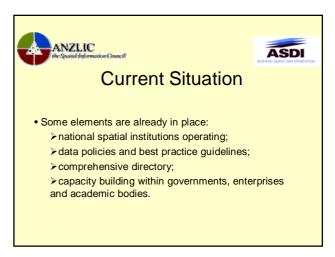


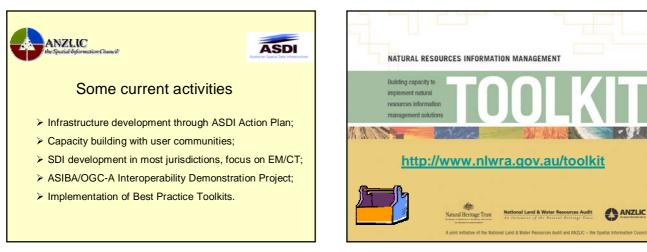







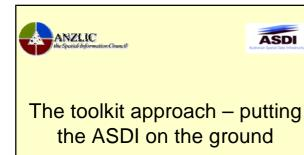
| ANZLIC | n Chancil | Australium Spatial Data Infrantischer | |
|--------------------------------------|--|---------------------------------------|--|
| A Value Chain Enabled by SDI | | | |
| DISCOVER ACCESS COMBINE USE | tell me what data/services are available give me access to it let me combine it with other inputs give it in a form I can use | | |











ASDI







| ANZLIC the Spusial Information Council | Australium Spatial |
|---|--------------------|
| | |
| | |
| | |
| | |