Digital Library of Portuguese Urban Cartography An Example of a Public Information System

Teresa LARANJEIRA and Vanda FRANÇA, Portugal

Key words: Geoinformation, Digital Database, Historical Cartography, Cultural Heritage.

SUMMARY

Nowadays the importance of a Public Information System is known by all users. In areas like Cartography, where the existing information can be found in archives and libraries in world, the advantages of an available database of different sources through Internet are unnumbered. The Digital Library of Portuguese Urban Cartography is a database composed of texts and images of historical cartography of cities of Portuguese origins, which can be found in archives and libraries in Portugal and abroad, available through Internet and accessible to researchers and all public.

The Digital Library of Portuguese Urban Cartography aims to identify and catalogue the historic urban cartography, of cities of Portuguese origin namely those built in Portugal, Brazil, in Africa and in the East and to make this information available.

This Digital Library is intended to overcome weaknesses in the infrastructure, documentation and research in the field of Portuguese urban cartography and to be a relevant instrument in the knowledge, dissemination and study of Portuguese urban heritage.

The results generated by this Digital Library will provide a centralized public information system which allows multiple kinds of search in cartography area.

SUMARIO

Actualmente a existência de Sistemas de Informação Públicos é por todos reconhecida. Em áreas cuja a informação se encontra dispersa as vantagens da criação de uma Base de Dados e sua disponibilização na Internet, são inúmeras.

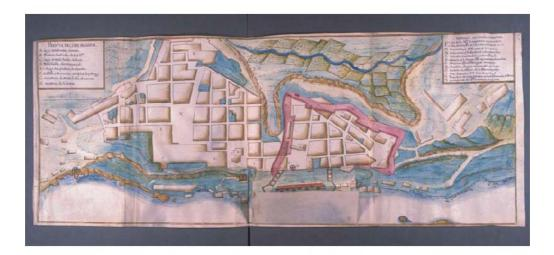
O Arquivo Virtual de Cartografia Urbana Portuguesa, consiste numa base de dados de textos e imagens, de cartografia histórica de cidades de origem portuguesa, existente em arquivos e bibliotecas de Portugal e do estrangeiro, e disponível através da Internet.

Este Arquivo Virtual tem por objectivos reunir, investigar e publicar, na Internet, a documentação existente sobre as características morfológicas das cidades portuguesas, e das cidades de origem portuguesa construídas no Brasil, em África e no Oriente.

Tornando esta informação acessível a diferentes tipos de utilizadores, qualquer que seja a sua localização geográfica, procura preencher-se uma importante lacuna infraestrutural, documental e de pesquisa no campo da história urbana portuguesa, constituindo ao mesmo tempo um importante instrumento para o conhecimento, a divulgação e o estudo do património urbano português.

Digital Library of Portuguese Urban Cartography An Example of a Public Information System

Teresa LARANJEIRA and Vanda FRANÇA, Portugal



1. INTRODUTION

Throughout the centuries the man was gradual developed the ability to records facts and forwarding notes. The difficulty to preserve documents is nowadays a reality and discovering them it's also a problem.

With emerge of new information technology the digital solutions came up. The preservation of documentation can be resolved with this new document format, but the dispersion of documentation is still a problem.

The Digital Library of Portuguese Urban Cartography aims to bring this widespread documentation together by electronic means to become accessible to all kinds of users, in the world.

2. THE DIGITAL LIBRARY

The Digital Library of Portuguese Urban Cartography is a database composed of texts and images of historic cartography of cities of Portuguese origins from archives and libraries in Portugal and abroad and which are freely available on internet at http://urban.iscte.pt

The spatial and formal dimension of urban studies is important to understand the city from a historic point of view and also to understand the city today. The history city in Portugal is a relatively undeveloped field of study. The framework of knowledge is still highly fragmented and the shortcomings in the studies on the urban form of Portuguese cities are particularly significant.

In this context, was important to develop a Public Information System with the collection of historic cartography which the specific objectives are as follows:

- Identification and Cataloguing of historic cartography of cities of Portuguese origin;
- Selection, Reproduction and Digitalization of the most relevant cartography;
- Structuring of a Database, articulating cartographic records and the respective digitalized images;
- Availability and Dissemination of this information by electronic means, namely Internet.

This Digital Library aims to bring this widespread documentation together by electronic means so that it becomes accessible to researchers and the public at large. This is hoped to overcome the serious infrastructure, documentary and research shortcomings in the field of Portuguese urban history whilst also serving as an important instrument for the understanding, dissemination and study of Portuguese urban heritage.

To users, it allows access and consults to the documents quickly and in different archives and libraries databases, at the same time.

To the archives and libraries who express their willingness to co-operate in fulfiling the objectives of this project, it brought advantages allowing their archives to be used for consultation and collaborating in the referencing, cataloguing, photography and digitalization work of cartography to be included in the Digital Library of Urban Cartography. For them it was an opportunity to modernize the available services to the public.

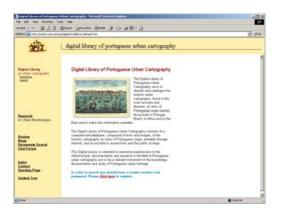
3. TECHNICAL ISSUES

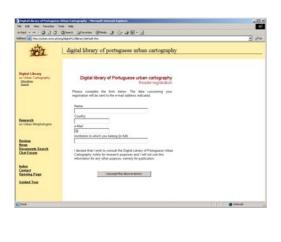
The solution that was implemented brought advantages because it's an integrated project with images and cartography descriptions, done in the Porbase System, based on the Mini-Micro CDS/ISIS system.

Each of the original plans was reproduced photographically on 35 mm slides and on slides with the 6x6cm format. The digitalization of the cartography is done from these slides and the files produced in the digitalization are in the BMP format. The images published on the Internet in the Digital Library result from the treatment of these files.

3.1 Access to the Database

The access to the database of this Library is still reserved. It requires the registration of the reader and signing the conditions of use. Once the reader has registered, he is given a password which gives him free access to the Digital Library and use of the images for research purposes.







Request registration

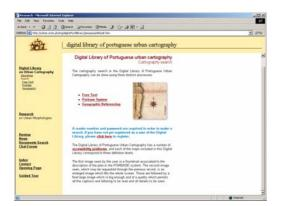
Registration

Access to database

3.2 Types of Search

The cartography research in this Digital Library of Portuguese Urban Cartography is done through the Porbase System using the usual search tools of this system for Internet use and has two different options to search:

4/11



- *Free Text*, search can be done simply by using a word or expression, referring to the archive, place, author or any other terms which are in the cataloguing file.
- Porbase System, the research has access to a cataloguing database structure which allows cartography to be searched from various fields, or from their cross referencing: archive, author, title and classification, place of publication, region, date and word. The researcher has access to the record in the different visibility formats available: description in ISBD format, complete description, shortened description, bibliographic description. These visibility formats are complemented by a small image of the map referenced.

to tak me familie 1	od Neveral Menel Splet	-21	Distanced Statement Statement		1
	Shen grante (State of Grad H-1)			Sheet Streets State of Strat Hand	
and a lot of the lot of the lot of the	and the state of t	5 000		Charles of the second	5
蛇	digital library of portuguese urban cartography		蛇	digital library of portuguese urban cartography	
Digital Library as Ibbas Carloy upby Station State Tex Not State State	Catography search Protection 2-particulation tool 1 - ferrit the search tool tool part proving and the search 2 - form one value to	×	Build Linear an Titler College Canadian Statistic Statistic College College Statistic College Statistic St	Cathography assets Sector 4 Today - print such 1 denotes to avoid adults (of prescribered share have) 2 denotes to avoid adults (of prescribered share have) 2 denotes the sector of the sector (of the sector of the sector	
Restants n (Raw Maphaloper Ratew Rate Rate Rawnawik Sanath Dauf Faran	System rules of the sample in the simplest time, a solution of assigningly specificity proved of a work or expression. The work time and standard or not a samp provide standard series of a solit time of an oppose and time standard solit time standard sector and the solit time standard sector standard solit time provides in the sector series.		for sector or intern Medicatory Restar December Sector Card Anno	[A] 2[in 2] 9 [A] 2[constant 2] 9	
ndan Lented Sented Toop Lented Toop	 Light for access with the paragraphy. For avaraging its the streph they parameter are paragraphic and parameters of the states means that the end of the streph streph that the states are parameters and the strephysics, search with the space means that the strephysics and the strephysics, search with the space means that the strephysics of the strephysics, search with the space means that the dispersion tables and the strength strength strength of the strength strength strength strength strength strength strength within a parameter interparameters to strengthe interparagraph of these logical strength at 100. 		United Control Control Frage Control Frage	3 Powrtans Iona 4 Royles of service prope 5 Routed and the roop Balance	
in the second se	A		a) how	-	

Free Text

Porbase System

Those search methods make it possible to overcome some difficulties, the different spelling of many words in cartography of different eras or different origins.

3.3 Access to Images

A number of Archives and Libraries signed a protocol between the Study Center for Urbanism and Architecture – ISCTE, where they express their permission to digitalize the cartographic documents and to include them in the Digital Library of urban Cartography.

	Start Street Start			Quel plans (in	
	AND MADE INCOME.	B PH			
100	digital library of portuguese what cartography		1217	digital library of portuguese when cartography	
				Aur Daris Nakasi Naji Naji Naji Naji Naji	Ender an example of a set of an example of a set
Andrew Marine Andrews Amerika			Restant Honoran Kanadi Challenge	Ξ.	
	1 1111	Index of a compare line is the compare line in the compare line is the compare lintex lintegra time line is the compare line i	Hanna Hanna Kanaka Tara	Adar Pault Talitanin Maria	The second seco
State States	-		Charles and		

Without Images

With Images

The technical characteristics of the images available in the Digital Library were studied in an attempt to conciliate the following:

- good quality of the images in the various accessibility platforms;
- quick access to these images by Internet;
- controlling the means of access and use of the images;
- safeguarding the interests of the Archives and Libraries.

Each of the maps has various definition and visibility levels.

The first image to be seen by the user is a thumbnail linked to the description of a plan in the Porbase system with.

Cartography search - Free lead -			dai s
the LR theo Pariphas Talk			10
	bent generer Grune	G ()- () () () () () () () () () () () () ()	
iddens 💽 terge jitarbari kuta pojergid	hat an a third the state of the	ibfa83th	24
曲	digital library of j	oortuguese urban cartography	
Digital Library are Unban Cartegraphy Bandho Fran Yan Exhan Brannalis			
	CLASS I MLASS 10	fatime 1	
Research	Titulo	examination (Control (Control Name) do Repriva non projectadas followa) fan a respekt de Comerces e Avigados / Control de Com	
on Urban Morphologies	Escala	Lagrage - De man	
	Publicação	B1 19-14	
	Ownericke Sales	T these . He is passed approved a street. The CBI and	
Review	Notes	Representação sequenciária, com indos das principals porceptos, utilizante effectede registras	
News Decements Search	Regile	TOTTONS, (ALDARUE	
Chat.Forum		LIMMA Paula 10(1)(PMP)	
Index Contact	Cutaiq Forume da magne		
Spening Page			
Solded Inst			
Design of the local division of the local di			
Same Con			
Sec Fall in Long and			

Thumbnail

The second image is an enlargement, which is optimized in three different formats so that it can be seen by equipment with different resolutions. Depending on the quality and size of the original, in most cases these formats enable the details of the plans and most of the captions and lettering to be read. The last image to be visualized has the size and quality that permits all the captions/lettering to be read and all the details of the map to be seen.







475 pixels width

650 pixels width

960 pixels width

4. ACTIVITIES IN PROGRESS

The maintenance and the improvement of the Digital Library of Urban Cartography are realized permanently, to assure the quality, the functionality and the innovation by internet. To offer always new information and knowledge our future activities are focus in:

- Continuation of the research in Archives and Libraries;
- Establish ways of co-operating with other entities who are developing activities in these areas;
- Sign of protocols with new Archives and Libraries to make their cartography assets available in the Digital Library;
- Making technical improvements to the Library in accordance with the international norms and latest technical developments;
- Study new compile methods and improved image quality;
- Develop new functionalities such as advanced search;
- Continuation of activities for the dissemination of the contents of the Digital Library.

5. FUTURE WORK

Developing news mechanisms of search in digital library, like trough a Geographic Referencing System is now the main job of our team and it will be available soon.

Making a search with Geographic Referencing gives you access to the database using maps where the places with cartography in the Digital Library are indicated. Alternatively you can locate any urban center or geographic entity in the Library.

5.1 Requests of the System

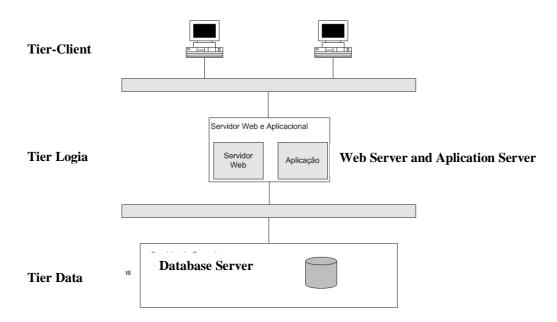
The system of Geoinformation that will be implemented should comply with the following requests:

- Have all the datum related with urban cartography;
- Have a group of servers that allowed the access at the same time by different users by internet – Map server, Web server, datum server;
- Have a database structured;

Model solution to this geoinformation system become in a Clint/Server System were the request information is used through a browser and processed in the server, and then send to the remote user.

5.2 Architecture of the System

The architecture of a system can be seen like a whole of relevant models to describe an object, to permit the construction according the request of quality and to be maintained during of there life time.



5.3 Search by Geoinformation System

The search with Cartographic Referencing uses a set of progressively more detailed maps, where places – urban centers or others – are indicated about which there is Cartography or iconography in this Digital Library of Portuguese Urban Cartography.

Carographic Microsoft Enter		الالغام	File Edit Here Faculture 1	ernet Explorer previded by COD	58
-ma 0 (1 (2)	Quest granter (Inde (J. ()- () () - ()			ten me 2 🖞 ⊅3ant ∲7anna @tata @ @+ 🍇 🚍 + 🔜 @ 3	
telenes 🕷 temp () arban ante phile	engilagi ah 1780 an bendara jeng ah ujah adi tan	- 4 ¹⁰ (m)			-
ale.			Altres 👔 http://ku.dkut/goog.dkahldto-goojaantala.htm		
the	digital library of portuguese urban cartography		team (🖓 🖉 🖉 Manna 🔮 1995 🖉 Sandding 🦓 Colonananan S 🖉 Sandar 🦉 Sandar 🖉 Sandar 🖉 Sandar	
			站	arquivo virtual de cartografia urbana portuguesa	
Bighal Lilensty on Urban Cartography Disation Stantin	Cartography search Geographic References		Acquire Virtual	Pesquisa de cartografia Pesquisa Geografica	
Tan Tail Tuhan			de Cartografia Urbana	1. Selectore a base de debre and overan values in Existe inant	
	This kind of search is in the development and construction phase		Exemute South Lines Exclusion Exclusion	2 Presente so campos da Lunar Personan tatela en tato	
	Click here to start search		Security	Earsyn Tarras de prospera	
insearch n Urban Morphalispen	The catographic search with Catographic Referencing unes a set of progressively more detailed maps, where places – urban cardies or			Autor Titulo	
Unlies Morphologies	others - are indicated about which there is Cartography or iconography in this Digital Library of Portuguese Urban Cartography.		Investigação	Cota	
	The first map of the whole world indicates the places about which there is cardinareafly. After relacting the zone you with to see each, a		de Morfologies Urbanas	Local Ell. Continente	
coments Search	terrer or contragraphy. After senecting the come you want to network, a set of other more detailed maps locates the names of the places to be selected.		VOT 11	Estado / Pais	
at.Eoram			Revista Naticiae	Terjilo	
	There are four of these datalled maps for South America, four for Africa, one for India and four for the Far East.		Pangaina de Tantes Grapo de Discambo	Local	
fex ntext rening Page	Access to the database of this Distal Lineary is still reserved		Score an ancient	Longitude	
sening Page	Therefore, to search from this point you currently need authentication		Indice	Data	
added lane	Depending on the appreciate instituted with the archives and Minutes whose assarts are included in this delabase, fee access will each be possible to this Digital Devey.		Cantaste Abertara	Palaura	
				Apula	
Oire .		Contract Internet	al Done		Sinderaut.

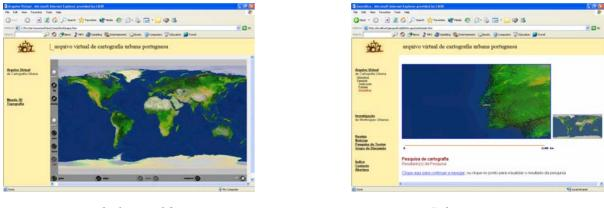
To start search

Window that permit the search

TS10 Geoinformation for the Public Teresa Laranjeira and Vanda França TS10.4 Digital Library of Portuguese Urban Cartography – An Example of a Public System

FIG Working Week 2004 Athens, Greece, May 22-27, 2004 8/11

The first map of the whole world indicates the places about which there is cartography. After selecting the zone you wish to research, a set of other more detailed maps locates the names of the places to be searched. There are four of these detailed maps for South America, four for Africa, one for India and four for the Far East.



Whole World

Select Zone

5.4 Developing Models

Another them in development it's the 3D Model with the possibility to navigate in the image, make search in the database and the visualization the points of search. The language used is Virtual Reality Modeling Language – VRML and include the

The language used is Virtual Reality Modeling Language – VRML and include the Georeferencing linked to the cataloguing database in the Digital Library.

Most of the VRML works with plugging to Netscape or to Internet Explorer and the one that we are testing is Cortona Player.



3D Model Navigate



3D Model Navigate - Georeferencing

6. CONCLUSION

Digital Libraries are essential to make knowledge availed in the world, in particular to developing countries that don't have easy access to traditional libraries and who can take the

advantage of Internet to access information. With an integrated system of information it's possible satisfy all their needs and give them more than they expect.

REFERENCES

- Azevedo, A. 1997, A biblioteca virtual ou precisando olhares sobre o futuro, Collection Bibliothèques, Paris, Éditions du Cercle de la Librarie
- Bertoletti, E. C. 1992, Le catalogage: méthode et pratiques, PÁGINAS a&b (1), p. 113-127, Lisboa, Edições Colibri
- Cazabon, M.; Duchemin, P.; Dussert-Carbone, I.; Moreau, F. 1997, Bibliotecas e sistemas de informação electrónicos em rede, PÁGINAS a&b (1), p. 43-72, Lisboa, Edições Colibri
- Mayayo, C. L.; Calatayud, C. G. 1999, Materiales Cartográficos: Manual de Catalogación, Colección: Instrumenta Bibliologica, Madrid, Arco Libros
- Silva, A. J. 1997, Bibliotecas e sistemas de informação electrónicos em rede, PÁGINAS a&b (1), p. 43-72, Lisboa, Edições Colibri
- Silva, A.; Videira, C. 2001, UML, Metodologias e Ferramentas CASE, Colecção Tecnologias, Lisboa, Editora Centro Atlântico
- Zachman, J. 1987, A framework for Information System Architecture, IBM System Journal vol. 26, n. ° 3

BIOGRAPHICAL NOTES

Teresa Laranjeira. chitect and researcher of The Study Center for Urbanism and Architecture with special interest in Identification and Cataloguing of history cartography of cities of Portuguese origin.

Vanda França. oftware Computer Engineer and researcher of The Study Center for Urbanism and Architecture with special interest in web system development in particular digital Libraries.

CONTACTS

Teresa Laranjeira The Study Center for Urbanism and Architecture – ISCTE Avenida das Forças Armadas 1649 - 026 Lisbon PORTUGAL Tel. + 351 217 903 060 Fax + 351 217 903 060 Email: tavla@iscte.pt Web site: www.urban.iscte.pt Vanda França The Study Center for Urbanism and Architecture – ISCTE Avenida das Forças Armadas 1649 - 026 Lisbon PORTUGAL Tel. + 351 217 903 060 Fax + 351 217 903 060 Email: vsnfa@iscte.pt Web site: www.urban.iscte.pt