Helsinki Finland 29 May - 2 June 2017

A Service Accuracy of GNSS-Derived Heights from Carrier Phase-Based Positioning Techniques for Ellipsodially Referenced Hydrographic Surveys

Dr. Hungkyu Lee, Mr. Geunwoo HAM, Mr. Seonghyeon YUN Changwon National University, Republic of KOREA

> **Prof. Yunsoo CHOI** The University of Seoul, Republic of KOREA

> > Surveying the world of tomorrow -From digitalisation to augmented reality







Surveying the world of tomorrow –

Helsinki Finland 29 May - 2 June 2017

From digitalisation to augmented reality

OUTLINE

INTRODUCTION

II GNSS MEASUREMENTS AND METHODOLOGY

III TEST RESULTS AND DISCUSSION

IV Concluding Remarks





FIG WORKING WEEK 2017 Helsinki Finland 29 May - 2 June 2017

Introduction

Surveying the world of tomorrow -From digitalisation to augmented reality

Organised by





Surveying the world of tomorrow - Helsinki Finland 29 May - 2 June 2017

ONE OF THE MOST SIGNIFICANT ISSUES IN HYDROGRAPHY TODAY IS TO USE THE ELLIPSOID AS THE REFERENCE FOR MEASURING WATER DEPTH.

- Hydrographic survey has traditionally been performed for establishing nautical charts for safety of navigation, but has now a vital role in costal zone management.
- Costal zone encompasses a wide belt along the shoreline including the land and sea.
- Integration of hydrographic and topographic data is essential for the analysis of coastal processes and management decision.
- GNSS derived-heights on land and seas can be readily related to one another by GEOID, HYDRODYNAMIC & TTS MODELS.
- □ The ellipsoid is convenient surface for field surveying, but it has only geometrical meaning.
- The ellipsoidally referenced spatial information should be transformed to geodetic or chart datum.

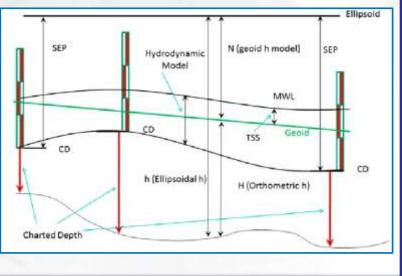


FIG (2014) Ellipsoidally reference surveying for hydrography, Publication No. 62, 62pp.





Surveying the world of tomorrow - Helsinki Finland 29 May - 2 June 2017

From dinitalisation to augmented reality

Some Technical Issues in ERS

- Data acquisition of high accuracy of GNNS
- **GNSS data processing scheme and its accuracy (uncertainty)**
- Vertical separation model (SEP) development and application
- **W** Quality control of vertical offset, GNSS, motion, SEP.
 - Uncertainty associated with offset, GNSS, motion and SEP

V Data archive reference

FIG (2014) Ellipsoidally reference surveying for hydrography, Publication No. 62, 62pp.





Surveying the world of tomorrow –

Helsinki Finland 29 May - 2 June 2017

Gram diaitalication to auromoted conlitu

BACKGROUND & OBJECTIVES

KHOA is currently preparing to introduce the ERS concept to its bathymetric surveys.

Development of a best practice for the GNSS vertical positioning is a prerequisite.

Field trials were performed to collect satellite observables in static and kinematic modes.

The measurements were processed in medium-ranage PPK and PPP modes by two commonly used software (i.e., GrafNav & RTKLib).

To gain some experience and understanding of CPH-based techniques.

To access potential accuracy of the geometric height derived by the techniques.





FIG WORKING WEEK 2017 Helsinki Finland 29 May - 2 June 2017

GNSS Measurement &

Methodology

Surveying the world of tomorrow -From digitalisation to augmented reality

Organised by





Surveying the world of tomorrow -

Helsinki Finland 29 May - 2 June 2017

Gram dialtalization to augmented reality

GNSS POSITIONING TECHNIQUES FOR HYDROGRAPHY

Pseudo-Range (PR)

$$R_i^s = \rho_i^s + d\rho_i^s + c(dt^s - dT_i) + di_i^s + dr_i^s + dm_{i,R}^s + \varepsilon_{i,R}^s$$

2 Carrier-Phase (CPH)

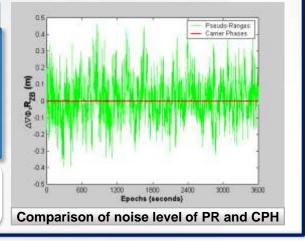
$$\lambda_G \cdot \phi_i^s = \rho_i^s + d\rho_i^s + c(dt^s - dT_i) + \lambda_G \cdot N_i^s - di_i^s + dr_i^s + dm_{i,\phi}^s + \varepsilon_{i,\phi}^s$$

GNSS Techniques depend upon

Type of measurements used for estimation of coordinates (PR Vs. CPH);

Method how errors boxed in the equations are corrected (Point Vs. Relative).

To maximize positioning accuracy, CPH should be used for estimation process.







Surveying the world of tomorrow –

Helsinki Finland 29 May - 2 June 2017

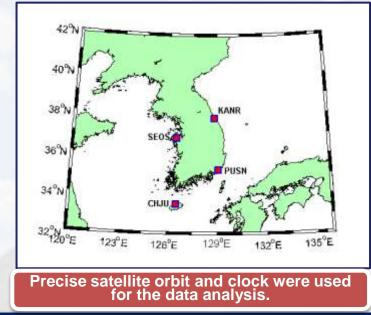
From diaitalisation to auamented realitu

GNSS MEASUREMENTS

Static Case

Kinematic Cases

- Five CORS stations in Korea
- 24 hours GPS data
- Over 250km of baseline length





- Sokkia GRS2600 (dual-frequency)
- 1Hz sampling rate
- 70 min. including 10 min. static session
- Survey Vessel Test
 Three of Sokkia GRX1
 1Hz sampling rate for 2 hours
 Two hours kinematic session









Surveying the world of tomorrow –

Coordination to supported soulity

Helsinki Finland 29 May - 2 June 2017

SOFTWARE AND METHODOLOGY OF ACCURACY EVALUATION

Software#1(SW-1)

- An open source program for GNSS positioning
 Standard and precise positioning algorithms with GPS,
 GLONASS, SBAS, QZSS
- Positioning mode for real-time and post-processing:
 Single, SBAS, DGPS, RTK, PPP

Software#2 (SW-2)

- Commercial post-processing software by Novatel
 Highly configurable processing engine that allows for
 the best possible static or kinematic accuracy.
- Differential and PPP processing
- Support for GPS L1/L2/L2C, GLONASS, BeiDou

Evaluation of achievable accuracy of ellipsoidal height estimated by medium-range PPK and PPP

Medium-Range Baseline PPK

- ✓ CODE precise satellite orbit
- ✓ Estimation of Iono. & trop.
- ✓ Ambiguity float solutions
- Combination of forward & backward processing

Short Baseline PPK

- Generation of reference for accuracy evaluation
- ✓ Ambiguity fixed solutions
- Usage of the nearest base station (e.g., shorter than 3km)

PPP - Kinematic

- ✓ CODE precise satellite orbit
- ✓ CODE 5 sec. satellite clock
- ✓ Ambiguity float solutions
- Combination of forward & backward processing

Comparison!

Comparison!



Platinum Sponsors:

Trimble



FIG WORKING WEEK 2017 Helsinki Finland 29 May - 2 June 2017

Test Results & Discussion

Surveying the world of tomorrow -From digitalisation to augmented reality

Organised by



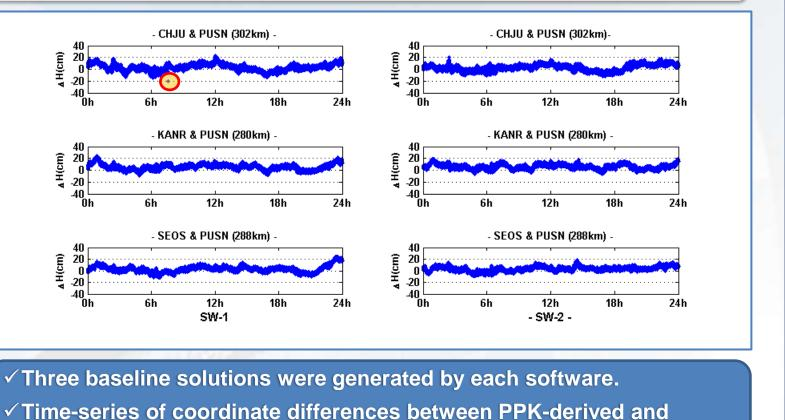


Surveying the world of tomorrow - Hei

Helsinki Finland 29 May - 2 June 2017

a disibelication to exempt a selitu

STATIC TESTS: MEDIUM-RANGE PPK



published height.



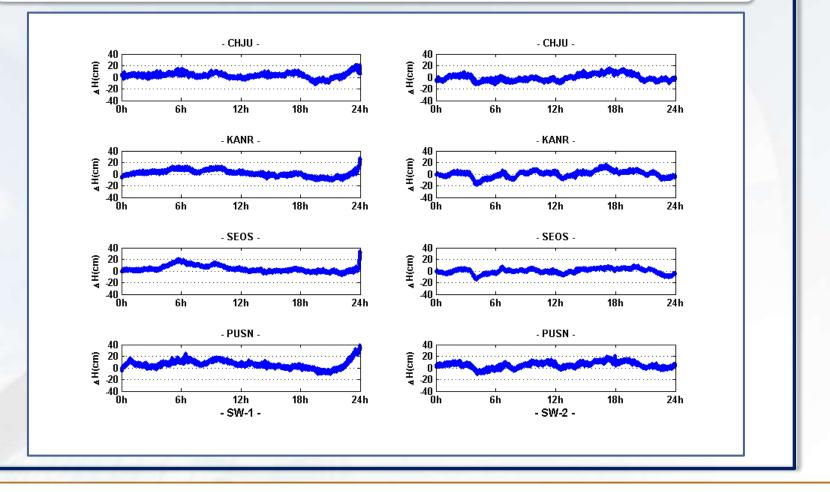


Surveying the world of tomorrow –

Helsinki Finland 29 May - 2 June 2017

liaitelication to supmosted reality

STATIC TESTS: PPP-KINEMATIC





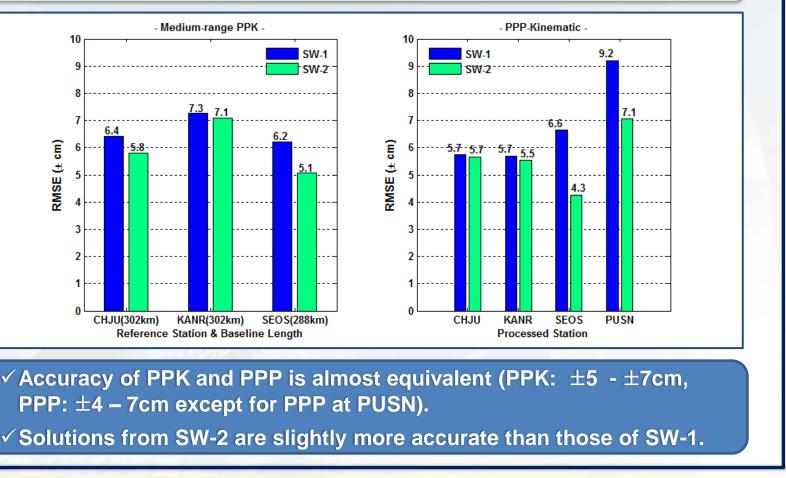


Surveying the world of tomorrow –

Helsinki Finland 29 May - 2 June 2017

Cross disibilization to successful reality

STATIC TESTS: COMPARISON OF RMSE







-60

40

-20

20

40

60

0

East(cm)

Surveying the world of tomorrow –

Helsinki Finland 29 May - 2 June 2017

TURNTABLE TRIAL: AN EXAMPLE OF SW-1 - Reference Vs. PPP -- Medium-Range PPK -60 60 40 40 20 20 North(cm) North(cm) A Π -20 -20 40 40 -60 -60

✓ PPK results was derived with respect to SEOS station: baseline length was about 260Km.

✓ Bias is observed in PPP solution; it seems to be caused by reference epoch difference between IGS08 and KGD 2002.



-60

40

-20

20

East(cm)

40

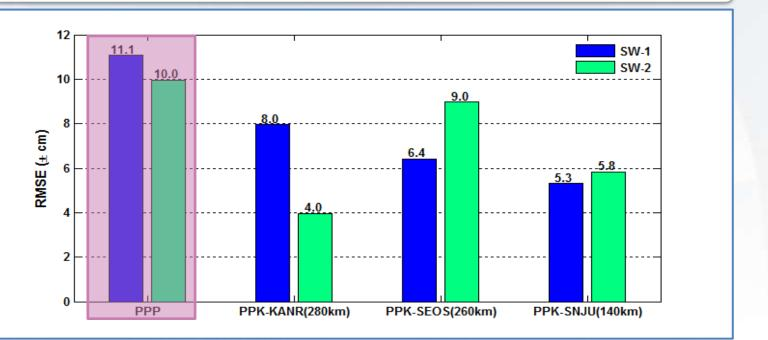
60

0



Surveying the world of tomorrow - Helsinki Finland 29 May - 2 June 2017

TURNTABLE TRIAL: COMPARISON OF RMSE



PPK solutions are slightly more accurate than that of PPP. **in** Accuracy of PPP is around ± 10 cm; that of PPK is better than ± 10 cm **i i i** i Accuracy of PPK-KANR from SW-2 is superior to that of SW-1, but in other two cases SW-1 is a little bit better.





Surveying the world of tomorrow - He

disiteliastics to sue

Helsinki Finland 29 May - 2 June 2017

SURVEY VESSEL TEST - INTRODUCTION



The experiment was conducted around West Nakdong River in Busan, Korea.

GPS observation was made for approximate 2 hours by 3 rover receivers



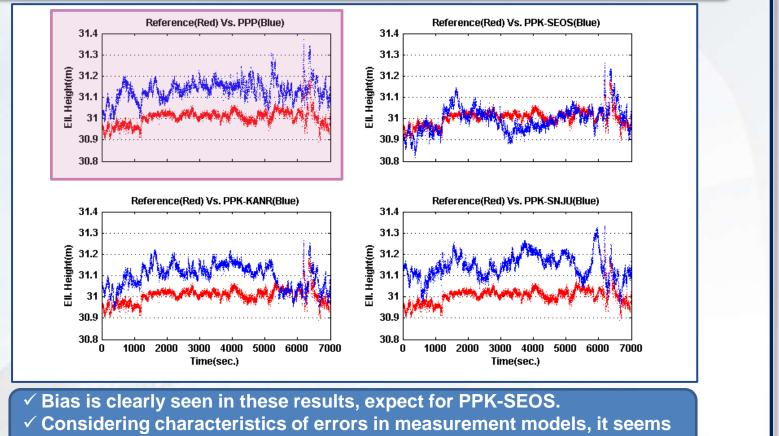


Surveying the world of tomorrow –

Helsinki Finland 29 May - 2 June 2017

Cram disibilization to example d reality

SURVEY VESSEL TEST – COMPARISON WITH REFERENCE



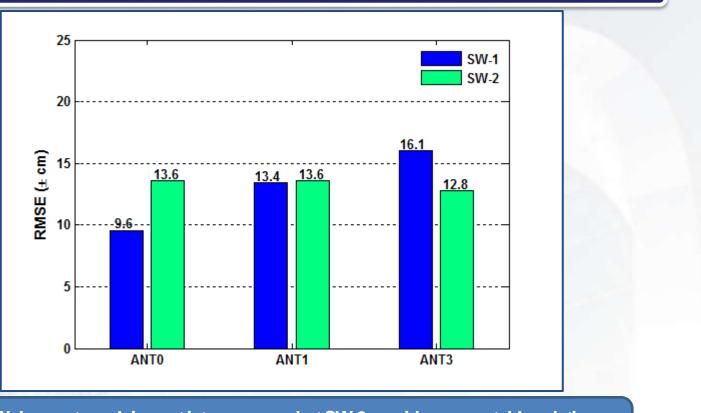
to be induced by residual troposphere





Surveying the world of tomorrow - Helsinki Finland 29 May - 2 June 2017

SURVEY VESSEL TEST: RMSE OF PPP-KINEMATIC



✓ S/W does not much impact into accuracy, but SW-2 provides more stable solutions. \checkmark GNSS-derived height accuracy by PPP ranges from about ± 10 cm to 15 cm.



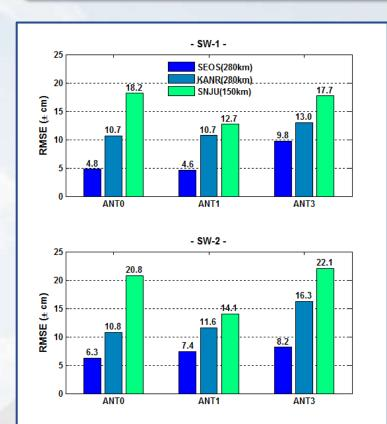


Surveying the world of tomorrow –

Helsinki Finland 29 May - 2 June 2017

Cram disibiliration to exempted reality

SURVEY VESSEL TEST: RMSE OF MEDIUM-RNAGE PPK



- Accuracy highly depends on selection of reference.
- \checkmark PPK is less stable than PPP.
- Baseline distance is not coupled with accuracy.
- This might be residual relative troposphere caused by meteorological condition.

Some meteorological parameters during the test

Site	Temp. (°C)	Humid. (%)
KANR	25 - 26	68 – 75
SEOS	28 - 29	84 – 90
SNJU	31 - 32	59 – 61
Testing Area	27- 30	79 - 86

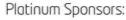






FIG WORKING WEEK 2017 Helsinki Finland 29 May - 2 June 2017

Concluding Remarks

Surveying the world of tomorrow -From digitalisation to augmented reality

Organised by





Surveying the world of tomorrow - Helsinki Finland 29 May - 2 June 2017

CONCLUDING REMARKS

- For future adaptation the ERS concept in Korean hydrographic society, the CPH-based GNSS positioning techniques have been tested in terms of accuracy on static and kinematic mode by using the two software packages.
- ✓ Performance of the two software packages is comparable in both the CPH-based techniques as the accuracy differs only few centimetres level.
- ✓ Although results of the static test is more accurate than those of the kinematic, it is somewhat overestimated because temporal residual tropospheric delay for 24 hours evened out in the RMSE computation.
- ✓ Comparing the medium-range PPK to the PPP, the latter's accuracy is more consistent, and that of the former varies against selection of the reference station.
- ✓ As a consequence of the tests, achievable accuracy of the PPP with 1- σ confidence level is better than ± 16.1 cm, whereas that of the medium-range PPK is around ± 22.0 cm.
- ✓ Because the experiments performed in this study are limited to the number and the size of testing samples, more intensive analysis under various survey conditions are highly recommenced in future for more reliable accuracy assessment.



Platinum Sponsors:

Trimble.



Surveying the world of tomorrow –

Helsinki Finland 29 May - 2 June 2017

From digitalisation to augmented reality

Thank you for your attention



