

Analysis of the Multipurpose Cadastre use for Risk and Disaster Management in Colombia

Sandra RODRÍGUEZ, Daniel PÁEZ, Ricardo CAMACHO, Colombia

EMBRACING OUR SMART WORLD WHERE THE CONTINENTS CONNECT: ENHANCING THE GEOSPATIAL MATURITY OF SOCIETIES

Organized by

Main Supporters











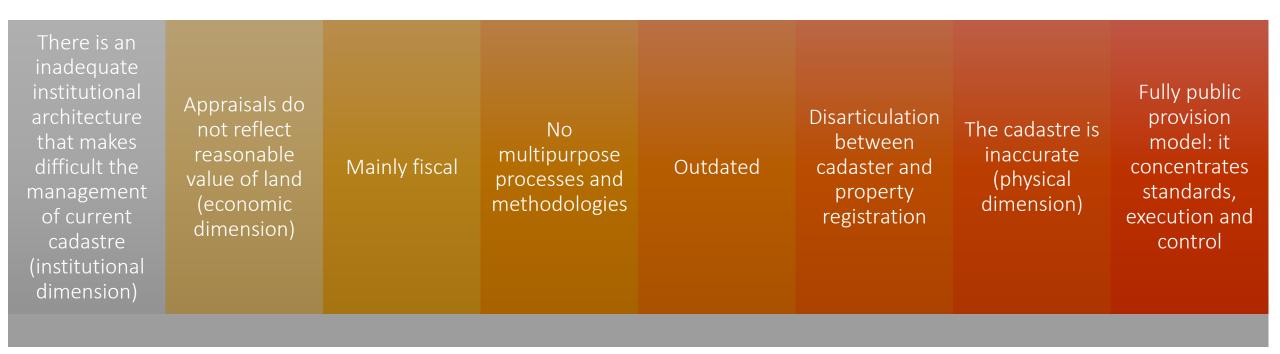
WHERE WE ARE TODAY

Current cadastral management model

EMBRACING OUR SMART WORLD WHERE THE CONTINENTS CONNECT

ENHANCING THE GEOSPATIAL MATURITY OF SOCIETIES

6-11 May 2018, İstanbul

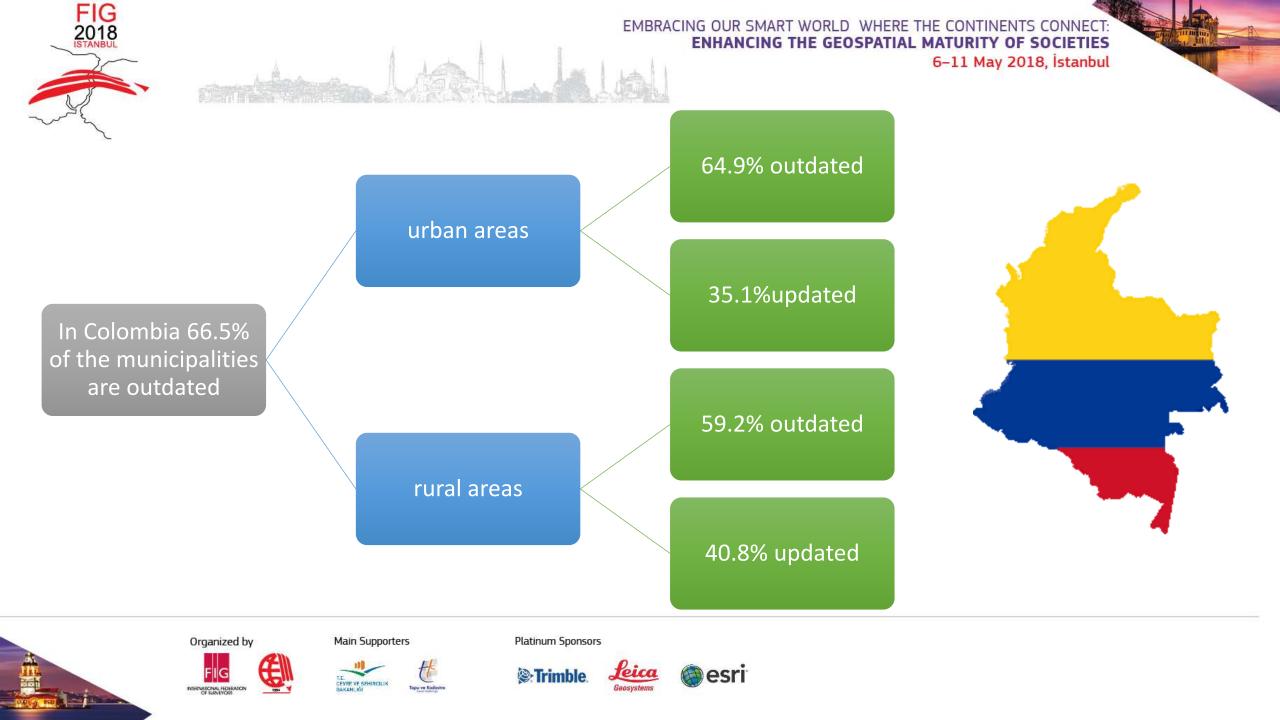














1000 A

CONPES 3859: Multipurpose Cadastre

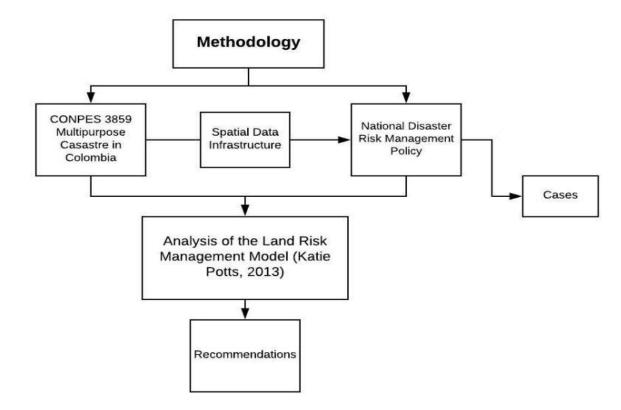
EMBRACING OUR SMART WORLD WHERE THE CONTINENTS CONNECT

ENHANCING THE GEOSPATIAL MATURITY OF SOCIETIES

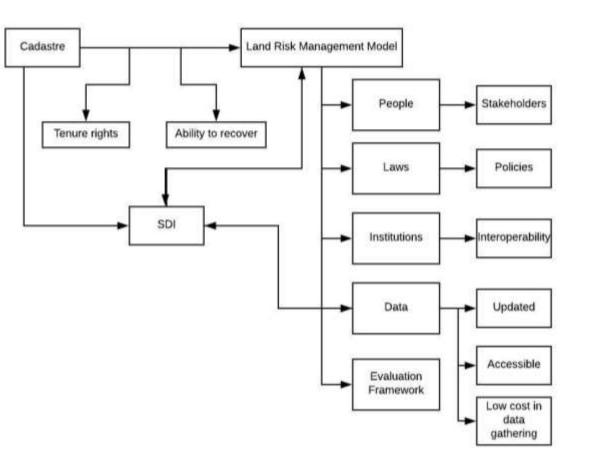
A national cartography plan will be implemented, which will generate a new basic cartography.		Technologi interrelation v generated bet cadastre and re ase 1: Pilot(2016) Phase 2: Initial Expans Phase 3: Final Expanse	will be tween egistry.	There will be third party participation (private, public, academic sectors), which will be in charge of formation, updating, and planning activities. 25% of cadastre survey (2017 – 2018) (2019 – 2023) complete multipurpose cadastre
	registration- e statute will be issued.	8 years for a for		International standards will be adopted, such as ISO 19152:2012 LADM.
Organized by	Main Supporters	Platinum Sponsors	ri	



EMBRACING OUR SMART WORLD WHERE THE CONTINENTS CONNECT: ENHANCING THE GEOSPATIAL MATURITY OF SOCIETIES 6–11 May 2018, İstanbul



METHODOLOGY







METHODOLOGY

The multipurpose cadastre is a fundamental tool to integrate the land administration with the risk management

EMBRACING OUR SMART WORLD WHERE THE CONTINENTS CONNECT

ENHANCING THE GEOSPATIAL MATURITY OF SOCIETIES

6-11 May 2018, İstanbul

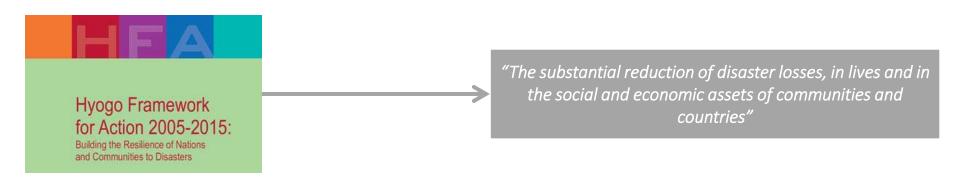






Global efforts to reduce disaster losses

• Hyogo Framework for Action 2005 – 2015



EMBRACING OUR SMART WORLD WHERE THE CONTINENTS CONNECT

ENHANCING THE GEOSPATIAL MATURITY OF SOCIETIES

• Sendai Framework for Disaster Risk Reduction 2015 – 2030



EMBRACING OUR SMART WORLD WHERE THE CONTINENTS CONNECT: ENHANCING THE GEOSPATIAL MATURITY OF SOCIETIES 6–11 May 2018, İstanbul











Organized by

NTERNATIONAL FEDERATIO











EMBRACING OUR SMART WORLD WHERE THE CONTINENTS CONNECT: ENHANCING THE GEOSPATIAL MATURITY OF SOCIETIES 6–11 May 2018, İstanbul







INTERNATIONAL FEDERATIO

Main Supporters

Platinum Sponsors



esri



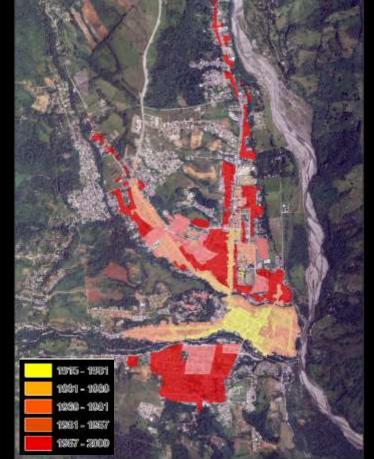
CASE STUDY: MOCOA



EMBRACING OUR SMART WORLD WHERE THE CONTINENTS CONNECT:

ENHANCING THE GEOSPATIAL MATURITY OF SOCIETIES

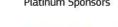
6-11 May 2018, İstanbul



Organized by

INTERNATIONAL FEDERATI

Main Supporters







ENHANCING THE GEOSPATIAL MATURITY OF SOCIETIES **CONCLUSIONS / RECOMMENDATIONS**

• The multipurpose cadastre should be a basic input for the development of disaster risk management policies.

HE CONTINENTS CONNECT

6-11 May 2018, İstanbul

- It is from the cadastre that the necessary characteristics are identified to determine the different types of risk to which a community is exposed.
- After the implementation of such policies, building capacity of interoperability amongst different entities is a must for governments.





Thank you

Organized by

INTERNATIONAL FEDER

Platinum Sponsors



SEVRE VE SEHİRCILİK

Main Supporters

F

Topu ve Kodoste