

## Evaluating & comparing NDVI & NBR indices performance for burned areas in terms of PBIA and OBIA in Aegean Region, Turkey


## <u>Aslı Sabuncu</u>, Haluk Özener

Bogazici University Kandilli Observatory & Earthquake Research Institute, Geodesy Department

## **Outline**

- What is forest fires?
- Where do forest fires take place? / When do forest fires happen?
- How do forest fires spread so quickly? / How can you control a fire?
- Types of forest fires
- Causes of forest fires/ Effects of forest fires
- Forest fires statistics in Turkey
- Remote sensing importance
- Study area
- Methods
- NBR
- NDVI
- Pixel based image analysis
- Object based image analysis
- Results

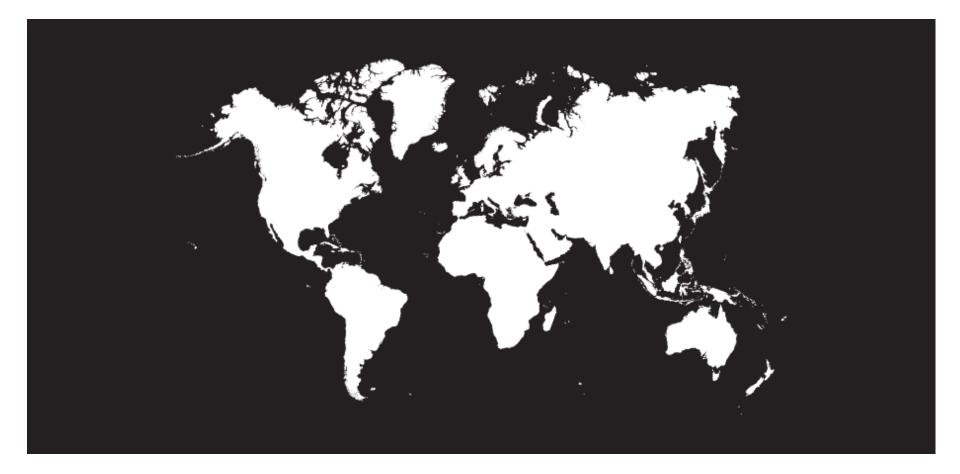
## Natural Hazards /Wildfires



- A forest fire is a natural disaster consisting of a fire which destroys a forested area, and can be a great danger to people who live in forests as well as wildlife. Forest fires are generally started by lightning, but also by human negligence or arson, and can burn thousands of square kilometers.
- A wildfire or wildland fire is a fire in an area of combustible vegetation that occurs in the countryside or rural area.

Wildfires are one of the most destructive natural hazards not only affects the ecosystem adversely but also causes serious problem in economic and social life.

## Where do wild fires take place?



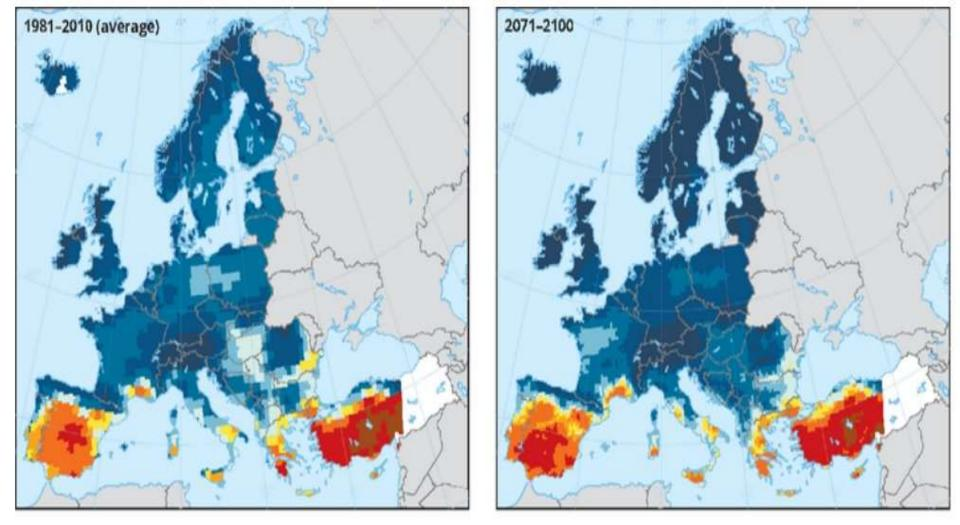
Wild fires take place all over the world.

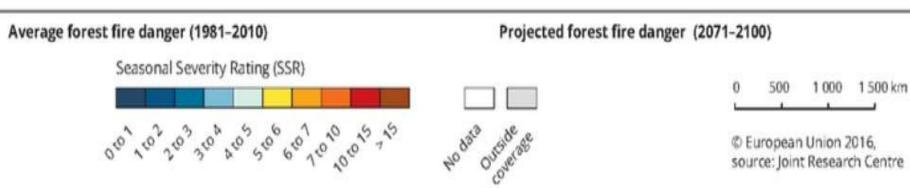
Major fires happen every years in the forests of the United States, Australia and Mediterranean.

## When do forest fires happen?



- Forest fires happen mainly in the summer and autumn.
- They are particularly destructive when there is a drought because branches and twigs die and dry out, creating plenty of fuel for the fire.
- Aegean and Mediterranean regions have been facing forest fires frequently due to continental climate conditions with hot and dry summers.





## How do forest fires spread so quickly?

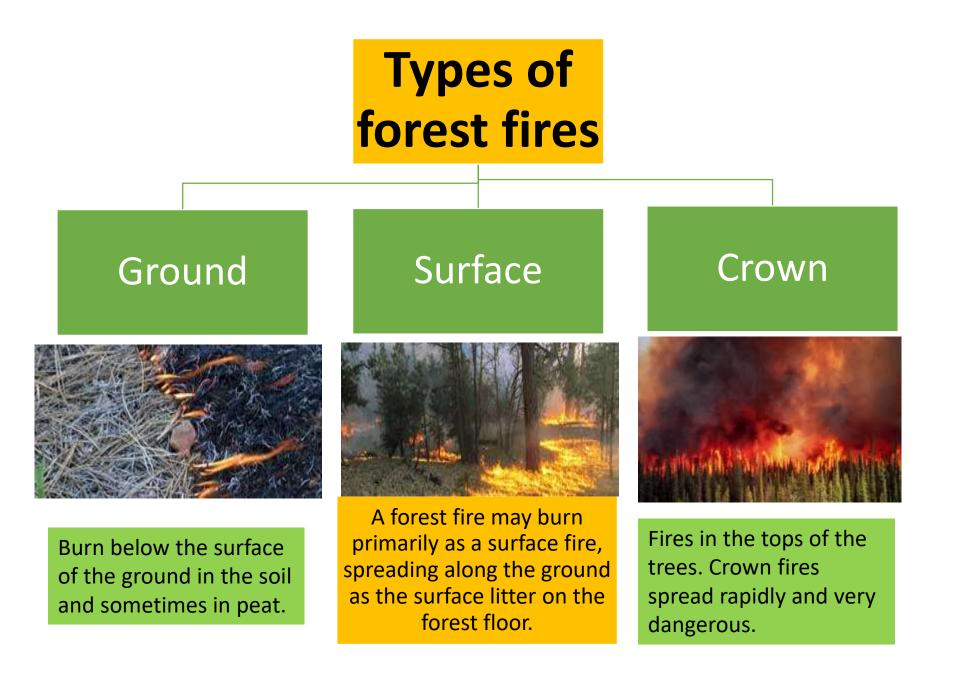
- Wind is a major factor. Some fires spread along the dead leaves and branches at the bottom of trees.
- Also, burning leaves and branches can get blown ahead of the main fire causing smaller fires to start.



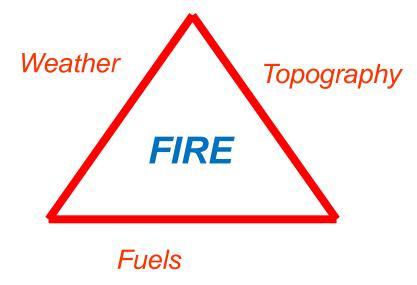


## How can you control a fire?

- Planes and helicopters drop water and chemical fire retardant.
- Fire-fighters create a control line an area where they remove all the fuel so that the fire can't travel across it.
- This can be a barrier like a river or road. They then cut down dead trees to stop them falling across the fire line.
- Drip torches are used to burn the plants between the control line and the fire to remove the fuel.



## **Fire Behavior**



## **Components of Weather**

- Temperature
- Relative Humidity
- Atmospheric Stability
- Windspeed and Direction
- Precipitation

## **Components of the Wildland Fire Environment**

## Topography

- Elevation
- Position on Slope
- Aspect
- Shape of Country
- Steepness of Slope

Fuels

- Fuel Loading
- Size and Shape
- Compactness
- Horizontal Continuity
- Vertical Continuity
- Chemical Content

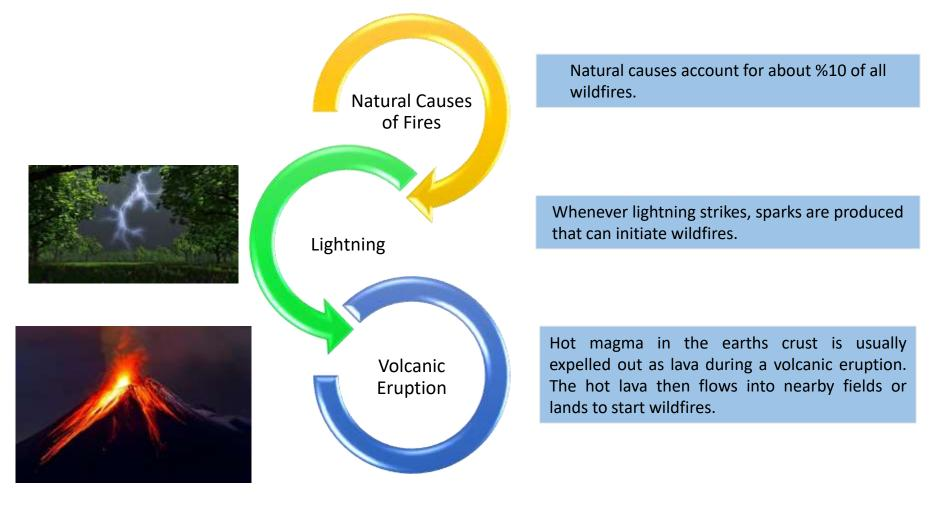
## Causes Of Wildfires

## Human Causes

Natural Causes

### Human causes account for about %90 of all wildfires.



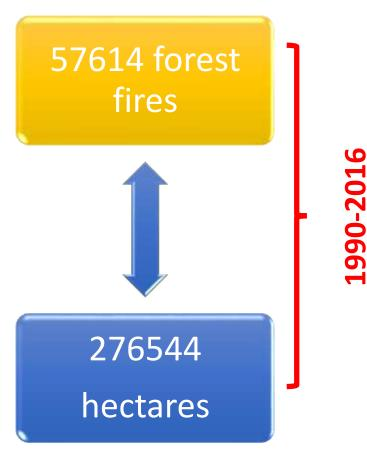


## Effects of forest fire

- Loss of valuable timber resources,
- Loss of biodiversity and extinction of plants and animals,
- Loss of wildlife habitat,
- Loss of natural regeneration and reduction in forest cover,
- Global warming,
- Change in the macroclimate of the area with unhealthy living conditions
- Ozone layer depletion
- Health problems leading to diseases
- Lead to soil erossion
- Loss of livelihood for tribal people and rural area.

## Forest fires statistics in Turkey

In Turkey, the coast line, which starts from Hatay and extends through the Mediterranean and Aegean up to Istanbul, has the highest fire risk. In another words, approximately 57% (12.5 million ha) of Turkey's forest area is located in fire sensitive areas.



## Statistics about wildfires


- Forest fires mostly occur during the period of May-November, particularly in June, July and August.
  - Between 1978 and 2010, the biggest 20 fires occurred in these regions with forest loss ranging from 1200 to 14000 ha.

Year	Fire number	Burnt Area (ha)
1990	1750	13742
1991	1481	8081
1992	2117	12232
1993	2545	15393
1994	3239	30828
1995	1770	7676
1996	1645	14922
1997	1339	6317
1998	1932	6764
1999	2075	5804
2000	2353	26353
2001	2631	7394
2002	1471	8514
2003	2177	6644
2004	1762	4876
2005	1530	2821
2006	2227	7762
2007	2135	11664
2008	2135	29746
2009	1793	4679
2010	1861	3317
2011	1954	3612
2012	2450	10455
2013	3755	11456
2014	2149	3117
2015	2150	3219
2016	3188	9156

## Seferihisar forest fire 10/08/2009



## 700 hectares forest lands burned



Study Area

Seferihisar is located between  $26^{\circ}45'00''E - 27^{\circ}01'30''E$  longitudes and  $38^{\circ}17'00''N - 38^{\circ}02'00''N$  latitudes. The district is bordered by Urla in the northwest and north and is neighbor to the Menderes district in the east. The surface area of Seferihisar is  $380 \text{ km}^2$ . Seferihisar is located in the Mediterranean macroclimate in terms of climate characteristics and has an average temperature of  $17^{\circ}C$ , with an average temperature of  $8^{\circ}C$  in January and  $27^{\circ}C$  in July



## Datasets



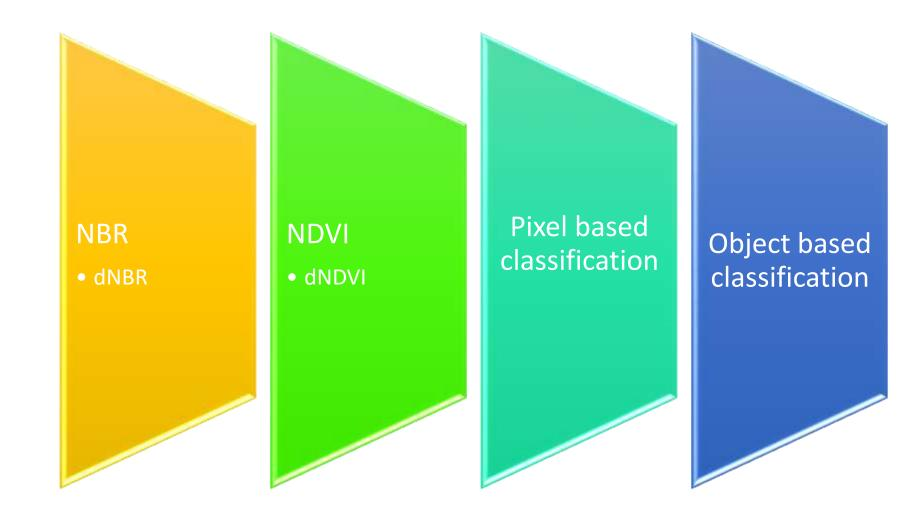


Satellites	Acquisition Date	Spatial Resolution	Sensor
Landsat 5	26/07/2009	30 m	L5
Landsat 5	14/08/2009	30 m	L5

## **Remote Sensing Importance**

- Remote sensing technology can be used in different phases of fire management which are risk estimation, detection and assessment.
- Remotely sensed data provide rapid, accurate and reliable information for post – fire damage analysis with being spectrally sensitive to surface vegetative characteristics and structure.
- Multi temporal data acquisition and synoptic viewing capability are possible with remote sensing satellites.

Methods




## Vegetation/Burn Index NBR- Normalized Burn Index

- Normalized Burn Index is a commonly index used to detect burned area and some special cases burn severity.
- NBR developed by Key and Benson in 1996 is an algorithm that utilizes the ratio between two reflectance bands (4 and 7) from Landsat 5/7.
- NBR formula is very similar to that of NDVI except it uses the NIR and SWIR band.
- NBR is expressed by mathematical formulas obtained using near-infrared (NIR) and short-wave infrared (SWIR) bands.


$$NBR = \frac{(NIR - SWIR)}{(NIR + SWIR)}$$

## Vegetation/Burn Index NBR- Normalized Burn Index





## (dNBR) Differenced Normalized Burn Index



- NBR is particularly sensitive to the changes in the amount of live green vegetation, moisture content, and some soil conditions which may occur after fire.
- We used the differenced NBR (dNBR) in this study since it has been shown to perform at least as well if not better than other index differencing change detection methods in capturing the spatial complexity of severity within fire perimeters.
- (DNBR) is obtained by subtracting the indices of burned intensity normalized before and after forest fire from each other.
- The difference value which was calculated is 703 ha for the burned areas.

## Vegetation/Burn Index NDVI- Normalized Difference Vegetation Index

• For creation of risk map and determination of vegetation pattern situation normalized difference vegetation index (NDVI) image was produced.

 $NDVI = \frac{NIR - Red}{NIR + Red}$ 

• In this study, prefire and postfire NDVI were calculated. In prefire image the bright white part indicate that there was a high vegetation. In the postfire image, dark pixel part indicates that there was no or low vegetation.

## NDVI- Normalized Difference Vegetation Index

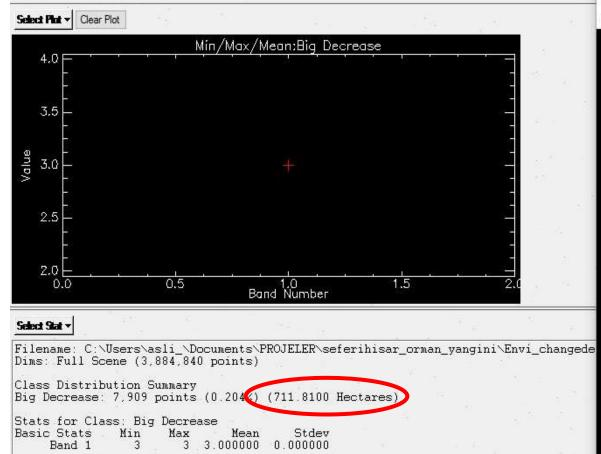
Pre-fire NDVI

Post-fire NDVI




Class Statistics Results: Envi\_changedetection\_ndvi\_diff

File Options




#1 Band 1:Envi\_changedetection\_nd... — □ ×
File Overlay Enhance Tools Window

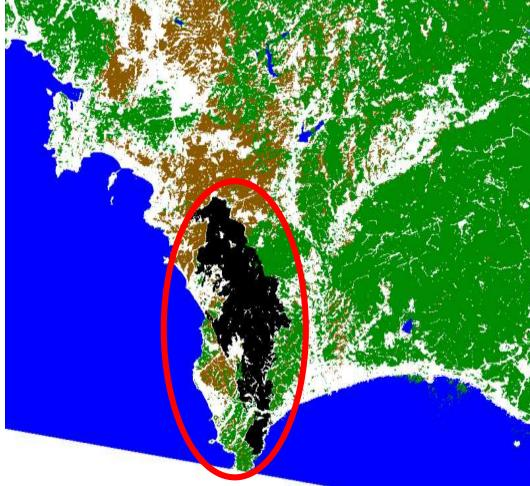


✓ In vegetation classification, the unhealthy and burned vegetation seems to be black to grey red in the false color composite image.

- ✓ Besides NDVI and NBR indices, supervised classification method was used to classify the image.
- ✓ For pre and post fire images, false color composition using 432 (RGB) bands of Landsat was used.
- ✓ In vegetation classification, the healthy vegetation reflects or radiates the infrared light strongly and it seems to be bright red in the false color composite image.

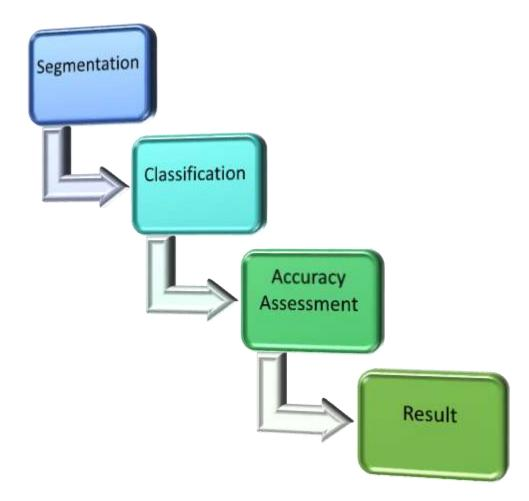


## analysis Pixel based image




- Pixel based image classification
  is an analysis intented to make
  clusters and classes in a multi
  dimensional spectral space,
  using image pixels of
  multispectral satellite imagery.
- Post-fire satellite image was classified by maximum likelihood algorithm.
- 5 main classes were produced (sea/lake, burned area, vegetation, urban and soil).
- The calculation after the classification is 699 ha. For the burned areas.

## Object based image analysis



## **Segmentation**

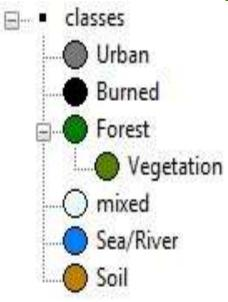


In the first phase of OBIA application, *multi-resolution segmentation* was applied.

The most convenient parameters (such as scale, color, shape, smoothness and compactness) were chosen to obtain the objects in case study area.

Scale	Shape	Compactness
80	0.5	0.4

## Obia-Classification



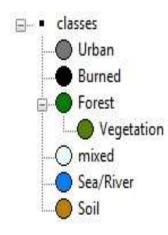


## **Obia-Accuracy Assessment**



## Obia-Classification

The calculation after the classification is 714 ha. for the burned areas.





## **Results & Discussion**

- According to results of this study, analysis of remotely sensed data provided valuable information for determination of the damaged areas after the forest fire occurred in Seferihisar District.
- Different methods were applied to analyze pre-and post- fire Landsat 5 satellite imagery in order to detect the burnt and affected areas.
- Spatial distribution of burnt and affected areas showed a strong relation with NBR data NDVI data and ground truth information.
- Integrated usage of remotely sensed data and ground truth information give valuable information about spatial distribution and areal extends of the fire damages.

## References

- <u>http://www.ntv.com.tr/galeri/turkiye/izmirde-orman-yangini,64XrxrYjFkGDpFdHbc-EsQ/-ebKu3-J-000tkknnZqPiQ</u>
- Key C.H., Benson N.C., (2006), Landscape assessment (LA) sampling and analysis methods. USDA Forest Service, Rocky Mountain Research Station, General Technical Report RMRS-GTR-164-CD.
- Lentile L.B., Holden Z.A., Smith A.M.S., Falkowski M.J., Hudak A.T., Morgan P., Lewis S.A., Gessler P.E., Benson N.C., (2006), Remote sensing techniques to assess active fire characteristics and post-fire effects. International Journal of Wildland Fire 15, 319-345. Doi: 10. 1071/WF05097.
- Picotte, J.J., Robertson, K.M., (2009), Accuracy of remote sensing wildland fire-burned area in Southeastern U.S. Coastal Plain Habitats.
- Soverel N.O., Perrakis D.D.B., Coops N.C., (2010), Estimating burn severity from Landsat d NBR and Rd NBR indices across western Canada. Remote sensing of Environment 114, 1896-1909. Doi: 10.1016/J.RSE.2010.03.013.
- Van Wagtendonk, J.W., Root, R.R., Key, C. H., (2004), Comparison of AVIRIS and Landsat ETM+ detection capabilities for burn severity. Remote Sensing of Environment 92, 397-408. Doi: 10.1016/J.RSE.2003.12.015.
- Wulder, M.A., White J.C., Alvarez, F., Han, T., Rogan, J., Hawkes, B., (2009) Characterizing boreal forest wildfire with multitemporal Landsat and LIDAR data. Remote Sensing of Environment 113, 1540-1555. Doi: 10.1016/J.RSE.2009.03.004.
- https://www.mgm.gov.tr/FILES/genel/brosurler/orman-yangin.pdf

# QUESTIONS ?







Main Supporters



Platinum Sponsors



feica 🚳 esri

## Thank you for your interest