

6-11 May 2018 ISTANBUL

EMBRACING OUR SMART WORLD WHERE THE CONTINENTS CONNECT:

ENHANCING THE GEOSPATIAL MATURITY OF SOCIETIES

Approaches in Nepal

10th May,2018

Paula Dijkstra

Danilo Antonio

Raja Ram Chhatkuli

Eva-Maria Unger

Wondimagegm Tesfaye Beshah

Shristee Singh Shrestha

Christiaan Lemmen















6-11 May 2018 ISTANBUL

EMBRACING OUR SMART WORLD WHERE THE CONTINENTS CONNECT:

ENHANCING THE GEOSPATIAL MATURITY OF SOCIETIES

Introduction



Nepal is mountainous country due to which one of the major challenge of land is its topography



ORGANISED BY













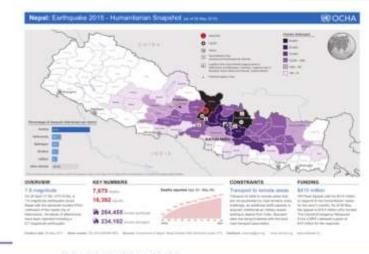
6-11 May 2018 ISTANBUL

EMBRACING OUR SMART WORLD WHERE THE CONTINENTS CONNECT:

ENHANCING THE GEOSPATIAL MATURITY OF SOCIETIES

Introduction

- New constitution in September 2015.
- Nepal was declared as a federal democratic republic and is going through State restructuring.
- Massive earthquake occurred in April, 2015 which added further complexity to the existing complex land governance in Nepal.
- Nearly 9000 people were killed; 9,00,000 houses completely and partially destroyed.
- For reconstruction and rehabilitation,
- i). Relocation of households from the identified vulnerable sites,
- ii). Integrated settlement planning and
- iii). Secure tenure for informal & non-formal tenure holders.
- Then, a Fit-For-Purpose Land Administration was felt necessary.



















6-11 May 2018 ISTANBUL

EMBRACING OUR SMART WORLD WHERE THE CONTINENTS CONNECT:

Key Interventions

Key Interventions

Study of all existing land tenure typologies

Develop land policy for a good land governance

Fit for Purpose Land **Administration Country Engagement Strategy**

Objectives

Identify key issues related to exiting land tenures and their security concerns

Design land policy to protect land ownership and secured tenure, use, management, property rights and administration, and administrative structures.

Design a Strategy to implement the land policy in the Country context

Results

Research Report (English and Nepali)

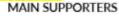
Revised Land Policy document (Nepali and English)

FFPLA Country level Engagement Strategy document (English and Nepali)

ORGANISED BY





















6-11 May 2018 ISTANBUL

EMBRACING OUR SMART WORLD WHERE THE CONTINENTS CONNECT:

ENHANCING THE GEOSPATIAL MATURITY OF SOCIETIES

Key Interventions

FFPLA in Post EQ Land Management and Land Tenure

Security



Integrated Settlement Planning (Jilu)



Identification, Verification and Recording of Informal Tenure (Phulappa)





Relocation from Vulnerable Sites (Boshimpa/ Pani Pokhari; Bulungkhani)







MAIN SUPPORTERS















6-11 May 2018 ISTANBUL

EMBRACING OUR SMART WORLD WHERE THE CONTINENTS CONNECT:

ENHANCING THE GEOSPATIAL MATURITY OF SOCIETIES

Partnership

- •Ministry of Agriculture, Land Management & Cooperatives: Lead land policy formulation
- National Reconstruction Authority & its local office: Coordination in post EQ disaster reconstruction, policy improvement, infrastructure development
- Department of Survey and its local district office, Dolakha: Test
 Implementation of FFPLA using low cost QGIS/ STDM based LIS system
- •Kadaster International: Technical and Financial Support in implementing participatory enumeration & STDM in post EQ land & tenure management
- Community Self Reliance Centre (CSRC): Tenure typology, multi-stakeholder consultations in land policy development & designing FFPLA Strategy
- Human Rights Awareness and Development Centre (HURADEC): Data collection, local coordination and STDM analysis in post earthquake land and tenure management
- •Community members, ward leaders, Mayors, all government bodies, especially the survey department, Caritas provided the information and gave their trust to Huradec















6-11 May 2018 ISTANBUL

EMBRACING OUR SMART WORLD WHERE THE CONTINENTS CONNECT:

ENHANCING THE GEOSPATIAL MATURITY OF SOCIETIES

Process

Gender sensitive

Technical
Assistance
on
Relocation Plan

Legal/Conveyancer

Pro-poor

Awareness Raising Meetings

Networking

Stakeholder Meetings

Participatory Enumeration

STDM

Information boards

Supporting Grievances lodgement

Technical
Assistance
On
Integrated
Settlement
Planning





















6-11 May 2018 ISTANBUL

EMBRACING OUR SMART WORLD WHERE THE CONTINENTS CONNECT:

ENHANCING THE GEOSPATIAL MATURITY OF SOCIETIES

Panipokhari

No HHQ

1

No FQ & Farms

40

Community Meeting

İġİ

District Meeting



Jilu PILOT 2

No HHQ

1

81

No FQ & Farms

40

0

Community Meeting

İţİ

District Meeting



Done

Phulappa

PILOT 3

No HHQ



320

No FQ & Farms



1271

Community Meeting



Done

District Meeting



Done

Bulungkhani

PILOT 4

No HHQ



80

No FQ & Farms



87

Community Meeting



Done

District Meeting



Done























6-11 May 2018 ISTANBUL

EMBRACING OUR SMART WORLD WHERE THE CONTINENTS CONNECT:

ENHANCING THE GEOSPATIAL MATURITY OF SOCIETIES























6-11 May 2018 ISTANBUL

EMBRACING OUR SMART WORLD WHERE THE CONTINENTS CONNECT:

ENHANCING THE GEOSPATIAL MATURITY OF SOCIETIES



UNSPHABITAT







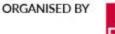
DOLKHA HOUSEHOLD¹ ENUMERATION QUESTIONNAIRE

दोलखा घरध्री गणना प्रस्नावली

Sec.17.07.2017

	A. ENUMERATION गणना	
1.	Questionnaire number+ प्रश्नावली नम्बर	
2.	Name of enumerator* (Last name, other names) तस्यांक संकलकको (घर, नाम)	
3.	English date of enumeration (dd/mm/yyy) • तथ्यांक संकलन अंग्रेजी मिति (गरी/ महिना/सास)	
4.	GPS ID number जि. पि. एस आइडी नम्बर	
5.	Camera ID number स्थानरा आइडी नम्बर	

B. RESPONDENT उत्तरदाता			
6. Name (Last Name, other names+) यर, नाम			
7. Mobile number मौबाईल नम्बर			
8. Gender• तिग	☐ Female महिला (1)		
- 10000000	☐ Male gew (2)		
	☐ Other अन्य (3)		





















6-11 May 2018 ISTANBUL

EMBRACING OUR SMART WORLD WHERE THE CONTINENTS CONNECT:

ENHANCING THE GEOSPATIAL MATURITY OF SOCIETIES

























6-11 May 2018 ISTANBUL

EMBRACING OUR SMART WORLD WHERE THE CONTINENTS CONNECT:

ENHANCING THE GEOSPATIAL MATURITY OF SOCIETIES



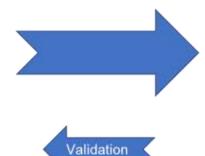


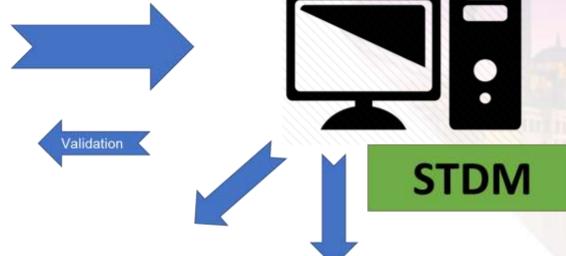
DOUGH HOUSEHOLD SHAMBHYTON SEESTICHHANKS

HEE!	ant.	নীৰ	real contracts	90	are:	an i
		KC-1				
		n-0.				

A, SHUMDUTUS TRUE		
1. Special proper tumbers' moment server.		
North of encounter Not represent the entry Inter represent the entry Inter the entry		
Programme of the companion (Agricultural) of the companion (Agricultural)		
हैं, 170 to summer कि ति एक अनुसी सरका		
I. Carried turber monte popil area		

E. hans class have other names of NE. HER. 7. Makin number attempt page.		- 1
I Servery DI	II Permis effect (I) II Mars Spir (I) II Orac Spir (I)	
	A STATE OF THE STA	





	нн	Persons	Farms
Pilot 1	80	190	155
Pilot 2	73	250	87























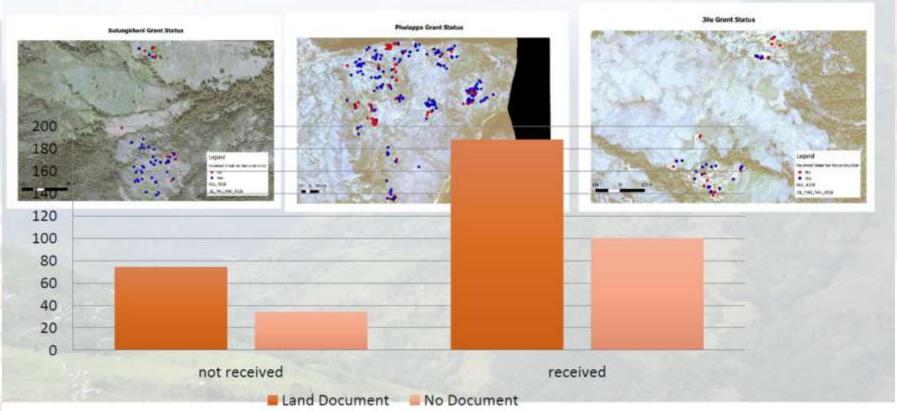


6-11 May 2018 ISTANBUL

EMBRACING OUR SMART WORLD WHERE THE CONTINENTS CONNECT:

ENHANCING THE GEOSPATIAL MATURITY OF SOCIETIES

Key Findings 1: 1/3rd HH have not received Grant















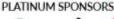


















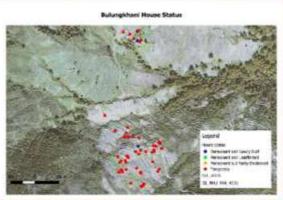


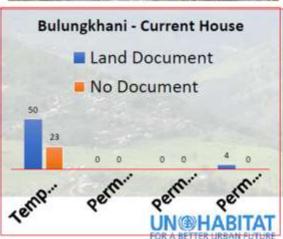
6-11 May 2018 ISTANBUL

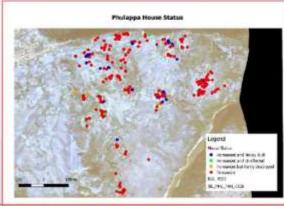
EMBRACING OUR SMART WORLD WHERE THE CONTINENTS CONNECT:

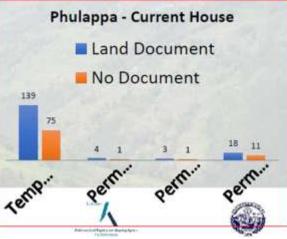
ENHANCING THE GEOSPATIAL MATLIPITY OF SOCIETIES

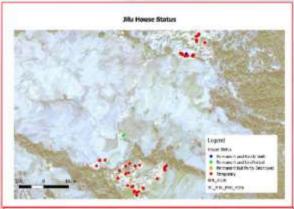
Key Findings 2: 1/3rd HH do not have land document











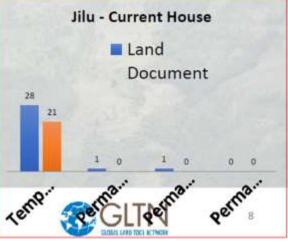






















FIG Congress 20

6-11 May 2018 ISTANBUL

ENHANCING THE GEOSPATIAL MATURITY OF SOCIETIES

Key Achievement

- NRA recognized and owned the achievements
 - Relocation Plan of Boshimpa/ Panipokhari approved
 - Integrated Settlement Plan of Jilu approved
 - Relocation Plan of Bulungkhani under consideration
- Land and Tenure status for informal tenure holders in Phulappa identified
- The government knows where the people are, the people know where the government is and what the government is doing for them
- Participatory Enumeration process for Formal and Informal tenures using satellite imagery and hand held GPS developed
- Customized STDM tool developed for houses and farm information
- Capacity Development (Training, Workshop, Seminar, Symposium, Handbooks)
- National dialogue platform on land issues activated; Partnership and Mutual trust between different land stakeholders created















6-11 May 2018 ISTANBUL

EMBRACING OUR SMART WORLD WHERE THE CONTINENTS CONNECT:

ENHANCING THE GEOSPATIAL MATURITY OF SOCIETIES



Thank you!











