SMART SURVEYORS FOR LAND AND WATER MANAGEMENT

CHALLENGES IN A NEW REALITY



WORKING WEEK 2021 20-25 JUNE

Paula Dijkstra, Rohan Bennett, Eva-Maria Unger, Mila Koeva, Emma Fokt, Christiaan Lemmen

Paper 11109

Fit For Purpose Land Administration Implementation: Experiences & Lessons Learned





















FIG Commission 7 & SDGs: Land Rights for all

- FIG Working Week 2019 Rudolf Staiger (Plenary Session)
 - Targets for 2030 are ambitious
 - Not enough time / money for a classical cadastre
 - Faster solutions needed to adapt to specific needs
 - ! Warning ! Not a ready-to-use-solution
 - Needed: best practice examples and textbooks
- Role FIG + FIG Commission 7
 - Offer platform for stakeholders
 - Be a link between stakeholders
 - Build capacity on FFP LA















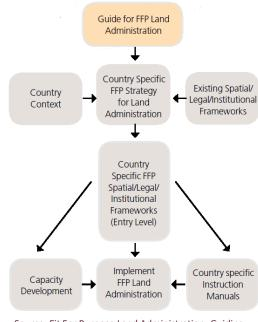






Country Implementations

- Since 2016 Increase of FFP LA implementations
- Experiences shared during conferences / meetings
- Frequently mentioned issues:
 - Maintenance of the data
 - Scaling up
 - Incremental improvement



Source: Fit For Purpose Land Administration: Guiding Principles for Country Implementation

- What are similarities when implementing in different places?
- Can patterns be identified?
- How can these patterns help with further development and achieving land rights for all?

















'Fit For Purpose Land Administration: Experiences & Results'

Towards a publication

















Why an FIG Publication?

- Opportunity to (re) use the input of the special issue of the Land Journal
- To reflect on what happened after publication 60 was published
- To share best practices from different perspectives
- (Region, country, gender, local, national, global, roles, stakeholders (NGO, private sector, policy makers) etc)
- To describe lessons learned
- Describe paths for continuation















SMART SURVEYORS FOR LAND AND WATER MANAGEMENT



Partners:

- GLTN
- Kadaster International
- Cadasta
- Land Equity International
- Meridia
- ... additions are welcome!





Brazil









Colombia





Interviews with FIG Community

Background

Anthony Gakobo

Dimitris Rokos

Emmanuel Nkurunziza

Charisse Griffith-Charles

Frank Pichel

Jossam Potel

Leive Bjarte Mjos

Stakeholder

Simon Ulvund

Frank Byamugisha

Mila Koeva

Zerfu Hailu

Clarissa Augustinus

Budi Martono

Julian Quan

Marisa Balas

Regions

Jorge Munoz

Local / National / International

Brent Jones

Matt Delano

Fabrice Kossou Pedro Nel Ospina

















Interview Structure

- Involvement with FFP LA
- Approach of FFP LA
- Results of FFP LA, according to the three frameworks
- Lessons Learned & Recommendations
- Conclusion

Processing & Approving of the interviews

















Identified red threads

- Importance of political will to be succesful
- Confirmation that it works, many pilots have proven the approach
- Participatory approach increases quality and reduces conflicts
- Legal framework is though, but when it is arranged it is a catalyst to scale up
- Multi-sectoral approach boosts the process
- Transition from completing data collection to (magnitude of) maintenance requires attention
- Lack of structural funding for scaling up efforts
- The next generation will make the change

















Next steps

- Bundling the red threads
- Define pathways to further accelerate efforts to document, record and recognize people to land relationships in all forms.
- Links to further (in-depth) reading
- Recommendation from FIG to the land professionals and beyond

 Towards a printed publication & online (regularly updated) publication











