

# Volunteering for the Future Geospatial Excellence for a better living

Rudolf Staiger
FIG-President






# Content

- 1. Welcome
- 2. Motto of the Congress
- 3. The impact of COVID on FIG
- 4. FIG Congress 2022

Motto of FIG-Congress 2022



**Volunteering for the Future** 

\_

**Geospatial Excellence for a better living** 

#### The Motto of my presidency



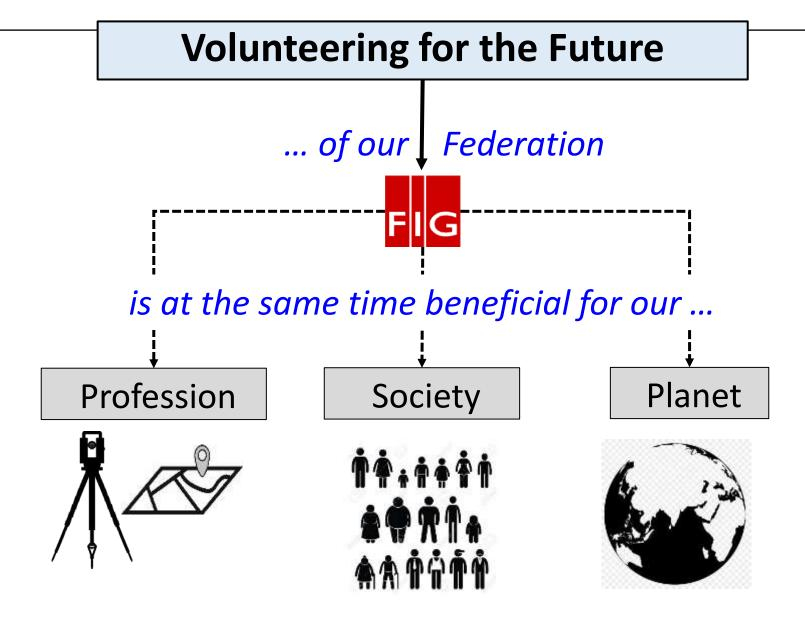
# **Volunteering for the Future!**

#### 2 questions ...

- ➤ Why volunteering??
- ➤ Volunteering for the future of what ...??







# How to volunteer?

- To **promote** FIG in our professional environment
- To participate in FIG Working Weeks and Congresses
- To encourage and motivate others to participate in FIG events and activities.
- To contribute actively to our events
- To participate actively in the work of our Commissions,
   Working Groups, Networks, and Task Forces.
- To assume responsibility as the Officer of a Commission, Network or Task Force.
- To **support** the next generation of FIG members

# Changes in our profession → yesterday <> today

2020

1990 and before

**Spatial data** 

Geo data is a public good with a significant economical value!

Geo data with

ou
restricted access!
intentionally raisified:

surveyor

important for the infrastructure of the entire society

"main customers"
state administration / military





# Changes in our profession → yesterday <> today

2020

**Spatial data** 

Geo data is a public good with a significant economical value!

surveyor

important for the infrastructure of the entire society

Geospatial Excellence for a better living



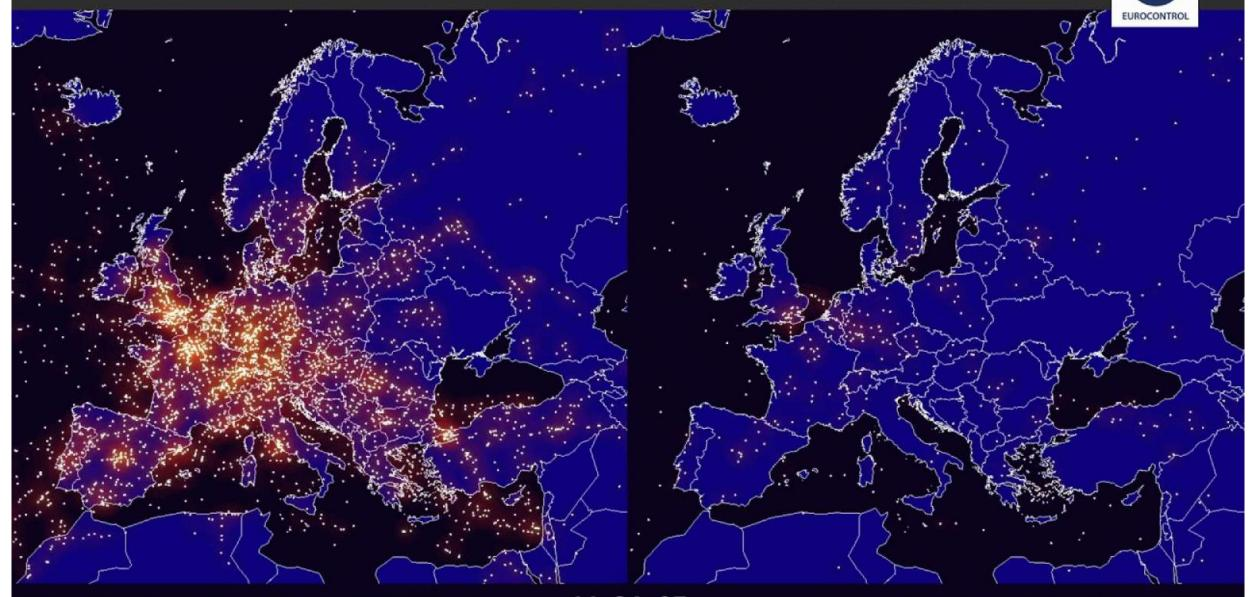






### Sunday 29 March 2020





Number of airborne flights in ECAC: 2928

11:26:03

Number of airborne flights in ECAC: 341

The impact of COVID on our ... Private Professional Personal Life Life FIG - Life





#### Ukraine

24<sup>th</sup> February: Russian military forces invaded Ukraine and this war is still ongoing

1st March: FIG-Council published a statement disapproving this hostile act and

requesting the Russian government to stop this immediately!

However we did not expel our 5 Russian members (2 MA, 1 AF, 2 AC)

#### The FIG Statutes are very clear

- 2.2 The Federation shall **abstain** from any interference in questions of a political, racial or religious nature.
- 2.3 The Federation shall **not permit** any of its activities **to be influenced** by statements or actions of a political, social or religious nature.

FIG is also member of ISC = International Science Council

#### Ukraine

Due to the special situation / location of the hosting country Poland FIG Council decided

- 1. FIG-Council declared that Russian delegates and participants are **not welcome** at the Congress 2022 in Warsaw (Poland)
- 2. We did **not accept** registrations from Russia
- 3. We **rejected** Russian abstracts for presentation (they arrived before the 24<sup>th</sup> Feb)

#### Ukraine

- Before the 24<sup>th</sup> of February we discussed about *COVID19* and how it will affect our Congress?
- After the 24<sup>th</sup> of February we discussed in addition ... *Ukraine*

At this point I want to say a big thank you to our local organizers from Poland ...

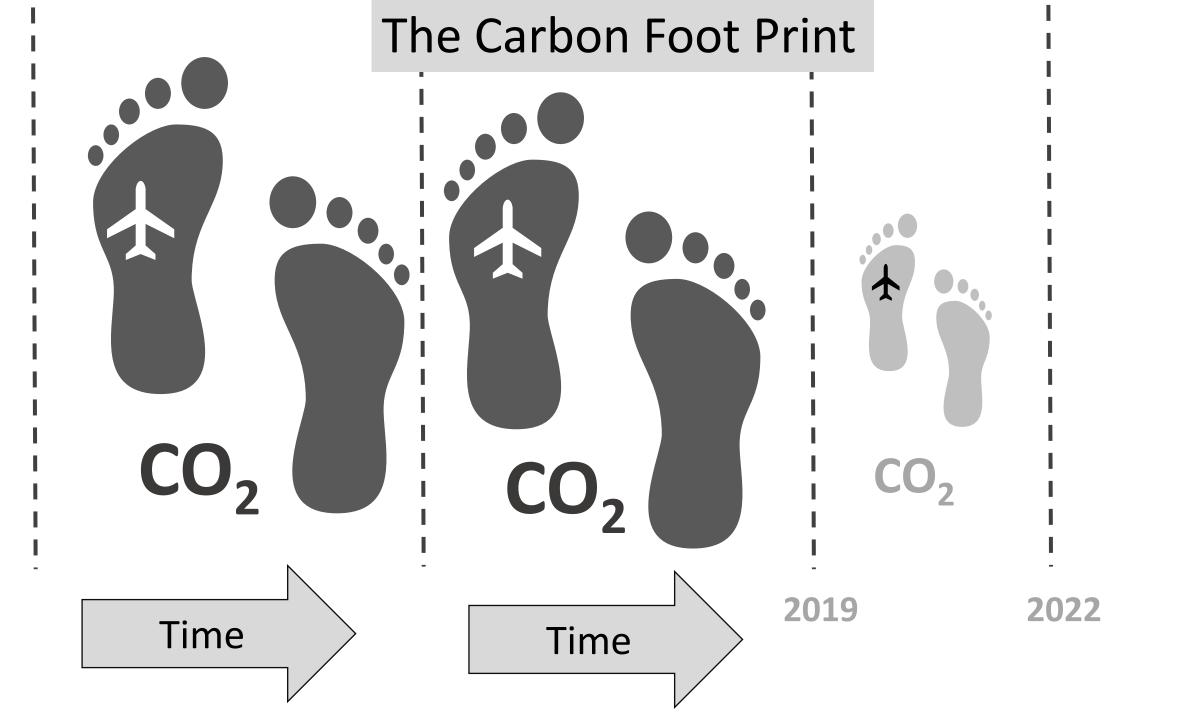
because there were never doubts whether to stop the organisation of this Congress or not!!

Thank you **Barbara**, **Milka**, **Krystof**, **Janusz** and all the other helpers which are not so visible for us Internationals!!



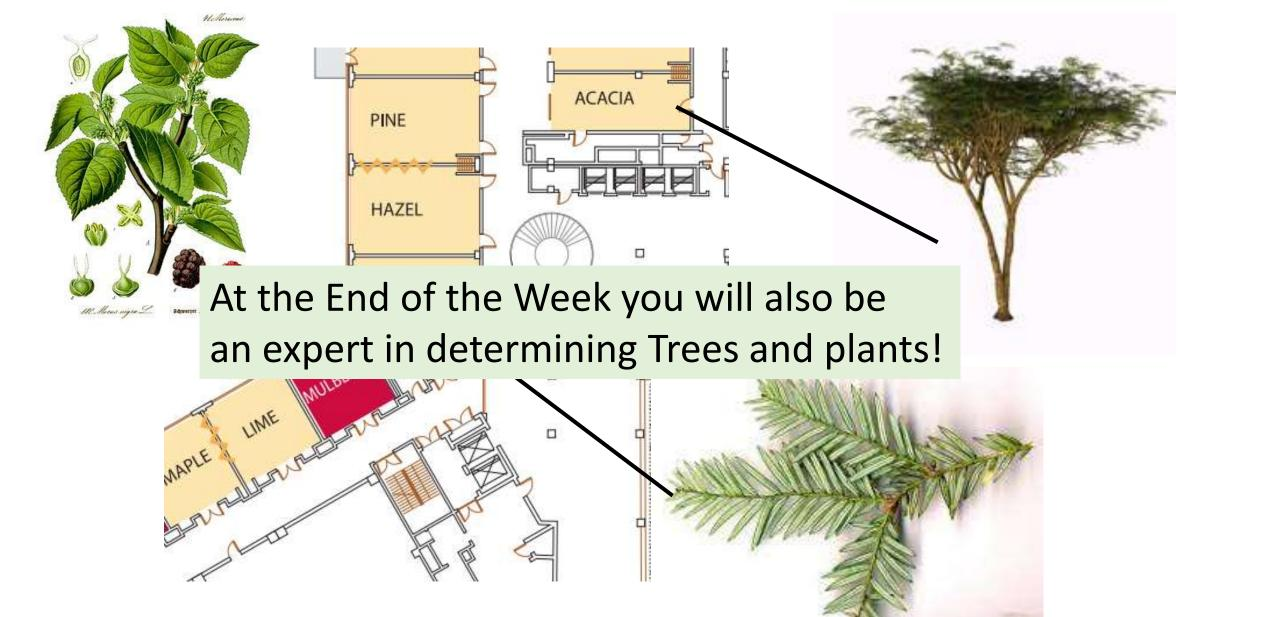












# Broadcasted Sessions---



	<u>Trimble</u>	ESRI				
08:00-08:45	The second secon	The Laboratory				
09:00-10:00	KEYNOTE SESSION 1: Geospatial Excellence for a Better Living — Digitalisation and Mo					
10:00-11:00	KEYNOTE SESSION 2: Urban Rural Partnership — Ballroom "Trimble"					
11:00-11:30	Morning Break — Exhibition Area					
11:30-13:00	TSO1A: Mines and Geohazards PL OF TRANSLATION MODEL	TS01B: Urban-Rural Land Linkages — C: 8	SESSION Pro			
13:00-14:30	Lunch Break — Restaurant					
14:30-16:00	TSO2A: Framework for Effective Land Administration — NMCA Good Practices and Further Developments — C: EuroSDR & FIG	TS02B: Professional Standards and Practice – C: 1	TSO and Sur			
16:00-16:30	Afternoon Break — Exhibition Area	2.7				

# **Outlook to Keynote-Sessions**

**6** Keynote-sessions

each 60 minutes

**Ballroom TRIMBLE** 

Keynote
Session 1

3 Speakers

Geospatial Excellence for a better Living

Digitalisation and Modern Surveying and Cadastre in a Post-COVID 19 Era

Monday from 9h-10h

Keynote
Session 2

2 Speakers

**Urban-Rural-Partnership** 

Monday from 10h-11h

# Outlook to Keynote-Sessions

Keynote
Session 3

Land Governance in support of the 2030 Global Agenda

Tuesday from 16h-17h

2 Speakers, 1 panelist

Keynote
Session 4

How the Land Profession Skills May Thrive in the Post 2020 Pandemic World

Insights from Across the Generations,
 Geography, Governance and Volunteering

4 panelists

Tuesday from 17h-18h

# Outlook to Keynote-Sessions

Keynote
Session 5

Mapping the Plastic

Wednesday from 9h-10h

3 Speakers

Keynote
Session 6

2 Speakers

Technology and Visualisation for the Future

Wednesday from 10h-11h

# I declare the 27<sup>th</sup> FIG-Congress as open !!

Thank you very much for your attention