

Volunteering for the future – Geospatial excellence for a better living

Newcomers session

Welcome to FIG Working Week 2022







PLATINUM SPONSORS





Volunteering for the future -Geospatial excellence for a better living

FIG Vice President Diane Dumashie

Good morning & Welcome






PLATINUM SPONSORS



Volunteering for the future -Geospatial excellence for a better living

Introduction

- You and Your colleagues •
- Your name •
- Your professional discipline, and •
- How far have you travelled ٠
- A short story about yourself •









Volunteering for the future – Geospatial excellence for a better living

FIG- WHO, WHAT AND WHERE

- Introductions
- FIG with International reach
- Getting the most out of Your working week
- Networking, &
- Meeting up







Volunteering for the future – Geospatial excellence for a better living

FIG with International reach

- Who
- What
- How









Volunteering for the future – Geospatial excellence for a better living

Who: International Federation of Surveyors

- FIG:
 - Members organisation,
 - Comprising national associations, academics, and corporate members
 - Drawing from over 120 countries





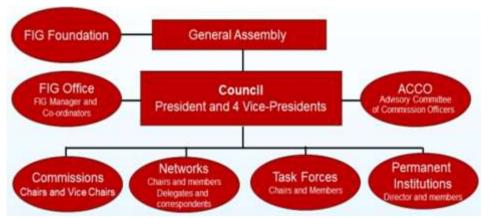




Volunteering for the future – Geospatial excellence for a better living

What: Global Member Organisation

- General Assembly oversight and voting
- Council: President and 4 VP's over a 4 year term (2022-26)
- Other administrative bodies
 - 3 Networks: Young Surveyors, Regional Capacity development (Africa + Asia Pacific), Standards.
 - 10 Commissions (ACCO)









Volunteering for the future – Geospatial excellence for a better living

How: Contribution

Professional Development

- Global forum for professional discussions and interactions
- Conferences, symposia, commission working groups,

Institutional Development

Institutional support for educational and professional development at national and international level

Global Development

- Cooperation with international NGO's such as the UN agencies, World Bank, and sister organisations
- Joint activities and common policy-making to reduce poverty and enforce sustainable development








Volunteering for the future -Geospatial excellence for a better living

Activity and outputs with Commissions

- Professional standards & practice
- 2. Professional Education
- Spatial information management 3.
- Hydrography 4.
- Positioning and measurement 5.
- Engineering surveys 6.
- Land management & cadastre 7.
- Spatial planning and economic development 8.
- Valuation and real estate 9
- Construction economics 10.













Volunteering for the future – Geospatial excellence for a better living

Getting the most out of the FIG Working Week

Louise Friis-Hansen FIG Director







Volunteering for the future – Geospatial excellence for a better living

What is a FIG Working Week

- Programme book
- Technical Sessions commissions
- Special Sessions
- Sessions with strategic partners (WB/FAO/GLTN +)
- FIG Platinum member sessions
- Meetings
- Commission Meetings during lunch
- <u>fig.net/fig2022/technical_program.htm</u>
- fig.net/app



ORDER ID: 69478





Monday, 12 Se	ptember				Manday, 12 September						
	Ballroom "Trimble"	Ballroom "ESRI"	Walnut/Acacia	Willow	Lime/Maple	Sycamore/Magnolia/Cedar	Poplar/Alder	Rowan	Pine/Hazel	Sequoia	
08:00-08:45				Newcomers Session					1		08:00-08:45
09:00-10:00	9 Q KEYNOTE SESSION 1: Geospatial Excelle	ence for a Better Living – Digitalisation	and Modern Surveying and Cadastre in a	Post-Covid19 Era – Ballroom "Trimble"							09:00-10:00
Baccola Chicago de Chi	🖶 🖸 KEYNOTE SESSION 2: Urban Rural Partr		en andre en andre en alter de la serie de la serie La serie de la s								10:00-11:00
11:00-11:30											11:00-11:30
		T(010, Urban Dural)	TCOIC Devidience Defenses	TOND MUNICIPALITY	TONE The Third Dimension of	TS01F: Professional Standards.	TODIC Incompliance in Contractory	Circle on bound Munified 3	Concernant and the second	Sponsor Presentation:	11:30-13:00
11:30-13:00	TSO1A: Mines and Geohazards – Geospatial Techniques for Monitoring and Assessment – C: 6	Land Linkages – C: 8	TSO1C: Providing a Reference Frame for Geospatial Products – C: 5	TSO1D: Multidisciplinary Applications of Hydrography — C: 4	TSO1E: The Third Dimension of Geospatial Information – C: 3	Practice Development and Life- long Learning – C: 1, 2 & 7	TSO1G: Innovations in Cadastral Data Capture and Analysis – C: 7	CLGE ex-board Meeting 1	Sponsor Presentation: LENCA GEOSYSTEMS	TERRASOLID LTD.	11:30-13:00
13:00-14:30	Lunch Break – Restaurant	A	10.		12		•			14	13:00-14:30
14:30-16:00	TS02A: Framework for Effective Land Administration – NMCA Good Practices and Further Developments – C: EuroSDR & FIG	TS028: Professional Standards and Practice – C: 1	TS02C- Photogrammetry and UAV in Engineering Surveying – C: 6	TS02D: Definition and Approaches of Transparency – C: 9	TS02E: FIG Platinum Corporate Member Session – Leica Geosystems	1502F: Young Surveyors and the Future of Volunteering – C: YS	TS02G: GIS for 3D Urban Planning, Construction and Valuation – C: 3, 8 & 9	CLGE ex-board Meeting 2	Sponsor Presentation: RIEGL		14:30-16:00
16:00-16:30	Afternoon Break – Exhibition Area		%: 	11				97 1		-8	16:00-16:30
16:3018:00	TS03A: Blended Learning for Surveying Education – C: 2	TS038: Coordination of Global Capacity Development – C: 2, 5 & CDN	1503C: Addressing Sustainability in Spatial Planning — Planning Efforts in Rural and Urban Areas — C: 8	TSO3D: Valuation of Unregistered Land Manual – C:9 & GLTN	TSO3E: Financing and Performance Trends in Land Administration – C: 7	TS03F: FIG Member Associations Forum	TS03G: Laser Scanning in Engineering Surveying — C: 6	CLGE ex-board Meeting 3	Sponsor Presentation: FARD TECHNOLOGIES		16:30-18:00
Tuesday, 13 Se	ptember									Tues	lay, 13 September
09:0011:00	TS04A: Challenges and Sustainable Solutions in Hydrography for Better Living – C: 4	TSO48: Policy and Legal Innovations in Land Administration – C: 7	1504C: Open Geospatial Data and Crowdsourcing – C: 3	TSD4D: Combined Techniques in Engineering Surveying – C: 6	TSO4E: Blended Learning in Practice – C: 2	TSO4F: FIG Director Generals Forum	TSO4G: Efficient GNSS Integration with Other Sensors – C: 5	Regional Bodies Meeting		Sponsor Presentation: AGEAGLE	09:00-11:00
11:00-11:30	Morning Break – Exhibition Area										11:00-11:30
11:30-13:00	TSO5A: Building Back Better Informal Settlements in the UNECE Region	TSOSB: Land Tenure Reform System for Mars – C: YS & VCSP	TSOSC: Traditional and Modern Techniques in Engineering Surveys – C: 6	TS05D: History Session – C: History	TSOSE: FIG Platinum Corporate Member Session – ESRI	TS05F: FIG Standards Meeting	TS05G: Climate Smart Planning with GIS – C: 3 & 8	GLTN Partners Meeting	Sponsor Presentation: OPEGIEKA	Sponsor Presentation: GEOSLAM	11:30-13:00
13:0014:30	Lunch Break – Restaurant	n - Anna Anna	Activities and the second						and the second se		13:00-14:30
14:30-15:30	TSO6A: Book Launch – Geo- spatial Data in the 2020s – Transformative Power and Pathways to Sustainability – C: 3	TSO68: The FIG Mentoring Programme for Africa – C: YS, ARN	TSO6C: Spatial Planning and Affordability of Housing – C: 8 & 9	TSO6D: UN-GGIM – An Update and Priorities	TSO6E-Global Challenges and the Role of Land Administration Systems – C: 7	TSOGF: LADM in the Classroom – Making the Land Administration Domain Model Accessible – C: 7	TSOGG: Providing Vertical Control for Hydrographers, Coastal Managers and other Disciplines – C: S		Sponsor Presentation: SKYSNAP		14:30-15:30
15:30-16:00	Afternoon Break – Exhibition Area						1 (17)				15:30-16:00
16:00-17:00	x00—17:00 🖳 🎴 KEYNOTE SESSION 3: Land Governance in support of the 2030 Global Agenda – Ballroom "Trimble"										16:00-17:00
17:00-18:00	0-18:00 🖳 😡 KEYNOTE SESSION 4: The Generational Landscape of Our Profession: Looking to the Future – Ballroom "Inimble"										17:00-18:00
Wednesday, 14					Ť.					Wedney	tay, 14 September
	➡ ♀ KEYNOTE SESSION 5: Mapping the Plas	stic – Ballroom "Trimble"								1484 KARSK	09:00-10:00
	Control Control of Con										10:00-11:00
	Morning Break - Exhibition Area									11:00-11:30	
- State of the second s	TSO7A: Land Policy Instruments for Regional Development – C: 8	TS078: FIG/FAO/UNECE Joint Session: Accelerated Orgitalisation and the Future of Land Administration in the UNECE Region and Beyond	TSO7C: Geospatial Analytics Use Cases — C: 3	TSO7D: The Future of Land Administration: Ideas, Technologies and Processes – C: 7	TS07E: French Session 1	TS07F: Innovation in Curriculum — C: 2	TSO7G: FKG Platinum Corporate Member Session – Trimble	** 	Open Meeting: STAND FOR HER LAND	Sponsor Presentation: DH ENTERPRISE	11:30-13:00
13:00-14:30	Lunch Break – Restaurant	й -	46	8	· · · · · · · · · · · · · · · · · · ·			40.	82. 		13:00-14:30
14:3016:00	TSOBA: Real Estate Data goes Geodata – C: 3 & 9	T5088: FIS/FAO Joint Session: Leveraging the Potential of Multi-Purpose Land Consolidation in Eastern Europe	TSOBC: Ubiquitous GNSS – C: 5	TS08D: Geospatial Data in the 2020s – C: 3	TSO8E: French Session 2	TSO8F: FIG & the SDGs – Making the World a Better Place with Your Skills – C: TF-SDG	TS08G: Databases, Models and Software for Land Administration — C: 7	IPMS Regional Meeting	FIG Corporate Member/ Congress Sponsor Meeting		14:30-16:00
16:00-16:30	Afternoon Break - Exhibition Area										16:00-16:30
16:3018:00	TS09A: Joint FIG/FA0 Session: FIG Acedemic Forum: VGGT and UNICCD COP 14	TS09B: Land Administration and the SDGs – C: 7	TSO9C Land Use Planning and Management Fed by Spatial Analyses – C: 3, 8	15090: GLIN and FIG Young Surveyors VCSP — Continuing on a Path of Collaboration	TS09E: Laws and Standards — C: 9	TS09F: FIG Presidents Meeting (by invitation only)	TS09G: Construction Economics and Management — C: 10				16:30-18:00
	Pattern Boord Boo		1	No-united and an and a second second				C. C	1	1	3







Volunteering for the future – Geospatial excellence for a better living

Social Activities – Network with your fellow attendees

- Welcome reception
- Lunches and Coffee/Tea breaks use them
- Exhibition
- Technical Tours still tickets
- Social Tours
- Congress Dinner
- Cultural evening (2022 combined with welcome)
- Commission Dinners (Wednesday)
- Your own initiative







The Conference does not stop when you return home

- What output do you aim to bring home
- What can you use in your daily work
- Inspiration and ideas from sessions
- Tell your colleagues what you have learned and what ideas you have
- Your action plan
- Network during the Working Week
- Network when you are back home

Plan to come back to new found friends!

2023/ USA, 2024/ Ghana

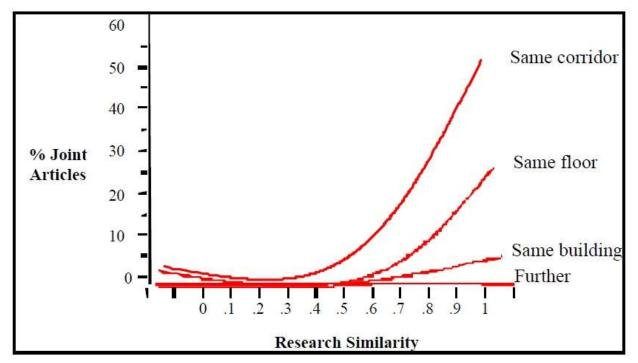






Volunteering for the future – Geospatial excellence for a better living

Why meet for a conference?



Association of research similarity and probability of collaboration at different levels of physical proximity

Understanding The Effects of Proximity, Susan R. Fussell, Robert E. Kraut, Susan E. Brennan, and Jane Siegel







Volunteering for the future – Geospatial excellence for a better living

What do you get out of your participation?

Participants who:

- Are aware that a conference is not only a break
- Have an execution-plan ready







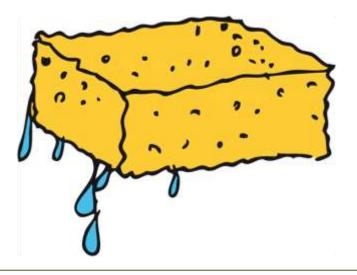


Volunteering for the future -Geospatial excellence for a better living

What type are you?

The sponge

(who wants to get everything they can learn and read)









Volunteering for the future -Geospatial excellence for a better living

What type are you?

Super Fan

(who wants to meet his/her hero)









Volunteering for the future – Geospatial excellence for a better living

What type are you?

Escapologist

(who wants to escape the daily work)









Volunteering for the future – Geospatial excellence for a better living

What type are you?

The Perfect Networker

(who wants to meet new colleagues)









Volunteering for the future – Geospatial excellence for a better living

Back at home

- Still flying
- Falling back to normal
- Organise your contacts
- Follow up
- De-brief with colleagues and manager
- Look forward to next years FIG Working Week the FIG Working Week 2023 in Orlando, USA









Volunteering for the future – Geospatial excellence for a better living

WELCOME TO FIG

THANK YOU



