

11–15 SEPTEMBER 2022 Warsaw, Poland Volunteering for the future – Geospatial excellence for a better living

Education on the Geographic Indicators of the Sustainable Development Goals in Uruguay

Dra. Ing.Agrim. Rosario Casanova – casanova@fing.edu.uy

Senior Lecturer in Geomatics, Land Surveying Institute, Faculty of Engineering, Universidad de la República.

Chair Academic Network Americas of UN-GGIM.

Vice-president of Asociación de Agrimensores del Uruguay.











Volunteering for the future – Geospatial excellence for a better living

Content

- Instituto de Agrimensura- Uruguay
- Curricula Surveyor
- Research module: SDG's geographical indicators
- Final comments











Facultad de

Ingeniería - UdelaR



XXVII FIG CONGRESS

11–15 SEPTEMBER 2022 Warsaw, Poland

Volunteering for the future – Geospatial excellence for a better living



URUGUAY- 1825
UNIVERSIDAD DE LA REPUBLICA - 1849
FACULTAD DE INGENIERIA- 1885
AGRIMENSURA - 1887

Angc

https://www.fing.edu.uy/





Perú











11-15 SEPTEMBER 2022 Warsaw, Poland

Volunteering for the future – Geospatial excellence for a better living

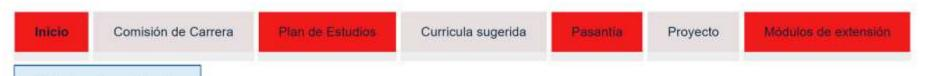
CURRICULA

5 years – 450 credits (15 hours per credit)

GRUPOS DE CONOCIMIENTO DE LA CARRERA

MAT	MATEMÁTICA	FIS	FÍSICA	TEO	TEORÍA DE LAS OBSERVACIONES	INF	INFORMÁTICA	JYE	JURÍDICAS Y ECONÓMICAS	AGL	AGRIMENSURA LEGAL
AVA	AVALUACIONES	CAT	CATASTRO	FPR	FOTOGRAMETRÍA Y PERCEPCIÓN REMOTA	GEO	GEODESIA	оти	ORDENAMIENTO TERRITORIAL Y URBANISMO	SIG	SISTEMAS DE INFORMACIÓN GEOGRÁFICA
тор	TOPOGRAFÍA	TAL	TALLER	PRY	PROYECTO	PAS	PASANTIA	GES	GESTIÓN	снѕ	CIENCIAS HUMANAS Y SOCIALES
OTR	OTROS										

https://eva.fing.edu.uy/course/view.php?id=1511§ion=0#tabs-tree-start



Módulos de investigación

Research Modules of SDG's geographical indicators: Land Surveying Engineering and Cartography Technologist – 5 credits













Volunteering for the future – Geospatial excellence for a better living

11-15 SEPTEMBER 2022 Warsaw, Poland

MOTIVATION

RELEVANCE OF SDGs

- ➤ UN-GGIM
- Concepts not included in curricula

Because of COVID-19

- Design a course in order to keep students motivated and learning new concepts.
- On-line classes, meetings, interviews!
- Promote interaction even not face to face.













































Goals of Research Module:

- Conduct a diagnosis of the status of SDGS geographic indicator measurement in Uruguay.
- Identify strengths and weaknesses of the measurements carried out in the country.
- Analyze the applicability of the existing methodological guidelines at a global level.
- Introduce students to the **different techniques applied to** measure the SDGs.
- Promote a critical evaluation of the techniques applied and encourage the proposal of others.













Volunteering for the future – Geospatial excellence for a better living

Pedagogical objectives:

- Bring students a closer knowledge of the SDGs;
- Introduce students to **research methodologies**;
- Promote a **critical spirit** in the approach to analysis;
- Encourage the **development of proactive processes** to measure geographic indicators;
- Encourage interdisciplinary work;
- Introduce students: writing of scientific articles and the dissemination of projects;
- Promote the **development of communication activities**, through the elaboration of scientific reports and oral/written presentations at national and international level.
- Recognize that our profession HAS THE KNOWLEDGE TO CONTRIBUTE TO SDGS

It was a <u>pedagogical experience</u> that <u>allows dabbling</u> the world of the SDGs from a <u>practical</u> <u>approach</u>, making students feel more <u>confident in their capacities</u>.









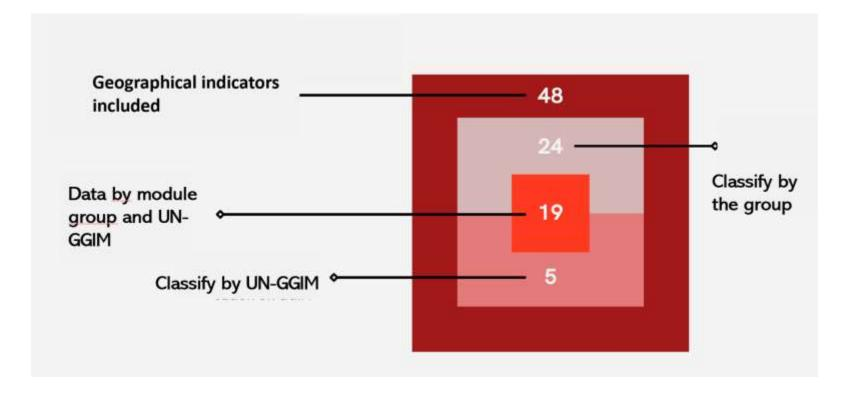


11–15 SEPTEMBER 2022 Warsaw, Poland

Volunteering for the future – Geospatial excellence for a better living

Activities

Learning about the SDGs, their indicators and identification of geographical indicators.















21 % according

Volunteering for the future -Geospatial excellence for a better living

11-15 SEPTEMBER 2022 Warsaw, Poland

SEOGRAPHICAL INDICATORS

60 % according to international guidelines

measured, not applicable

Activities

Study of the state of the art on the measurement of these indicators in Uruguay, using voluntary national reports.

Study of the state of the art on the application of the different methodological guides existing at the international level.

Primary identification of strengths and weaknesses in the measurement of these indicators in our country.



Nº de indicador	jEr splicable s Erequey?	¿Existe una guia internacional?	¿Se está midiendo de acuerdo a la guia internacional?	NI NO se mide ignal, ¿Eniste na indicador rapiementario?	
333	96	- N	No.		
1.4.1	56	- 54	Ne	54	
1.42	16	N	No	Yes	
1.51	94	- 56	No.	16	
233	16	51	Ma	Ni.	
24.1	34	(%)	867	N.	
3.9.1	- 56	N	No	No	
392	36	- 56	No.	No	















Volunteering for the future – Geospatial excellence for a better living

11–15 SEPTEMBER 2022 Warsaw, Poland

Evaluation of the measurement of specific indicators at the national level, analyzing voluntary national reports and international methodological guides.

2.4.1 Proportion of agricultural area under productive and sustainable agriculture

6.3.2 Proportion of uniform water bodies with good ambient water quality

6.6.1 Change in the extent of water-related ecosystems over time

15.1.1 Share of forest land in land area of the country

15.1.2 Proportion of important sites for terrestrial and freshwater biodiversity that are covered by protected areas, by ecosystem type

Proposal of alternative new methodologies or improvements.













11-15 SEPTEMBER 2022 Warsaw, Poland


Volunteering for the future – Geospatial excellence for a better living

Objetivos de Desarrollo Sostenible en Uruguay

Products

- ✓ Reports
- ✓ Presentation Panamá
- ✓ Presentation- Ingeniería deMuestra 2020
- ✓ Article
- ✓ Experience on publishing- PAIGH



















Volunteering for the future – Geospatial excellence for a better living

11-15 SEPTEMBER 2022 Warsaw, Poland

CONCLUSION

- 21% of SDG indicators have a geographic component
- At the country level:
 - 81% of the 48 geographic indicators are being measured
 - 100 % with methodological guidelines
 - only 60% are measured using the proposal guide
 - 21% are measured using supplementary indicators















Volunteering for the future – Geospatial excellence for a better living

COMMENTS

- It is a proposal that builds **links** between the environmental, geographic and academic views.
- It is an innovative proposal that **allows training expert professionals** in the use of geographic information and brings them closer view of the **Sustainable Development Goals**.
- It highlights the need to include in the university agenda.
- It makes **visible the relevance of having professionals trained** in these disciplines to contribute to the measurement of the SDGs and therefore **play a leading role in supporting decision making**.

SURVEYORS are the professionals that have the holistic capacity to measure these indicators by applying international guides, elaborating new proposals, capturing the required data, analyzing in an adequate and appropriate way, etc.













11–15 SEPTEMBER 2022 Warsaw, Poland Volunteering for the future – Geospatial excellence for a better living

Thank you - Gracias









