ed at the Fig. Working Week 200

Exploring the IGS Network

Engaging with the Global GNSS Community


Markus Bradke¹, Ryan Ruddick², Allison B. Craddock³, Dr. Ryan Keenan⁴

- ¹ Helmholtz Centre Potsdam GFZ German Research Centre for Geosciences, Potsdam, Germany
- ² Geoscience Australia, Canberra, Australia
- ³ NASA Jet Propulsion Laboratory, California Institute of Technology, Pasadena, California, USA
- ⁴ Positioning Insights, Melbourne, Australia





About the IGS





IGS Mission

The International GNSS Service (IGS) provides, on an openly available basis, the **highest-quality Global Navigation Satellite System** (GNSS) data, products, services in support of:

- the Terrestrial Reference Frame
- Earth observation and research
- Positioning, Navigation and Timing (PNT)
- other applications benefitting science and society



IGS 30th Anniversary

CELEBRATING



- Over the last thirty years, the IGS has grown and evolved as a dynamic and indispensable global collaborative platform, leveraging the collective contributions of its diverse members to provide unparalleled access to GNSS data.
- The IGS not only serves as a technological innovator but also as a catalyst for scientific advancements, actively engaging with global organizations to ensure its impact extends far beyond the immediate GNSS community.
- Through open access, collaboration, and a commitment to leadership in analysis and processing, the IGS stands as a beacon for entities invested in GNSS research, offering transformative benefits for scientific, practical, and technological domains on a worldwide scale.



IGS Goals

- Serve as the premier source of the highest-quality GNSS related standards and conventions, data and products, openly available to all user communities.
- Facilitate the integration of IGS into the International Association of Geodesy (IAG) Global Geodetic Observing System (GGOS) and other more broadly based Earth observing, geodetic, and global navigation systems and services.

- Attract leading-edge expertise to pursue challenging, innovative projects in a collegial, collaborative, and creative culture.
- Maintain an international federation with committed contributions from its members, and with effective leadership, management, and governance.

- Incorporate and integrate new developments, systems, technologies, applications, and changing user needs into IGS products and services.
- Promote the value and benefits of IGS to society, the broader scientific community, and in particular to policy makers and funding entities.

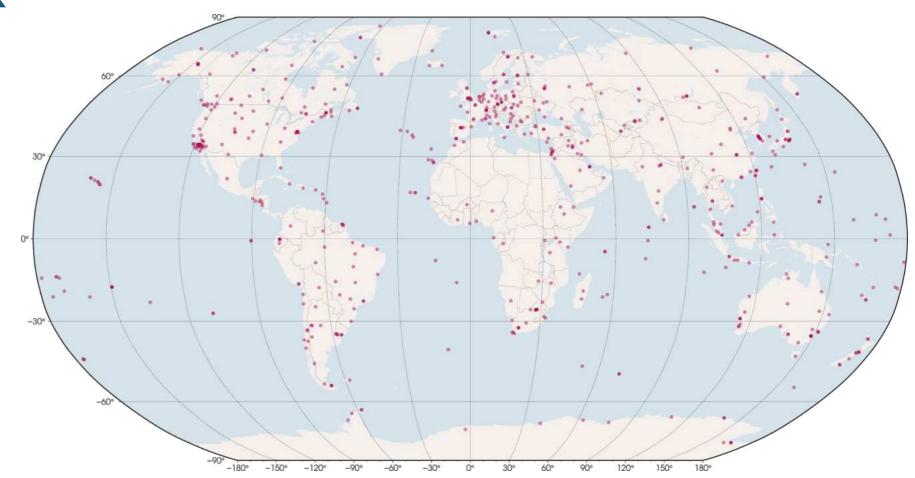
The IGS Network



IGS Network

515 stations in

116 countries/regions

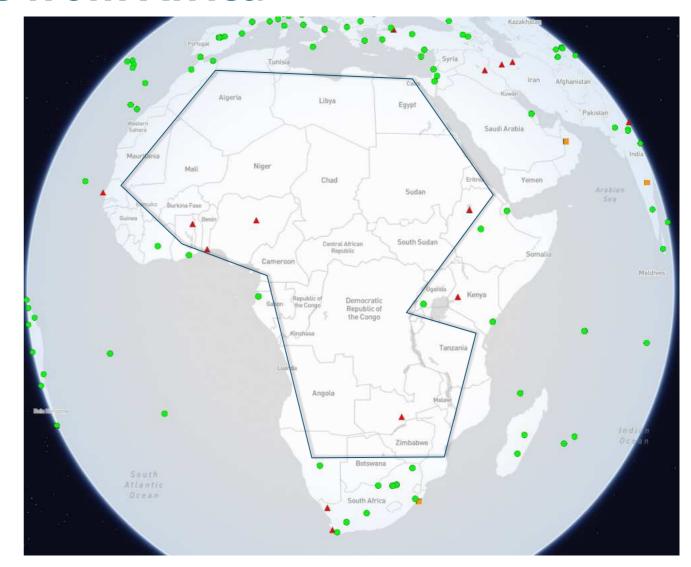


To explore all stations, visit https://network.igs.org.



IGS CORS Contributions from Africa

Currently, there are 20* African countries contributing CORS to the IGS Network, 34 countries don't have single CORS within their national territory. Most of the stations are maintained by foreign partners. There is a significant gap in central Africa, where contributions are notably lacking.





Benefits of contributing to the IGS Network

- **Global Impact**: Contribute to a global effort in advancing precise positioning and understanding of Earth.
- 4

Contribution to Global Reference Frame:

Contribute to the development and maintenance of a global reference frame crucial for various scientific and societal applications.

- Support for Scientific Research: Support scientific research in geodesy, Earth sciences, and related fields by providing essential data.
- 5

Capacity Building: Access training resources and capacity-building initiatives aimed at enhancing skills in GNSS data analysis and interpretation.

- Network Collaboration: Collaborate with a diverse network of international partners, fostering knowledge exchange and collaboration opportunities.
- 6

Recognition and Visibility: Gain recognition and visibility as a contributor to a globally known organization focused on Earth observation and positioning technologies.

Establishing CORS

Table of Contents References 1 Introduction 1.1 Procedure for Becoming an IGS Station 1.2 Waivers for non-compliant Stations 2 Summary of IGS CORS Guidelines 3 IGS CORS Establishment and Operation 3.1 Signal Quality 3.1.1 Sky Visibility 3.1.2 Multipath 3.1.3 Radio Interference Sources




CORS Guidelines

The "

Guidelines for Continuously Operating Refer ence Stations in the IGS

" is now available to assist station owners and operators in planning and maintaining CORS. Translations to other languages than English would be welcome.





Guidelines in a Nutshell

Site stability and signal quality

- Monuments ideally fixed to bedrock to provide long-term stabilitySufficient height to minimise
- obstructions
- No obstructions above 10° elevation
- Simple design with low maintenance Minimise multipath and radio
- interference sources



KARR00AUS, Karratha, WA, Australia






Guidelines in a Nutshell

The right equipment: geodetic quality antennas and receivers

- Full-spectrum Multi-GNSS receivers and antennas with all-in-view tracking
- Preferably use of choke-ring antennas with Dorne-Margolin elements
- Antenna needs to have an absolute antenna calibration.
- Use of antenna radomes is discouraged

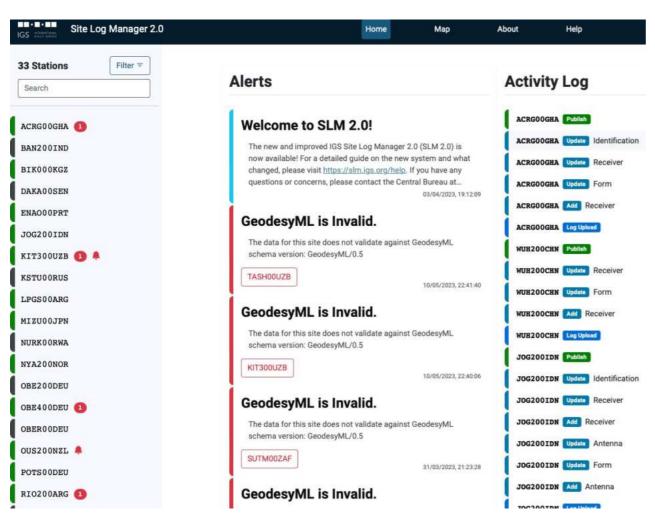
Data Recording and Transmission

- Real-Time data is encouraged¹
- Minimum submission of RINEX 3/4 daily files² (hourly and high-rate data is encouraged)









Site Log Manager

The IGS Site Log Manager (SLM) is a web based online application designed for the purpose of managing the metadata of IGS CORS.

https://slm.igs.org/

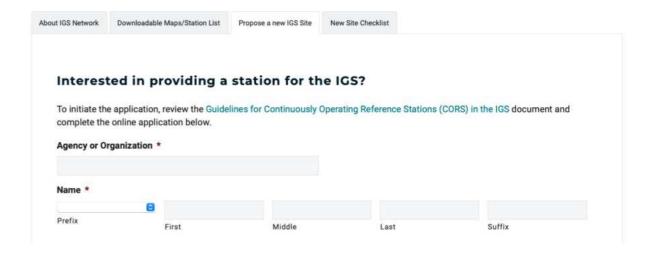


Register your CORS

You can register your CORS by filling out the form: https://igs.org/network-resources

A dedicated committee will assess your proposal and provide feedback.





Conclusion



Conclusion

- The IGS plays a crucial role in advancing our understanding of Earth and supporting a wide range of applications benefiting science and society
- Through its global network of reference stations and collaborative efforts, the IGS provides high-quality GNSS data, products, and services essential for precise positioning and Earth observation
- A notable gap remains in central Africa that needs to be addressed through increased outreach and collaboration to ensure broader participation and representation from all regions
- We will continue advocating for the expansion of the IGS network, particularly in underrepresented areas



GS INTERNATIONAL GNSSSERVICE

Thank You!

Markus Bradke

markus.bradke@gfz-potsdam.de

Ryan Ruddick

ryan.ruddick@ga.gov.au