Figure 24 May Vour World, Our World: Accra, Ghana Vour World, Our World: Resilient Environment or All

UAV Photogrammetry and Lidar Data in Inventory and Management of Civil Infrastructure Facilities Using Digital Twin

Krzysztof Bakuła

Warsaw University of Technology, Faculty of Geodesy and Cartography R&D Manager in Skysnap / CEO in 3DGeoLAB POLAND











FIG FIG Working Week 2024 19-24 May Accra, Ghana Your World, Our World: Accra, Ghana Your World, Our World: Resilient Environment Accra, Ghana for All

Digital Twin – what we need and why we need them?

From surveyors' point of view geometry is the most important – then attributes of twin's classes

Existing and new twins – where is surveyor's (geospatial engineer's) role? New buildings have their documentation in CAD, old need our measurements!

Twins' structures - solid vs. mesh?

Arising questions

What structure/format of digital twin is the best?

What technology can acquire the best data to ensure digital twin's quality

What we can do with digital twin? What are benefits coming from having them?

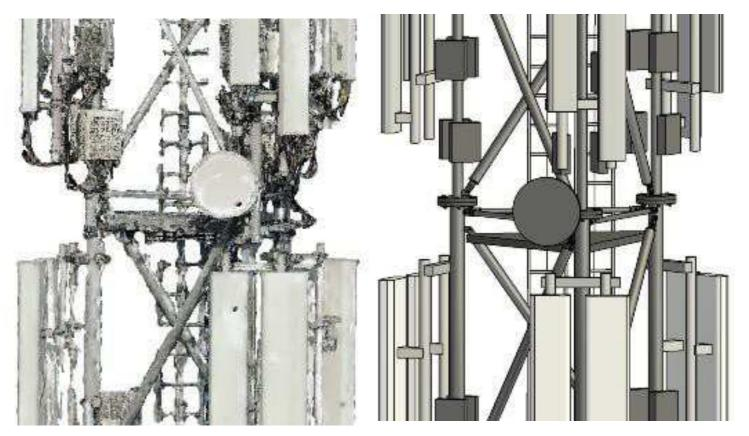






What structure/format of digital twin is the best?

- Mesh generation is automatic, but it can not be always perfect; it needs semantics (segmentation and classification)
- Solid model production is time consuming; geometry and semantics with attributes must be done
- What should be recommended there?









Proposal of hybrid city digital twin model







FIG FIG Working Week 2024 19-24 May Accra, Ghana Your World, Our World: Accra, Ghana Your World, Our World: Resilient Environment Accra, Ghana for All

What structure/format of digital twin is the best?

- The proposal in our research group is to provide digital twin of infrustructure objects that
- Integrates mesh and solid model
- Provides source data (point cloud and images) to have details visibile in redundant data
- Shows mesh-based realistic model for inventory and for navigation
- Provides solid model as database of model parts / classes with atributes
- Allows to develope the object database
- Is based on game engine










FIG Working Week 2024 Resilient Environment and Sustainable 19-24 May Accra, Ghana

Your World, Our World: and Sustainable Resource Management for All

Strimble Strimble

What technology can acquire the best data to ensure digital twin's quality

- To provide both accuracy and detailedness we can discuss only photogrammetry and lidar techniques
 - Close-Range and UAV photogrammetry (computer vision algorithms involved)
 - Terrestrial Laser Scanning (TLS) and UAV laser scanning (ULS)
- Both techniques provide point clouds (mostly coloured) - images are collected

ULS error - 2.0 1.4 cm

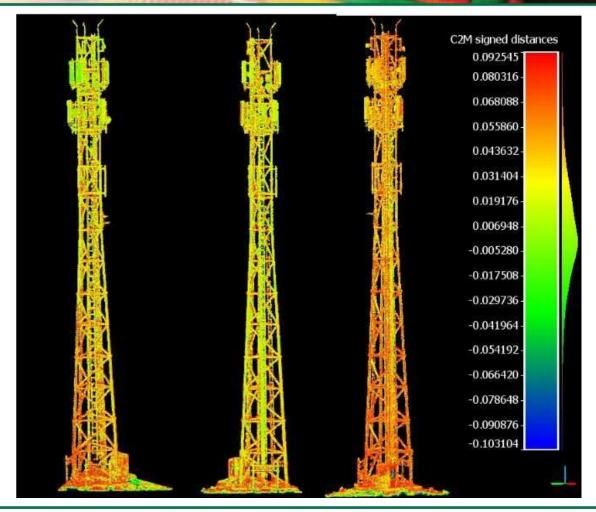




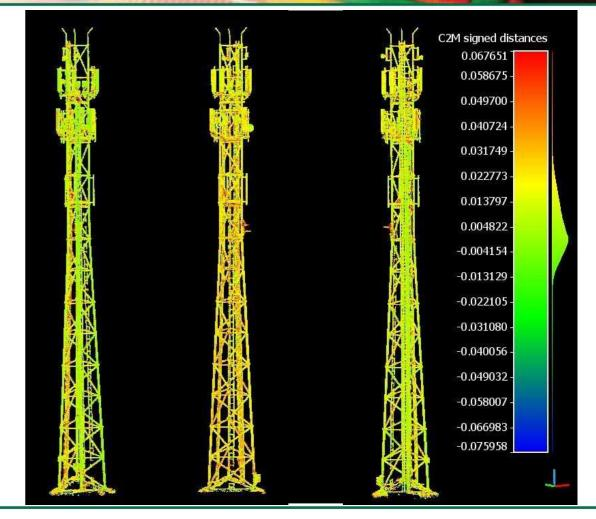
FIG Working Week 2024 Resilient Environment and Sustainable 19-24 May Accra, Ghana

Your World, Our World: and Sustainable **Resource Management** for All

What technology can acquire the best way to ensure digital twin's quality

- To provide both accuracy and detailedness we can discuss only photogrammetry and lidar techniques
 - Close-Range and UAV photogrammetry (computer vision algorithms involved)
 - Terrestrial Laser Scanning (TLS) and UAV laser scanning (ULS)
- Both techniques provide point clouds (mostly coloured) - images are collected

DIM error -0.5 1.2 cm






Which technology matching vs lidar

- No matter which technology is used, geometrical data should be coloured point cloud - usually images can also collected
- Technology should minimize obscured areas
- The methodology, the accuracy, and parameters are related to the purpose; we should select proper processing parameters and the software (different DIM algorithms)
- The crucial is **georeference**

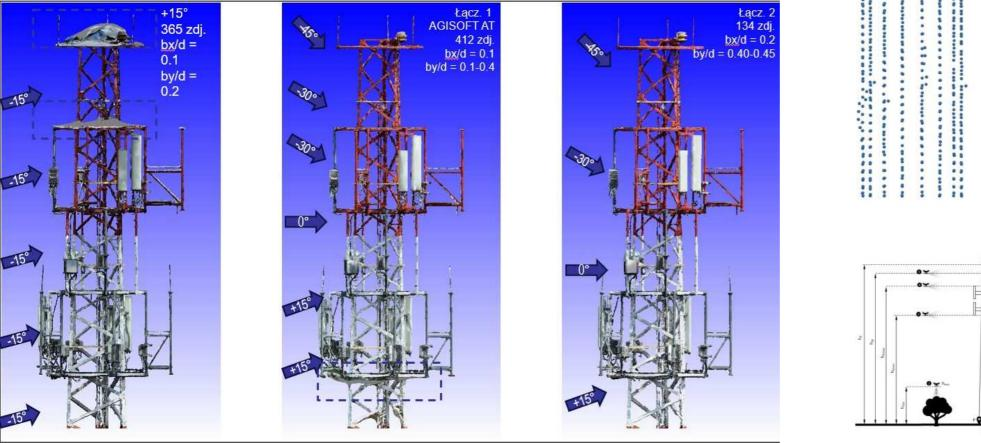




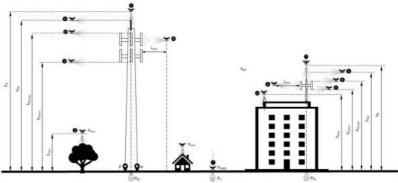








1.1			-						12													
							-			۰	۰	2 800	-									
8	ĩ		ž			٠	۰		•	•	•											
			*							-		and the second	-				-		-	1	1	1
												289	0.0		• •		•	٠	•	•	•	•
		:		Sec. P	0.00	•	0	8	ಿ	- 7		0 0 00										
			8		• •												٠		٠			
•		ő	8								÷	8 800					٠					
		:	8	2 (10	• •			-		-												
				1.15						-	102	1247237										
-			:						- 1			2 280										
-		•						•	•													
					0 0		٠							•					٠			
	2	÷		722027	1000	1						2.280										
	•			-185		~		0.0			. 8		_89.9	۰.						4	-	
	۰				101			00				0.000	.8%			•		•		:		
				-									-						~			5
-		8	2		• •			•						•					~			-
	0				100	-						8 840										
٠			8	88	2 2			1					600				٠	٠		٠	٠	•
8		8	8				•		٠			: 899										
		2	2	100				٠			۰	0.00										
	8								-													
										•		: 80	-					-				
						•	٠	۰		୍									-	•		
•	2		8								-	1. 191										
٠			8									: 20	-			•	٠		٠	٠	٠	٠
	8			808		•	•			-	100											
			0		- •				٠			: 200										•
				0.5								0.00									1	
	5			- 49 *																		







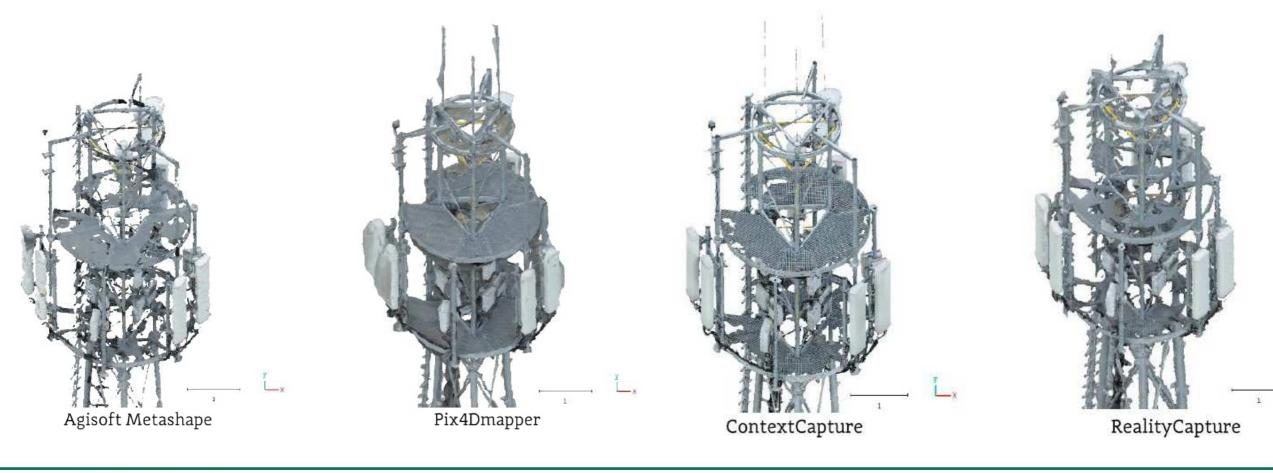






FIG Working Week 2024 Resilient Environment and Sustainable Your World, Our World: 19-24 May Resource Management Accra, Ghana Resou

Classification / Segmentation / Recognision / Modelling








FIG Working Week 2024 Resilient Environment and Sustainable 19-24 May Accra, Ghana Resou

Your World, Our World: **Resource Management**

Measurements

- Measurements can be done on mesh model as the first attempt
- Detailed measurement can be performed in georeferenced images









FIG Working Week 2024 Resilient Environment and Sustainable 19-24 May Accra, Ghana for All

Your World, Our World: and Sustainable **Resource Management**

Analysis

- Having the digital twin of the infrastructure allows for many analysis:
 - GIS analysis of selected phenomena propagation (i.e. signal map availability),
 - Management of the infrastructure adding new elements,
 - Preparing simulations including or excluding some sensors – updating the signal map availability,
 - Verifying the conditions of infrastructure and tagging the elements for direct inventory or change,





Fig 19-24 May Your World, Our World: Accra, Ghana Your World, Our World: Resilient Environment for All

Analysis

- Having the digital twin of the infrastructure allows for many analysis:
 - GIS analysis of selected phenomena propagation (i.e. signal map availability),
 - Management of the infrastructure adding new elements,
 - Preparing simulations including or excluding some sensors – updating the signal map availability,
 - Verifying the conditions of infrastructure and tagging the elements for direct inventory or change,

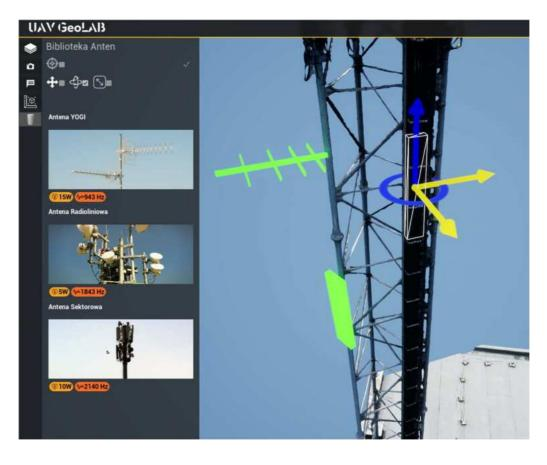


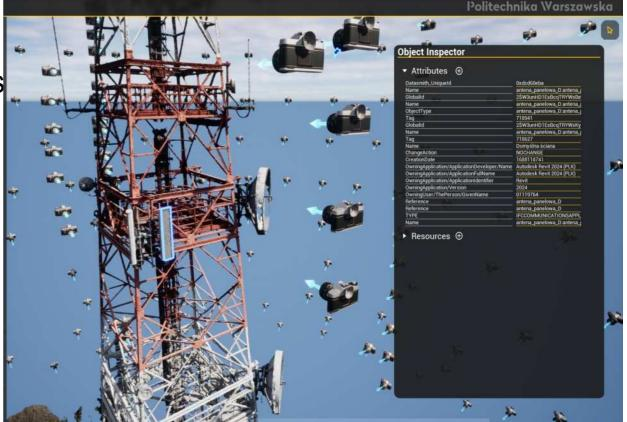


FIG Working Week 2024 Resilient Environment and Sustainable 19-24 May Accra, Ghana Resou

Your World, Our World: and Sustainable **Resource Management**

Conclusion

- Hybrid digital twin including solid and mesh model type seems to be the best option using the benefits of both structures
- The role of the model can not be limited to geometry, but can be developed also for navigational purposes
- In digital twin generation proper remote survey data collection and georeferencing is essential





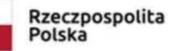
Acknowledgment





- ag skaruab
- Thanks for Łukasz Wilk, Jakub Modrzewski, Wojciech Ostrowski, Magdalena Pilarska, Paulina Zachar, Przemysław Banat, Adam Kostrzewa and Skysnap team for working together on digital twins and helping preparing the figures and movies
- Presentation parts about digital twins of telecommunication masts were done during works financed within the project "MAST -Digital twin of masts as an innovative inventory service using unmanned aerial vehicles and artificial intelligence", carried out by an interdisciplinary research team of SkySnap Sp. z o.o. company and Faculty of Geodesy and Cartography of Warsaw University of Technology, financed by the National Centre for Research and Development, grant no POIR.01.01.01-00-0980/20







Unia Europejska Europejski Fundusz Rozwoju Regionalnego







FIG Working Week 2024 Resilient Environment and Sustainable 19-24 May Accra, Ghana Resou

Your World, Our World: and Sustainable **Resource Management**

SUSTAINABLE G ALS International Federation of Surveyors supports the Sustainable Development Goals

Commission 10, 6, 5

Construction Economics and Management Engineering Surveys Positioning and Measurements

Serving Society for the Benefit of People and Planet









